

Site C Clean Energy Project Offset Effectiveness Monitoring of Side Channel Site 108R Construction Year 7 (2021)

Peace River Fish Community Monitoring Program (Mon-2, Task 2d) Peace River Physical Habitat Monitoring Program (Mon-3, Task 2c)

Ecofish Research Ltd. Suite 906 – 595 Howe Street Vancouver, BC, V6C 2T5

Site C Clean Energy Project

Offset Effectiveness Monitoring of Side Channel Site 108R – Year 2









Prepared for:

BC Hydro 333 Dunsmuir St, 6th Floor Vancouver, BC, V6B 5R3

September 15, 2022

Prepared by:

Ecofish Research Ltd.



Photographs and illustrations copyright © 2022

Published by Ecofish Research Ltd., 600 Comox Rd., Courtenay, B.C., V9N 3P6

For inquiries contact: Technical Lead <u>documentcontrol@ecofishresearch.com</u> 250-334-3042

Citation:

Whelan, C., J. Krick, T. Sherstone, L. Hull, H. Wright, A. Marriner, and F.J.A. Lewis. 2022. Site C Clean Energy Project. Offset Effectiveness Monitoring of Side Channel Site 108R – Year 2. Draft V1. Consultant's report prepared for BC Hydro by Ecofish Research Ltd., September 15, 2022.

Certification: Certified - stamped version on file.

EGBC Permit #1002952

Senior Reviewers:

Adam Lewis, M.Sc., R.P. Bio. No. 494 Fisheries Biologist/Principal

Sean Faulkner, M.Sc., R.P. Bio. No. 2242 Fisheries Biologist/Project Manager

Technical Leads:

Todd Sherstone, B.Sc., R.P. Bio. No. 2411 Biologist, Project Manager

Adam Marriner, M.Sc., P.Eng. No. 53004 Water Resource Engineer, Project Manager

Katie Healey, M.Sc., P. Geo. No. 48267 Senior Analyst, Instream Flow Scientist



Disclaimer:

This report was prepared by Ecofish Research Ltd. for the account of BC Hydro. The material in it reflects the best judgement of Ecofish Research Ltd. in light of the information available to it at the time of preparation. Any use which a third party makes of this report, or any reliance on or decisions to be made based on it, is the responsibility of such third parties. Ecofish Research Ltd. accepts no responsibility for damages, if any, suffered by any third party as a result of decisions made or actions, based on this report. This numbered report is a controlled document. Any reproductions of this report are uncontrolled and may not be the most recent revision.

Acknowledgements:

The Site C Clean Energy Project Offset Effectiveness Monitoring of Side Channel Site 108R – Year 2 report is funded by BC Hydro's Site C Clean Energy Project. Ecofish Research Ltd. would like to thank Golder Associates Ltd. for their contributions to the program.

We acknowledge this research is being conducted on the traditional territory of Treaty 8 First Nations of Dunne Zaa, Cree and Tse'khene cultural descent.



EXECUTIVE SUMMARY

This report describes the second year of Offset Effectiveness Monitoring (OEM) conducted in the late summer and fall of 2021 at Side Channel Site 108R of the Site C Clean Energy Project (the Project). Side Channel Site 108R consists of constructed and modified aquatic stream channels for fish habitat. This study includes effectiveness monitoring of physical habitat attributes and fish use of the offsetting habitats. Overall, the modified and constructed habitats represent new high-quality habitat, as indicated by habitat suitability results and fish use data. The offset channels are being used by fish, particularly by Mountain Whitefish. This study indicates that while most of Side Channel Site 108R has retained its design, some physical changes occurred after construction, including minor substrate aggradation and deposition within channels.

Background

The objectives of Side Channel Site 108R are to increase the quantity and quality of permanently wetted habitat to support primary and secondary productivity as food production for fish, and to provide rearing and feeding habitats for fish. Side Channel Site 108R was also designed to reduce fish stranding, and increase the complexity and variability of fish habitat, to support a variety of life stages of local fish populations.

The Offsetting Plans specified that following completion of construction, effectiveness monitoring at Side Channel Site 108R would be undertaken to verify the following:

- The offsets have been implemented as designed and approved;
- The offsets maintain their design and purpose over time; and
- The offsets are biologically effective (i.e., support ongoing productivity).

Monitoring at Side Channel Site 108R was broken into two data components which support the above offsetting objectives. The physical habitat study applies to the first two points above, while the fish community study supports the third. The findings for both physical habitat and fish community are summarized below.

Physical Habitat

The objective of OEM for physical habitat is to ensure that offsetting channels within Side Channel Site 108R maintain their structure and function over time. Each year the channels are evaluated for changes to channel bedform and to fish habitat suitability by measuring water depths, water velocities, substrate composition, and habitat characteristics (e.g., presence of large woody debris).

Surveys of the longitudinal bed profiles of the offset habitats show that bed profiles in the Main Channel Bar, Backwater Channel, and South Side Channel Spur Extension matched the design, while the East and West Side Channels showed some changes from the design drawings, as-built surveys, and Year 1 surveys. The changes observed in Year 2 likely resulted primarily from erosion and aggradation processes. Visual assessment of the offset channels at low flow (Peace River discharge



of 450 m³/s) confirmed that cobble aggradation was visible at the upstream end of the East Side Channel, which resulted in a roughly 150 m stretch of dewatered channel at this flow level. Fine sediment deposition was also observed at the downstream ends of the West Side Channel, South Side Channel, and Backwater Channel.

Despite the changes noted above for the East and West Side Channels, the offset channels continue to provide viable habitat for a variety of species in Year 2. At the flows measured (743 – 1,100 m³s), moderate habitat suitability (i.e., 30-60% habitat usability) was observed for juvenile Mountain Whitefish in the slower velocity habitats (i.e., the Backwater Channel, East Side Channel, and South Side Channel Spur Extension). Moderate to high suitability (i.e., >60% habitat usability) was observed for adult Mountain Whitefish in all offset habitats. Moderate suitability was observed for Rainbow Trout (juveniles and adults), with the highest suitability found in the East and West Side Channels. High suitability was found for Arctic Grayling (both juveniles and adults) in the East Side Channel, the South Side Channel Spur Extension, and the Backwater Channel, while low suitability (i.e., <30% habitat usability) was found in the Main Channel Bar and the West Side Channel.

The condition of engineered log jam structures, substrates, and vegetation was assessed visually at low flow conditions (Peace River discharge of 450 m³/s). Engineered logjams were in place and providing complex habitat. Aquatic vegetation was generally not visible within the channels, with the exception of the Backwater Channel, where macrophytes and algae were observed.

Fish Community

A second year of fish community monitoring of fish species using Side Channel Site 108R was undertaken. The monitoring of Side Channel Site 108R was based on a sample design that targeted several indicator species outlined in the BC Hydro Site C Fisheries and Aquatic Habitat Monitoring and Follow-up Program (FAHMFP; BC Hydro 2015a). Sample methods within Side Channel Site 108R included large-fish boat electroshocking for deeper sections and small-fish boat electroshocking or backpack electrofishing for shallower sections. Additionally, minnow/hoop traps, gillnets, and beach seines were deployed in low velocity sections. Among electrofishing methods, the indicator species catch was dominated by Mountain Whitefish, with a few Bull Trout, Burbot, Walleye and a single Rainbow Trout encountered. Both small fish and large fish boat electroshocking had a substantial catch of Mountain Whitefish, the primary species Side Channel Site 108R was designed for. Mountain Whitefish were most commonly captured in the Main Channel Bar, and the East and West Side Channels.

Non-electrofishing methods (minnow and hoop traps, gill nets, and beach seines) primarily captured non-indicator species. The most commonly captured non-indicator species/groups included Sucker spp., Slimy Sculpin (*Cottus cognatus*), and Longnose Dace (*Rhinichthys cataractae*).

This report represents Year 2 of offset environmental monitoring at Side Channel Site 108R. Further monitoring is planned to occur in 2022 (Year 3). Recommendations for the Year 3 study can be found in a separate recommendations memo (Whelan and Sherstone 2022).



TABLE OF CONTENTS

EXE(CUTIVE SUMMARY	III
LIST	OF FIGURES	VII
LIST	OF TABLES	IX
LIST	OF MAPS	IX
LIST	OF APPENDICES	X
1.	INTRODUCTION AND BACKROUND	
1.1.	Introduction	1
1.2.	Offsetting Background	
1.3.	Objectives	
2.	MANAGEMENT QUESTIONS	
2.1.	PHYSICAL HABITAT	7
2.2.	FISH COMMUNITY	
3.	METHODS	
3.1.	PHYSICAL HABITAT SAMPLING	Q
0.11	1.1. Site Selection	
	1.2. Field Data Collection	
	1.3. Data Processing	
	FISH SAMPLING	
	2.1. Small-Fish Boat Electroshocking	
3.	2.2. Large-Fish Boat Electroshocking	
3.	2.3. Backpack Electrofishing	
3.	2.4. Minnow Trapping	
3.	2.5. Gill Netting	
3.	2.6. Beach Seining	
3.	2.7. Data Collection and Fish Processing	
3.3.	FISH COMMUNITY DATA ANALYSIS	
3.	3.1. Catch and Effort Tables	
3.	3.2. Length-Weight Relationship and Condition Factor	
3.	3.3. Length Frequency Histograms	
3.	3.4. Diversity Profiles	
4.	RESULTS	19
4.1.	PHYSICAL HABITAT SAMPLING	19
4.	1.1. Channel Hydraulics	



4.1.2.	Longitudinal Bed Profiles	25
4.1.3.	Weighted Usable Habitat	34
4.1.4.	Substrate and Channel Morphology	<i>38</i>
4.2. F	ISH COMMUNITY IN 2021	41
4.2.1.	Small-fish Boat Electroshocking	41
4.2.2.	Large-Fish Boat Electroshocking	45
4.2.3.	Backpack Electrofishing	47
4.2.4.	Minnow and Hoop Trapping, Gillnetting and Beach Seining	50
4.2.5.	Catch by Year	50
4.3. IN	NDIVIDUAL FISH METRICS	52
4.3.1.	Length-Weight Relationship	52
4.3.2.	Condition Factor	53
4.3.3.	Length Frequency	53
4.3.4.	Diversity Profiles	55
5. D	ISCUSSION	56
5.1. P	HYSICAL HABITAT SAMPLING	56
5.1.1.		
5.1.2.		
5.1.3.	Substrate and Channel Morphology	57
5.2. F		
6. C	ONCLUSION	58
REFERE	NCES	60
PROJEC	T MAPS	63
4.3.1. Length-Weight Relationship	66	



LIST OF FIGURES

Figure 1.	Habitat suitability indices used to calculate weighted usable width (WUW) and weighted usable area (WUA) for a) Arctic Grayling, b) Mountain Whitefish, c) Rainbow Trout, and d) Walleye				
Figure 2.	Water depth (solid lines) and velocity profiles (dotted lines) from August (blue) and October (red) measurements of transects in the a) Backwater Channel, b) East Side Channel, c) Main Channel Bar, d) South Side Channel Spur Extension, and e) West Side Channel.				
Figure 3.	Cumulative distribution function for Peace River flows, based on daily discharge data from 2013 to 2021 as measured at the Peace River above Pine River WSC gauge (07FA004), with reference to August (blue) and October (red) 2021 surveys. The points for the October 2021 survey represent the highest and lowest discharges observed during the survey.				
Figure 4.	Average daily discharge for the Peace River from 2013 to 2021, as measured at the Peace River above Pine River WSC gauge (07FA004).				
Figure 5.	Plots of Backwater Channel longitudinal bed profiles and water surface elevations for 2020 (top) and 2021 (bottom) surveys. Also shown are the Backwater Channel bed profile in the as-built survey (May 2020) and NHC bed design, and location of transects28				
Figure 6.	Plots of South Side Channel Spur Extension longitudinal bed profiles and water surface elevations for 2020 (top) and 2021 (bottom) surveys. Also shown are the South Side Channel Spur Extension bed profile in the as-built survey (May 2020) and NHC bed design, and location of transects.				
Figure 7.	Plots of East Side Channel longitudinal bed profiles and water surface elevations for 2020 (top) and 2021 (bottom) surveys. Also shown are the East Side Channel bed profile in the as-built survey (May 2020) and NHC bed design, and location of transects				
Figure 8.	Plots of West Side Channel longitudinal bed profiles and water surface elevations for 2020 (top) and 2021 (bottom) surveys. Also shown are the West Side Channel bed profile in the as-built survey (May 2020) and NHC bed design, and location of transects				
Figure 9.	Plots of Main Channel Bar longitudinal bed profiles and water surface elevations for 2020 (top) and 2021 (bottom) surveys. Also shown are the Main Channel Bar bed profile in the as-built survey (May 2020) and NHC bed design, and location of transects				
Figure 10.	Plot of bed depth and velocity profile along Main Channel Bar on October 1, 2021, during moderate Peace River flows (~900 m³/s).				
Figure 11.	Dewatering present in the uppermost ~150 m of the East Side Channel on September 6, 2021 (discharge of approximately 450 m ³ /s)				



Figure 12.	Catch per unit effort (CPUE) for indicator and non-indicator species by offset location, for Year 1 and Year 2 of Side Channel Site 108R OEM, for a) small-fish boat electroshocking, b) large-fish boat electroshocking, and c) backpack electrofishing51
Figure 13.	Length-weight relationship for Mountain Whitefish captured within Side Channel Site 108R in 2021.
Figure 14.	Condition factor for Mountain Whitefish captured in 2020 and 202153
Figure 15.	Length frequency histogram for Mountain Whitefish captured via electrofishing within Side Channel Site 108R in 2021.
Figure 16.	Length frequency histograms for indicator species (excluding Mountain Whitefish) captured in Side Channel Site 108R in 2021 (Mountain Whitefish displayed separately)
Figure 17.	Length frequency histograms for non-indicator species captured in Side Channel Site 108R in 2021
Figure 18	Comparison of diversity metrics between Years 1 and 2 for all fish captured 56



LIST OF TABLES

Table 1.	Channel transect locations, habitat type, and channel length (determined from habitat type, used to calculate wetted area and weighted usable area)
Table 2.	Habitat variables and boat electroshocker settings recorded at each small-fish boat electroshocking site during each sample session in 2021
Table 3.	Summary of hydraulic parameters for transects at Peace River Side Channel Site 108R channels, generated from data collected over two periods in 2021: August 4 – 6 and October 1 – 2
Table 4.	Weighted usable area (WUA) in Side Channel Site 108R channels for a) Arctic Grayling, b) Mountain Whitefish, c) Rainbow Trout, and d) Walleye
Table 5.	Summary of substrate classification by channel within Site C 108R in 202140
Table 6.	Summary of site conditions and sampling effort during small-fish boat electroshocking surveys in Side Channel Site 108R offset habitat, August – October 2021. The Main Channel Bar was not sampled
Table 7.	Summary of fish captured by small-fish boat electroshocking in Year 2 (2021); the Main Channel Bar was not sampled
Table 8.	Summary of site conditions and sampling effort during large-fish boat electroshocking surveys in the Peace River in August and September 2021. All sampling used an SRH-18H electroshocking boat
Table 9.	Summary of fish captured through large-fish boat electroshocking in Year 2 (2021); only the East Side Channel, West Side Channel and the Main Channel Bar were sampled46
Table 10.	Summary of site conditions and sampling effort during backpack electrofishing surveys in the Peace River in August - October 2021
Table 11.	Summary of indicator species captured by backpack electrofishing in Year 2 (2021)49
	LIST OF MAPS
Map 1.	Overview map of Site C offsetting Side Channel Site 108R
Map 2.	Side Channel Site 108R Physical Habitat Sampling in 2020
Map 3.	Side Channel Site 108R Fish Sampling in 2020



LIST OF APPENDICES

Appendix A. Fish Sampling Photographs

Appendix B. Physical Habitat Transects Photographs

Appendix C. Physical Habitat Substrate and Channel Morphology Photographs

Appendix D. Fish Community Data

Appendix E. Transect Profiles



1. INTRODUCTION AND BACKROUND

1.1. Introduction

This report provides a summary of Year 2 of Offset Effectiveness Monitoring (OEM) at Side Channel Site 108R in 2021, the second year of monitoring after construction. The monitoring focused on two components within the offsetting channels: physical habitat monitoring, and fish community. This report represents the second of three monitoring years; final conclusions will be made in the Program Summary report in Year 3.

A large habitat offsetting area (named Side Channel Site 108R in reference to its location on river right at Km 108¹) was constructed downstream of the Site C dam site to increase aquatic habitat. Habitat improvements were made to several existing channels, and in some locations, new habitat was constructed. The objective of the offsetting was to provide additional high-quality habitat for several species identified as key members of the Peace River fish community (Site C Fish and Aquatic Habitat Monitoring and Follow up Program (FAHMFP); BC Hydro 2015a).

1.2. Offsetting Background

Fish and fish habitat are valued components of the Peace River that are considered important by BC Hydro, Indigenous Nations, the public, the scientific community, and government agencies. The Site C Clean Energy Project (the Project), including Project construction, reservoir filling, and operation, could affect fish and fish habitat via three key pathways: changes to fish habitat, fish health and survival, and fish movement ². Habitat offsetting is seen as a key measure to mitigate such affects, including the offsetting constructed at Side Channel Site 108R.

The offset effectiveness monitoring of side channel site 108R fulfills several regulatory requirements for the Project. One set of requirements relate to the Project's two Fisheries Act Authorizations (FAAs) under Section 35(2) of the Fisheries Act (DFO 2015: 15-HPAC-00170, DFO 2016; 15-HPAC-01160). These FAAs require that BC Hydro implement the following: 1) an Offsetting Plan for the FAA for Site Preparation, and 2) an Offsetting Plan for the FAA for Dam Construction, Reservoir Preparation and Filling. Another monitoring requirement is described under the Project's FAHMFP (BC Hydro 2015a). Monitoring of Side Channel Site 108R was specified under Task 2d of the Mon-2 Peace River Fish Community Monitoring Program and Task 2c of the Mon-3 Peace River Physical Habitat Monitoring Program of the FAHMFP (BC Hydro 2015a).

The Offsetting Plans included habitat improvements at Side Channel Site 108R. One component of Side Channel Site 108R, described as the Backwater Channel, supports the Site Preparation

² These paths are examined in Volume 2 of the Project's Environmental Impact Statement (EIS), available for download at: http://www.ceaa-acee.gc.ca/050/document-eng.cfm?document=85328.



¹ All kilometre references on the Peace River are measured as the distance downstream from Bennett Dam.

Offsetting Plan, and the remainder of Side Channel Site 108R falls under the Dam Construction, Reservoir Preparation and Filling Offsetting Plan (BC Hydro 2015b, 2015c).

The offsetting measures were designed to:

- Increase the quantity and quality of available, permanently wetted habitat to support primary and secondary productivity as food for fish, and to provide rearing, feeding, and overwintering habitat for fish;
- Reduce fish stranding, and
- Increase the complexity and variability of fish habitat to support a variety of life stages for local fish populations.

The designs of the offsets are described in the Project's Fisheries and Aquatic Habitat Management Plan³ (BC Hydro 2015a). The FAA application for Site Preparation (BC Hydro 2015b) provide the following summary with regards to the design of the Backwater Channel at Side Channel Site 108R:

Approximately half (1 km) the length of the middle channel will be deepened by excavation to create a backwater effect from the Peace River over a range of operational flows, ensuring that wetted habitat is maintained. The existing habitat in this section of the side channel is shallow, low gradient, and low velocity, with fine sediments and aquatic vegetation. Channel contouring will increase depth and is expected to increase overall habitat suitability.

Providing 3.66 ha of stable wetted side channel habitat will increase habitat suitability through enhanced cover and feeding areas. Habitat complexity will be increased by providing habitat features preferred by fish in a backwater habitat.

The second FAA application for Dam Construction, Reservoir Preparation, and Filling (BC Hydro 2015c) and provides the following summary with regards to the design of Site 108R:

Overall, approximately 40 ha of Site 108R will be enhanced for the purposes of increasing permanently wetted area, habitat quality, and reducing stranding risk. Approximately 15 ha will be excavated to ensure that wetted habitat is maintained over a range of operational flows. An additional 25 ha of Side Channel Site 108R will be filled to reduce the risk of stranding associated with the dewatering of shallow water channels.

The design includes opening two ephemeral side channels (referred to on the design drawings as West and East Side Channel. These channel alignments were designed to follow relic side channel alignments. In opening these channels, the channel inlets, outlets, and slopes were designed to maintain continuous wetted habitat for a range of water levels. Material from the

³ Available for download at: https://www.sitecproject.com/sites/default/files/Fisheries and Aquatic Habitat Management Plan.pdf.



side channel excavations can be side cast in the fill areas, which include depressed areas and inlets to other ephemeral side channels that pose a dewatering risk.

Grade control structures which include placing a layer of cobble material for a thickness of 0.5 m were included at the inlet and outlets of the side channels. Local bank protection works are included along the fill slopes where velocities are high.

Finally, the Main Channel Bar at the downstream end of the island will be lowered. Excavated material will be placed where vegetation is sparse to allow for the development of riparian vegetation. Habitat depressions will be excavated into the lowered bar to increase hydraulic complexity through the main channel over the bar. The depressions proposed are 10 to 20 m in width and 26 to 74 m in length, and vary in depth from 1.5 to 2.0 m deeper than the adjacent bed.

In summary, the enhanced Site 108R will provide approximately 3.0 km of stable, high quality, wetted side channel habitat as well as enhancements to mainstem bars that are expected to provide preferred habitats for most of the indicator fish species for rearing, overwintering, and feeding purposes.

The Side Channel Site 108R channels were designed to remain wetted through the normal range of Site C operational flows, which range from a minimum of 390 m³/s to a maximum of 2,060 m³/s. The detailed design predicted the Peace River will overtop the constructed channel banks into adjacent areas at a discharge greater than approximately 2,000 m³/s, and overtopping is predicted to occur approximately 8% of the time (NHC 2016).

Several Side Channel Site 108R design updates occurred following submission of the FAA Application for Dam Construction, Reservoir Preparation and Filling. In accordance with FAA condition 5.3, these changes, and final design drawings were provided to DFO 60 days prior to the start of offset construction.

Updates to the design were made based on additional site investigations and review, as well as refinement of modelling and drafting. These updates were expected to provide benefits to habitat function and result in benefits to fish. The updates were as follows:

- Flow complexity and meander in the West Side Channel was achieved by constructing a sinuous channel (new feature) rather than constructed islands (featured in the original design concepts). This design reduces potential navigation risks⁴ and also facilitates natural movement of woody debris.
- The portion of the works in the Peace River at the downstream end of the site was renamed the 'Main Channel Bar'.

⁴ Navigation Protection Act Approval (2017-500079) requires that: "Fish habitat complexes cannot fully obstruct the West, East and South Side Channel Spur Extensions and access for small boats must be maintained."



- Channel complexing was achieved using engineered log jams at point bars and embayments, rather than placement of woody debris. These larger engineered log jams are expected to be more effective channel complexing features.
- The orientation of inlets to the West and East Side Channels were reconfigured to a more sweeping alignment. This orientation mimics the entrances of natural side channels along the Peace River, improves hydraulics, reduces potential bank erosion, and facilitates woody debris transport.
- The 'fill' areas were refined to balance 'cut' and 'fill' so that no additional materials needed to be imported.
- Excavation and fill were limited in areas with fine-textured sediment that were expected to mobilize naturally as flow into the channel was increased.

Construction of offsetting habitat at Side Channel Site 108R began in 2018 and was completed in May 2020 (NHC 2020). A field fit design addition during construction included an approximately 0.5 km backwater channel between the West and East Side Channels, which is described in this report as the South Side Channel Spur Extension.

Condition 5.1.1 of the Site Preparation FAA and Conditions 6.3 and 6.4 of the Dam Construction FAA state that the Proponent shall provide an annual OEM report to DFO. The second of three years of OEM monitoring for offset area Side Channel Site 108R, supporting both the Site Preparation and Dam Construction FAAs, took place between August and October 2021. This report documents the results of monitoring for the Side Channel Site 108R Backwater Channel (Site Preparation FAA) and for the remainder of Side Channel Site 108R (Dam Construction FAA) in accordance with this condition.

1.3. Objectives

The objective of OEM at Side Channel Site 108R is to determine the biological effectiveness of the offsets (i.e., the ability of Side Channel Site 108R to support ongoing aquatic productivity). Assessment of the ability of Side Channel Site 108R to support ongoing aquatic productivity will be accomplished through two monitoring components:

- Physical habitat:
 - Monitoring will focus on the depth, velocity and substrate composition of the habitat offsetting channels.
 - o Analysis will provide an understanding of the amount and suitability of fish habitat on a yearly basis.
- Fish Community:
 - Monitoring will use multiple methods for fish capture and measurement.



O Analysis will provide an understanding of species composition, species abundance, and individual fish health within the habitat offsetting channels.

The FAHMFP specifies monitoring should occur at the scale of both a site (i.e., hundreds of meters) and reach (i.e., tens of kilometres) (BC Hydro 2015a). For this study, data were specifically collected to summarize the effectiveness of the offset channels at a site-scale. Reach-scale monitoring will be achieved via other tasks specified within the Site C FAHMFP. Furthermore, the offset channels are not expected to have an immediate reach-scale effect; therefore, summaries of the reach-scale effectiveness of the offset channels will be provided during future study years.



Site C 108R Overview Map



Legend

Hydrometric Station

Site C Dam



2. MANAGEMENT QUESTIONS

The following management questions are listed in the applications for the Site Preparation and Dam Construction FAAs (BC Hydro 2015b, 2015c):

- Are the offsets implemented as designed and approved?
- Do the offsets maintain their design and purpose over time?
- Are the offsets biologically effective (i.e., do they support ongoing productivity)?

An objective of the FAHMFP is to answer management questions that arise from the FAAs. Within the FAHMFP, Mon-2 and Mon-3 define several hypotheses that are key to addressing these questions. The first management question was addressed by NHC following construction of Side Channel Site 108R (NHC 2020). The second question is addressed by testing Hypothesis #3 of Mon-3 (BC Hydro 2015a):

 H_3 : Site C offset habitat areas in the Peace River maintain their design and purpose over time.

The third question pertaining to biological effectiveness is addressed by testing Hypothesis #6 of Mon-2 (BC Hydro 2015a):

 H_6 : Indicator fish species will use the Site C offset habitat areas in the Peace River between the Project and the Many Islands area in Alberta for rearing, feeding, and/or spawning.

Detailed objectives for the fish use and physical habitat components as they pertain to these management questions and associated study hypotheses are provided below.

2.1. Physical Habitat

The objective of the physical habitat portion of OEM is to monitor the constructed offset habitats to assess their structure and function over time. Several methods are used to accomplish this objective. Channel morphology surveys assess the condition of habitat restoration features. Surveys of channel transects and longitudinal profiles are compared to the as-built drawings (NHC 2020), to determine whether the physical characteristics of the offsetting channels are changing over time.

The functionality of the channels is also evaluated by assessing their habitat suitability. Variability in water depths, water velocities, and substrate sizes are measured over time. Using these data, Weighted Useable Area (WUA) and usability is calculated for adult and juvenile Arctic Grayling (*Thymallus arcticus*),, adult and juvenile Mountain Whitefish (*Prosopium villiamsoni*), adult and juvenile Rainbow Trout (*Oncorhynchus mykiss*), and adult Walleye (*Sander vitreus*). Usability⁵ for each channel will inform the OEM objective of the Peace River Fish Community Monitoring Program (Mon-2, Task 2d) and will be used to identify linkages between fish habitat and fish use (BC Hydro 2015a).

⁵ Usability: the proportion of the total wetted area classified as suitable habitat for a particular fish species using habitat suitability indices (HSI). Usability is reported as a percentage in this report.



2.2. Fish Community

The objective of fish sampling is to monitor fish abundance and species composition. The fish community sampling targets all available fish species and life stages within the offset channels to evaluate post-construction fish use of the area. Large-fish boat electroshocking was conducted within offset areas under the Peace River Large Fish Indexing Survey (Mon-2, Task 2a; Golder 2021) and during the FAHFMP Peace River Fish Composition and Abundance Survey (Mon-2, Task 2b), and is included in this report as both tasks measured fish use within Side Channel Site 108R.

The sampling specified under OEM monitoring for Side Channel Site 108R focused on indicator species^{6,7} that are expected to utilize the offset habitat within Side Channel Site 108R. Arctic Grayling, Mountain Whitefish, and Rainbow Trout are expected to utilize the offset habitat within Side Channel Site 108R for feeding and rearing, while Walleye are expected to use the site for feeding only (BC Hydro 2015a, 2015c).

3. METHODS

3.1. Physical Habitat Sampling

Physical habitat sampling was conducted on August 4 - 6 and October 1 - 2, 2021. The sampling periods were intended to target low and moderate-high flow conditions in the Peace River. During the low flow trip in August, the Peace River discharge was approximately 743 m³/s, while during the moderate/high flow trip in early October, discharge varied from 865 to 1,100 m³/s. The field crew surveyed water depth, riverbed elevation, and flow velocity along lateral transects and longitudinal profiles in the East and West Side Channels, the South Side Channel Spur Extension, the Backwater Channel, and along the recontoured Main Channel Bar on the river right of the Peace River (Map 2).

3.1.1. Site Selection

Transects were selected in 2020; the same sites were surveyed in 2021. The transects were selected to represent each habitat feature type, based on as-built drawings provided by NHC (NHC 2020). The transects were selected to provide an even distribution of habitat features including shallow and deep section, e.g., channel depressions. They did not overlap precisely with the existing hydraulic design modelling transects because the previous cross-sections did not run perpendicular to the final channel design.

A total of 26 transects were completed: eight in the West Side Channel, five in the East Side Channel, four in the South Side Channel Spur Extension, five in the Backwater Channel, and four through the recontoured Main Channel Bar in the mainstem of the Peace River (Map 2). The transects were

⁷ The Side Channel Site 108R offset channels were not predicted to yield measurable improvements to habitats preferred by Bull Trout, Burbot, Goldeye (BC Hydro 2015a).



⁶ The Site C FAHMFP summarizes the following indicator species for the Peace River: Arctic Grayling, Bull Trout, Burbot (*Lota lota*), Goldeye (*Hiodon alosoides*), Mountain Whitefish, Rainbow Trout and Walleye.

divided into high priority (15 transects, which were deemed critical for the analyses of this study) and low priority (11 transects, which were to provide additional information, field time permitting). Longitudinal profiles followed the approximate location of the thalweg in each channel.

3.1.2. Field Data Collection

Water depths, riverbed elevation, and flow velocities along lateral transects and longitudinal profiles were measured using an Acoustic Doppler Current Profiler (ADCP) and GPS unit carried by a remotely operated Teledyne Z-Boat 1800RP. The ADCP unit was a Teledyne RiverPro operating at 600 kHz, with a velocity profiling range of 0.2 m to 25 m and a depth sensing range of 0.2 m to 120 m. The GPS was a Hemisphere S631 GNSS antenna mounted directly to the Teledyne Z-Boat. This unit recorded horizontal and vertical position with real-time kinematic (RTK) GPS (accuracy 0.05 m to 1.00 m). When RTK GPS was not available, e.g., due to communication issues with the base station, the unit would default to differential GPS (DGPS), with an accuracy of 0.20 to 2.00 m. Additional data such as benchmark points, ADCP bottom tracks and precise water surface elevations were recorded to allow quality control of GPS data in post-processing. The resulting accuracy of the horizontal and vertical position data was sufficient for the analyses herein.

The remotely operated Z-Boat also carried equipment that enabled transmission of ADCP and GPS data through a wireless connection to a field laptop, which processed the data through Teledyne's WinRiverII real-time discharge data collection software. The crew also mounted the RTK GPS unit to a surveying rod and captured points-of-interest on the dry banks (e.g., water surface elevations, benchmarks). All points on dry land were also collected with a RTK GPS at a high degree of accuracy (less than 0.10 m variance vertically and horizontally) during both rounds of measurements.

The RTK GPS was also used to survey rebar pins, which were installed on each side of the transects in the side channels and on the river right/south bank of the Main Channel Bar. These pins helped to align the ADCP boat along the transects. Each high priority transect was surveyed for a minimum of two replicates during both rounds of data collection. All transects were surveyed from wetted edge on river left to wetted edge on river right, except for transects in the Main Channel Bar. Here, a survey past mid-channel was not required because constructed bed features only extended partway into the channel. At moderate to low velocities the Z-Boat was powerful enough to maintain position across the transect by remote control. Surveys of longitudinal bed elevation profiles were conducted by driving the Z-Boat with ADCP and GPS along the estimated location of the thalweg (as estimated by the Z-boat operator) in each channel and along the Main Channel Bar (Map 2).

Detailed surveys of riverbed elevation focused on the wetted section of each transect; the topography of the dry channel sections was not required for analysis of instream habitat conditions. The crew surveyed the wetted edge and pin location on both banks using the handheld RTK GPS. The general bank shape was derived from the wetted edge and pin surveys, and site photographs.

The crew was able to collect a full-length longitudinal bed profile in the East Side Channel in August; however, in October, despite slightly higher flows, the crew felt that shallow water in the upstream portion of the East Side Channel could present a risk to the Z-boat drive propellors. To mitigate this



risk, the ~170 m upstream portion of the East Side Channel was not surveyed. Following the East Side Channel survey, the ADCP unit stopped transmitting data via radio link. After a period of troubleshooting, it was determined that data collection in the outstanding channels could not proceed. Due to the specialized nature of the Z-boat mounted ADCP, a suitable replacement could not be procured in time to complete the surveys before freeze-up. Therefore, the crew was unable to collect longitudinal bed profiles in the West Side Channel and the South Side Channel Spur Extension in October.

Visual assessments were conducted of channel substrate composition and the integrity of large woody debris (LWD) habitat structures on September 5, 2021, under low flow conditions (between 412-490 m³/s). Video and photographic data were collected along the high priority transects. A crew member collected video by wading into the channel with a GoPro HERO 7 camera attached to a 2 m pole, with the camera typically positioned approximately 30 cm off the substrate. A meter tape was placed on the channel bed⁸ to provide a scale reference to support substrate size classification. In some cases, visibility was limited due to turbidity, preventing successful substrate assessments.

3.1.3. Data Processing

Transect data were processed to summarize hydraulic parameters and habitat quantity for each channel. The ADCP data were exported from WinRiverII and mapped to discrete stations that were equally spaced at 0.5 m intervals. The stations at the right and left wetted edges were assigned a water depth of 0 m and water velocity of 0 m/s. Water depth and velocity at each of the mid-channel wetted stations were estimated by calculating the average ADCP water depth and depth-averaged velocity over the 0.5 m increments. If the raw data were deemed erroneous, the depth or velocity value was interpolated linearly based on data from the two nearest stations with valid data. Stations between the wetted edges and the first valid ADCP point were also interpolated linearly (where water on the channel edge was too shallow for the ADCP).

The final depth and velocity transects were processed to calculate hydraulic parameter summaries for each transect (wetted width, average water depth, average water velocity, maximum depth). Hydraulic summaries were also generated for each channel; average depth and velocity were calculated across all the transects within a channel, and total wetted area was estimated by assuming that the wetted width calculated for each transect represents a specific length of the channel (Table 1). The transect lengths were determined using the longitudinal profiles, which were partitioned into two habitat types (shallow and deep). For the partitioning, the water depth along the longitudinal profile was compared to the average water depth of the channel. If the water depth of a section was less than the average depth of the longitudinal profile, the section was classified as shallow habitat. If the water depth of a section was greater than the average depth of the longitudinal profile, the section was classified as deep habitat. The proportion of the longitudinal profile assigned to deep or shallow habitat was then calculated by dividing the overall length of shallow/deep sections by the length of the longitudinal bed profile.



⁸ The survey transects included dry substrate up to the level of bankfull.

A model was used to calculate weighted usable width (WUW), a measure of habitat quantity, by applying habitat suitability indices (Figure 1) to the transect water depth and velocity data. WUW was calculated as:

$$WUW_{dv} = \Sigma_{i}^{n} (W_{i}*D_{i}*V_{i})$$

where W_i is the width of cell i on the transect, D_i is the suitability of depth at cell i, and V_i is the suitability of velocity at cell i. WUW was calculated for Bull Trout (EMA 1994), Mountain Whitefish (Bovee 1978), Rainbow Trout (Ptolemy 2001, using steelhead criteria as a proxy), Arctic Grayling (Hubert *et al.* 1985), and Walleye (Mainstream 2006). Weighted usable area (WUA) for the flow conditions represented by each survey (i.e., August and October 2021) was calculated by multiplying each transect by the associated channel length (Table 1). The amount of usable habitat (usability) was calculated for each area and species/life stage by dividing the WUA by the total wetted area for a channel.

To analyse the underwater substrate, GoPro videos were subdivided into a minimum of 20 still photographs equally spaced across the length of the transect. Substrate was delineated into percent composition of fines, gravel, and cobbles by viewing the still image at each interval. Observations of aquatic and terrestrial vegetation as well as LWD and other habitat features were noted.

⁹ Note: The area between two transect depth/velocity measurements is referred to as a cell. The depth and velocity within that cell is used for calculating habitat suitability and is the average of the depth and velocity measured on either side of the cell.



Table 1. Channel transect locations, habitat type, and channel length (determined from habitat type, used to calculate wetted area and weighted usable area).

Channel	Habitat Type	Transect	Channel Leng	Channel Length (m)		
		_	Aug-21	Oct-21		
Backwater Channel	A, shallow	GMB02	617	617		
	B, deep	GMB03	119	119		
	B, deep	GMB05	119	119		
	-	Total	856	856		
East Side Channel ¹	A, shallow	GME01	222	171		
	B, deep	GME02	285	285		
	A, shallow	GME03	222	171		
		Total	730	628		
Main Channel Bar ²	A, shallow	GMP02	227	227		
	A, shallow	GMP04	227	227		
	B, deep	-	169	169		
		Total	624	624		
South Side Channel Spur Extension	A, shallow	GMS02	225			
	B, deep	GMS03	198			
	B, deep	GMS04	198			
		Total	621			
West Side Channel ³	B, deep	GMW01	267			
	B, deep	GMW02	267			
	A, shallow	GMW05	203			
	A, shallow	GMW08	203			
		Total	940			

¹Longitudinal bed profile was cut short in October due to low water

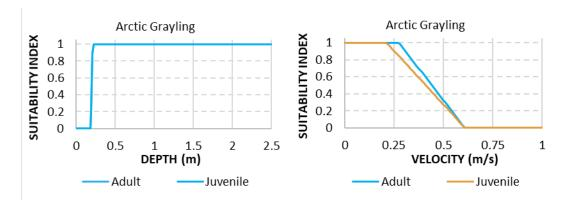


² Both transects surveyed at Main Channel Bar were classified as shallow

³ Logitudinal bed profile not completed on October survey due to equipment failure.

Figure 1. Habitat suitability indices used to calculate weighted usable width (WUW) and weighted usable area (WUA) for a) Arctic Grayling, b) Mountain Whitefish, c) Rainbow Trout, and d) Walleye.

a) Arctic Grayling



b) Mountain Whitefish

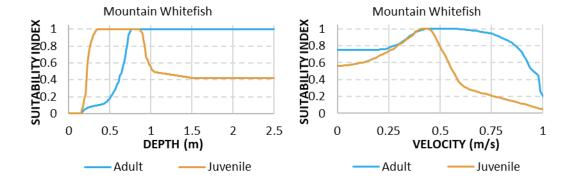
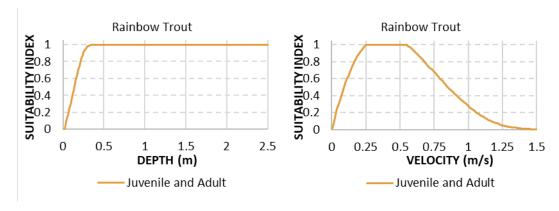
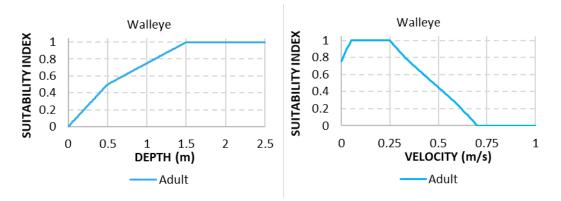


Figure 1. Continued.

c) Rainbow Trout



d) Walleye



3.2. Fish Sampling

Sampling was conducted using multiple methods to effectively sample different habitat types; methods were consistent with historical sampling (Mainstream 2010, 2011, 2013) and included small-fish boat electroshocking, large-fish boat electroshocking, backpack electrofishing, minnow trapping, hoop trapping, gill netting, and beach seining, as described below. Trips were timed to occur between August and October, with the aim of conducting sampling during common flows (i.e., between 500 and 1,500 m³/s).

3.2.1. Small-Fish Boat Electroshocking

Fourteen small-fish boat electroshocking sites were sampled within the South Side Channel Spur Extension, West Side Channel, East Side Channel, Backwater Channel, and South Side Channel (Map 3). To allow the crew to effectively manoeuvre the boat, sites were located in habitats where water depths were greater than 0.4 m and wetted widths were greater than 6 m. Site locations were selected in 2020 and replicated in 2021.



Small-fish boat electroshocking was used to sample fish in deeper areas of stream margins during periods of higher flows. Sampling was conducted using a 14' inflatable raft that was powered by hand rowing, or by an 18' aluminium hulled Gator jet boat in October. Both the raft and the Gator jet boat were equipped with a generator powered electroshocker (Generator Pulser 2.5). The electroshocking unit consisted of a cathode array curtain placed on the bow and two anode pole arrays extending approximately 1.5 m in front of the bow angled between 20° and 40° off either side of the boat. Electroshocker settings and protocols followed industry standards and were consistent with those used by Golder Associates Ltd. (Golder) and Ecofish while conducting the FAHMFP Site C Reservoir Tributaries Fish Population Indexing Survey from 2016 to 2019 (Mon-1b, Task 2c; Golder 2017; Table 2).

Sampling was conducted while travelling in a downstream direction. The boat operator used the oars or the jet engine to manoeuvre the boat to follow the shoreline while avoiding instream hazards such as large woody debris. One crew member was positioned at the bow of the boat to net stunned fish and transfer them to a water-filled holding tank. The netter attempted to capture all stunned fish and noted the approximate number and species of all missed fish. Captured fish were processed in accordance with methods described in Section 3.2.7. Once processed, the recovered fish were returned to the stream in approximately the same location where they were captured.

Table 2. Habitat variables and boat electroshocker settings recorded at each small-fish boat electroshocking site during each sample session in 2021.

Variable	Description				
Date	The date the site was sampled				
Time	The time the site was sampled				
Water Temp	Water temperature at the time of sampling (to the nearest 0.1°C)				
Conductivity	Water conductivity at the time of sampling (to the nearest 10 µS/cm)				
Secchi Bar Depth	The Secchi Bar depth recorded at the time of sampling (to the nearest 0.1 m)				
Cloud Cover	A categorical ranking of cloud cover (Clear = 0-10% cloud cover; Partly Cloudy = 10-				
	50% cloud cover; Mostly Cloudy = 50-90% cloud cover; Overcast = 90-100% cloud				
Boat Model	The model of boat used during sampling				
Range The range of voltage used during sampling (high or low)					
Percent	The estimated duty cycle (as a percentage) used during sampling				
Amperes	The average amperes used during sampling				
Mode	The mode (AC or DC) and frequency (in Hz) of current used during sampling				
Length Sampled	The length of shoreline sampled (to the nearest 1 m)				
Time Sampled	The duration of electroshocker operation (to the nearest 1 second)				
Mean Depth	The mean water depth sampled (to the nearest 0.1 m)				
Maximum Depth	The maximum water depth sampled (to the nearest 0.1 m)				



3.2.2. Large-Fish Boat Electroshocking

Large-fish boat electroshocking was carried out at three sites between August 17 and September 14. The three sites (OEM-USC, OEM-DSC and OEM-MS; Map 3) were sampled on four occasions using an 18' Smith-Root Heavy Duty Series electroshocking jet-boat equipped with a high-power Generator Powered Pulsator (GPP 5.0) electroshocker (Smith-Root Inc.; Golder 2021). Sampling was conducted in habitats greater than approximately 1 m deep and approximately 1-3 m off the bank. The electroshocking procedure consisted of manoeuvring the boat downstream along the shoreline of each sample site. Two crew members, positioned at the bow of each boat, netted stunned fish, while the third crew member operated the boat and electrofishing unit. All captured fish were immediately placed into 175 L onboard live wells equipped with freshwater circulation (Golder 2021). Effort (seconds of electroshocker operation) and length of shoreline sampled (m) were recorded for each sample (Golder 2021).

3.2.3. Backpack Electrofishing

Field crews sampled eight backpack electrofishing sites (three newly established) during Year 2 (Map 3). Sites were selected to ensure adequate spatial representation, with a minimum of one site established in each side channel, where appropriate habitat existed. Backpack electrofishing was primarily used during low flow periods (September and October) in wadable areas where the water was too shallow for boat electroshocking (<0.5 m depth).

Backpack electrofishing was completed using a Smith-Root Inc. (12-B or LR-24) backpack electrofisher using techniques consistent with those detailed in Mon-1b, Task 2c (Golder 2018). Sites were accessed either by boat or hiking on five dates between August 5 and October 26, 2021. A single pass approximately 100-m-long was conducted at each site. The electrofishing unit operator waded upstream along the side-channel margin, while a single netter attempted to capture all stunned fish.

Stunned fish were netted and transferred to a holding tank until they were processed following the methods described in Section 3.2.7. After recovery from processing, fish were returned to the stream in the approximate location of capture.

3.2.4. Minnow Trapping

Eighteen minnow trap sites were sampled within the West Side Channel, East Side Channel, and South Side Channel Spur Extension (Map 3). Minnow trap sites were accessed via boat or on foot during multiple sampling dates in August and October 2021. Minnow traps had standard dimensions of 40 cm in length, 20 cm in diameter, with ~2 cm openings and 3- or 6-mm mesh size. Minnow traps were deployed in moderately deep (0.5 to 1.5 m) areas in habitats with LWD that could not be effectively sampled using other techniques such as electrofishing.

If conditions were more suitable for hoop traps (i.e., deeper water requiring midstream anchor points), then hoop traps were used instead of minnow traps. Hoop traps were deployed at three sites in each of the West Side Channel and the East Side Channel (Map 3). Hoop traps were 1.5-m-long with a 0.35 m diameter opening and a mesh size of approximately 6 mm. Both minnow traps and hoop traps



were baited with dry cat food and deployed overnight, with a target soak time of ~24 hours. All fish captured during trapping were processed in accordance with the methods described in Section 3.2.7.

3.2.5. Gill Netting

Gill net surveys were conducted at three sites. The sites were located adjacent to the outlet of the East Channel, in the South Side Channel, and in the Backwater Channel (Map 3). Gill net sites were accessed via boat in September and October 2021. Submerged small mesh nylon gill nets were set in deep-water areas (1 to 3 m water depth). The gill net specifications and set methods were consistent with those used in past studies (e.g., Mainstream 2011). Net panel dimensions were 15.2 m by 2.4 m, with stretched mesh sizes of 1.9 cm, 3.8 cm, 6.4 cm, and 8.9 cm. The gill nets were set and checked at least every two hours while crews were on site conducting other surveys. Unless crews were working in the immediate area, gill nets were not deployed, and nets were never left to fish overnight. Captured fish were transferred to a holding tank and processed in accordance with the methods described in Section 3.2.7.

3.2.6. Beach Seining

Beach seining was conducted at five sites in September 2021 by Triton (LeRuez, pers. comm. 2021) and at one site by Golder in October 2021 (Map 3). Sites with low stream velocity and moderate depths that were not effectively sampled by backpack electrofishing were selected as beach seining sites (Mainstream 2011). The sites selected were within the East Side Channel and in the South and South Spur Extension channels. Three hauls were completed at each site on each sampling date, with each haul covering a target area of approximately 100 m². Captured fish were transferred to a holding tank and processed in accordance with the methods described in Section 3.2.7.

3.2.7. Data Collection and Fish Processing

Information collected and recorded at each site during each fish sample session included the date and time, weather, geodetic location, photographs, sample method settings and specifications, and sampling effort (i.e., electrofishing seconds, minnow trap soak time, length, width, and depth sampled). All captured fish were identified to species, measured for fork length, and weighed. A subset of select species (Bull Trout, Mountain Whitefish, Rainbow Trout, Walleye, suckers (*Catostomus* sp.), Northern Pike (*Esox lucius*) and Kokanee (*O. nerka*) were sampled for ageing structures (fin rays for Bull Trout and Walleye, scales for other species).

All fish captured in good health and greater than 200 mm fork length (FL) were scanned for HDX PIT tags, and if none were found, were implanted with a PIT tag using methods consistent with other Site C FAHMFP studies (e.g., Golder 2021). PIT tag data will be provided to other components of the Site C FAHMFP as necessary, most notably the Peace River Fish Composition and Abundance Survey (Mon-2, Task 2b).

Biological samples collected included tissue samples for genetic analyses, and hard structure samples (i.e., fin rays or otoliths) for ageing and potential microchemistry analysis. Tissue samples were collected from all Bull Trout and Rainbow Trout captured during OEM. When requested, tissue samples were collected from 20 individuals per species of small-bodied fish (e.g., Redside Shiner



(Richardsonius balteatus), Longnose Dace, Prickly Sculpin (Cottus asper), and Slimy Sculpin, which are infrequently captured during the Peace River Indexing Survey (Mon-1b, Task 2c; Golder 2018 - 2021). All samples were provided to Golder and will be used to further characterize Peace River fish populations for other components of the Site C FAHMFP. The analysis and interpretation of these samples are not discussed in this report.

3.3. Fish Community Data Analysis

Catch, effort, species, and fish condition were used to quantify fish use of Side Channel Site 108R. Data were collected by Ecofish, Golder, and Triton, and each respective company carried out quality assurance on the data after they were collected. Golder and Triton forwarded their respective datasets to Ecofish (Ford, pers. comm. 2021; LeRuez, pers. comm. 2021). Once all data were received, they were compiled and secured into a single database. Once this report is finalized, all data will be uploaded to BC Hydro.

To support assessment of the effectiveness the individual offset channels, as well as Side Channel Site 108R as a whole, the offset channels (Map 3) were assessed individually and cumulatively. The primary metric reported on is Catch Per Unit Effort (CPUE; measured as fish/km-hour), which provides a more standardized measure of fish abundance than absolute catch.

3.3.1. Catch and Effort Tables

Data were summarized for each sampling method (small-fish boat electroshocking, large-fish boat electroshocking, backpack electrofishing, gill netting, minnow/hoop trapping, and beach seining). Gillnetting, trapping, and beach seining results are available in Appendix D. Physical habitat variables that may affect catch are presented along with effort for each method; descriptions of the habitat variables measured at each site are provided in Table 2. Catch results for indicator species by channel are presented in Section 4.2. A breakdown of catch results for all species by site and size class are presented in Appendix D. Size classes are consistent with past reporting (e.g., Golder 2020).

3.3.2. Length-Weight Relationship and Condition Factor

Length-weight relationship (LWR) and relative condition factor (K_r) are two key parameters used in fisheries research and were calculated as indicators of general fish health. The LWR is the relationship between length and weight for a given species and can be used to estimate patterns of growth within populations. Fulton's condition factor (K) was calculated for all captured fish with measurements for length and weight using the following equation:

$$K = \left(\frac{W}{L^3}\right) 100,000$$

where W is the weight in grams, L is the fork length in millimeters, and 100,000 is a scaling constant (Blackwell et al. 2000).

3.3.3. Length Frequency Histograms

Histograms were generated for all species, though in some cases insufficient captures precluded the drawing of conclusions about population size structure.



3.3.4. Diversity Profiles

Diversity profiles plot the relationship between diversity (expressed as effective numbers of species) and q (a parameter that determines the sensitivity of the index to rare species) (Leinster and Cobbold 2012). When q is low, the diversity profile is weighted towards the number of species detected, even if only one individual from a particular species is detected. When q is high, the diversity profile is weighted towards abundance, and only abundant species are counted. Diversity profiles therefore provide an effective way to compare diversity between years of study, based on whether rarity or evenness in abundance is prioritized, rather than single estimates like species richness.

To generate diversity profiles, fish abundance data from all surveys and sites were combined. All recorded fish species were included except where identification was not to the species level. Suckers spp. and 'small-bodied fish' (shiners, sculpins, cyprinids, etc.) were each grouped together with a similarity of 1, while all other species were given a similarity of 0, as outlined in Ma *et al.* (2015). We used the diversity function in the package vegan (Oksanen *et al.* 2020) in the program R (R Core Team 2020) to calculate the effective numbers of species for values of *q*. A low value of *q* (i.e., 0) is a count of the number of fish species captured (with sucker spp. grouped and dace, shiners and sculpin grouped). A *q* value of 5 indicates a heavy weight on evenness of number of individuals; when *q* is high, species for which few individuals were captured are dropped from the Effective Number of Species. This method of calculation is consistent with the method used to assess diversity in offset monitoring at Upper Site 109L (Golder 2020).

4. RESULTS

4.1. Physical Habitat Sampling

4.1.1. Channel Hydraulics

Characteristics of channel hydraulics were calculated from the ADCP and GPS measurements. Width, depth, velocity, and flow at each transect, along with discharge in the Peace River¹⁰, are summarized in Table 3. For photos of transect measurements, and representative photos of channels, consult Appendix B. Plots of velocity and bed profiles are presented in Figure 2 (a-e) and in Appendix E. Since construction of Side Channel Site 108R, multiple high flow events near, or in excess, of the predicted channel forming flow (i.e., 2500 m³/s; NHC 2016) have occurred. A short-term high flow event occurred on July 4, 2020, when Peace River discharge exceeded 2,800 m³/s for multiple hours. Another period with discharge greater than 2,400 m³/s occurred from August 8 to August 19, 2020. Smaller peaks of 2,100 and 2,000 m³/s occurred on February 15, 2021, and July 3, 2021.

During the August 4 - 6, 2021 sampling, flows in the Peace River were approximately 743 m³/s, while they were higher at approximately 865 - 1,100 m³/s on October 1 - 2,2021. For reference, in August

¹⁰ As measured at the Peace River above Pine River Water Survey Canada hydrometric gauge (WSC gauge 07FA004).



and September 2020 surveys were conducted at Peace River flows around 2,150 m³/s and 940 m³/s, respectively. To put the 2021 flows into context, the cumulative distribution function (CDF) of Peace River flows was calculated using daily average discharge data (2013 – 2021) from the WSC gauge at the Peace River Above Pine River (07FA004; ECWO 2020). The CDF is plotted in Figure 3 along with the average Peace River flows during the August and October surveys. The CDF indicates the 25th percentile (907 cm³/s), median (1,202 cm³/s), 75th percentile (1,498 cm³/s), and 90th percentile flows (1,765 cm³/s). Flows during the August (743 cm³/s) and October (865 – 1100 cm³/s) surveys correspond to the 15th percentile and 22nd to 41st percentile, respectively. The average daily flows for the Peace River from 2013 to 2021 are shown in Figure 4.

Between the August and October surveys the Peace River flows increased. This caused an increase in discharge for the West Side channel, East Side channel, and Main Channel Bar. In the Backwater Channel and South Side Channel Spur Extension, only stage increased because each of these channels form due to backwatering and are primarily stillwater. In correspondence with the flow and stage increases, the wetted widths of the offset channels also increased between August and October. Depth and velocity of each transect generally increased between August and October as well, but to a smaller degree than the channel width. The sample plots of velocity and bed profiles (Figure 2) reflect the trends summarized in Table 3, i.e., increase in velocity, depth, and width with increasing Peace River flows between August and October.



Table 3. Summary of hydraulic parameters for transects at Peace River Side Channel Site 108R channels, generated from data collected over two periods in 2021: August 4 – 6 and October 1 – 2.

Channel	Date	Transect	Transect Discharge (m³/s)	Peace River Discharge	Wetted Width (m)	Average Depth (m)	_	Maximum Depth (m)
Backwater	4-Aug-21	GMB02	0.0	743.0	27.8	0.7	0.1	0.9
Channel	_	GMB03	0.0	743.0	27.6	1.2	0.0	1.5
		GMB05	0.0	743.0	29.0	1.2	0.0	1.6
	04-Aug-21	Average	0.0	743.0	28.1	1.0	0.0	1.4
	2-Oct-21	GMB02	0.0	950.0	30.1	0.9	0.0	1.3
		GMB03	0.0	943.0	28.9	1.4	0.0	1.9
		GMB05	0.0	934.0	30.9	1.3	0.0	1.9
	02-Oct-21	Average	0.0	942.3	30.0	1.2	0.0	1.7
East Side	6-Aug-21	GME01	1.9	743.0	12.1	0.2	0.7	0.4
Channel		GME02	1.9	743.0	13.9	0.9	0.2	1.3
		GME03	1.9	743.0	12.4	0.7	0.2	1.0
	06-Aug-21	Average	1.9	743.0	12.8	0.6	0.4	0.9
	1-Oct-21	GME01 ¹	-	-	-	-	=	=
		GME02	4.3	1100.0	15.8	1.1	0.3	1.6
		GME03	4.3	903.0	15.2	0.9	0.3	1.3
	01-Oct-21	Average	4.3	1001.5	15.5	1.0	0.3	1.5
Main Channel	6-Aug-21	GMP02	743.0	743.0	73.5	1.9	1.2	2.6
Bar ²	_	GMP04	743.0	743.0	74.6	1.8	0.9	2.6
	06-Aug-21	Average	743.0	743.0	74.1	1.8	1.1	2.6
	1-Oct-21	GMP02	865.0	865.0	79.2	2.1	1.4	3.0
		GMP04	900.0	900.0	81.6	2.0	1.0	3.1
	01-Oct-21	Average	882.5	882.5	80.4	2.1	1.2	3.1
South Side	5-Aug-21	GMS02	0.2	743.0	13.7	0.8	0.0	1.2
Channel Spur	_	GMS03	0.2	743.0	15.2	1.0	0.0	1.5
Extension		GMS04	0.2	743.0	14.1	1.0	0.0	1.3
	05-Aug-21	Average	0.2	743.0	14.3	0.9	0.0	1.4
	2-Oct-21	GMS02	0.6	883.0	13.0	1.0	0.1	1.4
		GMS03	0.6	893.0	16.7	1.2	0.0	1.8
		GMS04	0.6	916.0	16.5	1.1	0.0	1.6
	02-Oct-21	Average	0.6	897.3	15.4	1.1	0.1	1.6
West Side	6-Aug-21	GMW01	14.5	743.0	27.0	1.5	0.4	1.9
Channel		GMW02	14.5	743.0	18.5	1.3	0.6	1.9
		GMW05	14.5	743.0	24.8	1.0	0.6	1.4
		GMW08	14.5	743.0	30.2	0.4	1.2	0.6
	06-Aug-21	Average	14.5	743.0	25.1	1.0	0.7	1.4
	Oct-21	GMW01 ³	-		-	-	-	-
		$GMW02^3$	-	-	-	-	-	-
		$GMW05^3$	-	-	-	-	-	-
		$GMW08^3$			_			
	Oct-21 Av		-	-	_	-	-	-

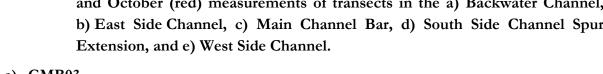
¹Transect too shallow to measure



 $^{^2\,\}mathrm{Main}$ Channel Bar values correspond to partial measurement in Peace River mainstem

³ No survey of West Side Channel in October 2021 due to time constraints

Figure 2. Water depth (solid lines) and velocity profiles (dotted lines) from August (blue) and October (red) measurements of transects in the a) Backwater Channel, b) East Side Channel, c) Main Channel Bar, d) South Side Channel Spur Extension, and e) West Side Channel.



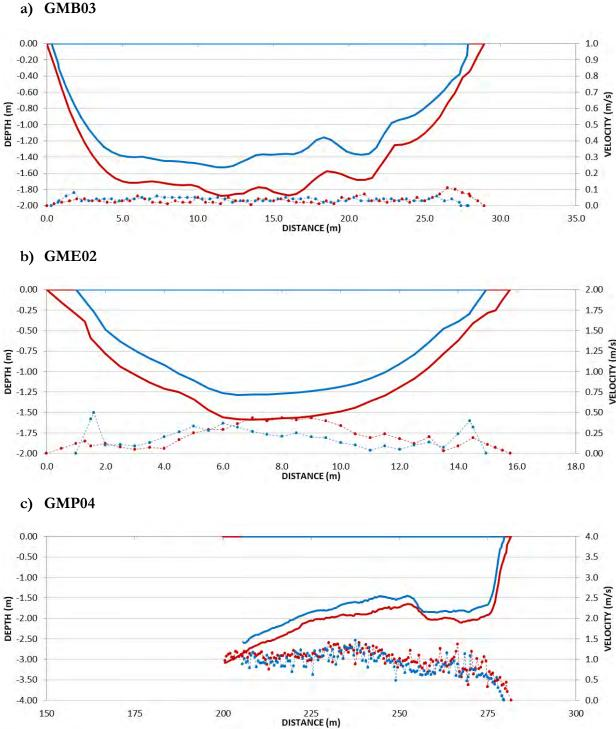
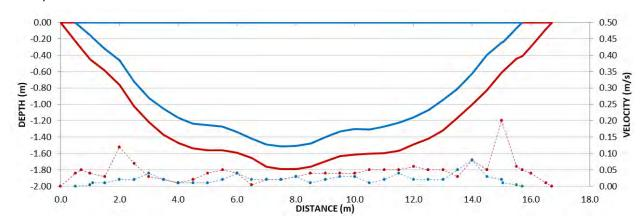




Figure 2. Continued.

d) GMS03



e) GMW01

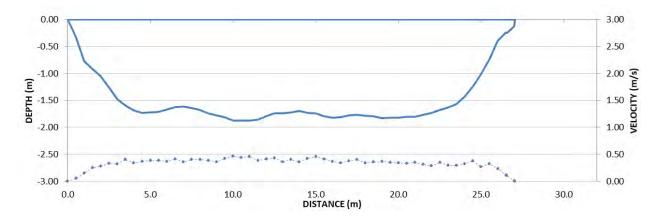




Figure 3. Cumulative distribution function for Peace River flows, based on daily discharge data from 2013 to 2021 as measured at the Peace River above Pine River WSC gauge (07FA004), with reference to August (blue) and October (red) 2021 surveys. The points for the October 2021 survey represent the highest and lowest discharges observed during the survey.

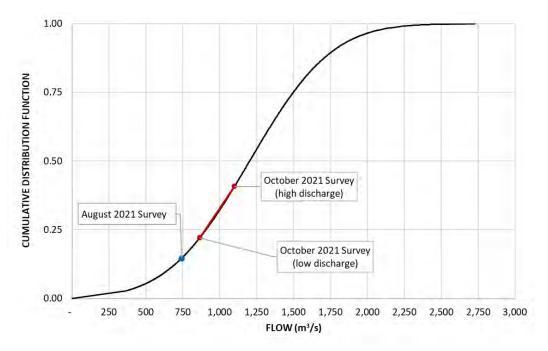
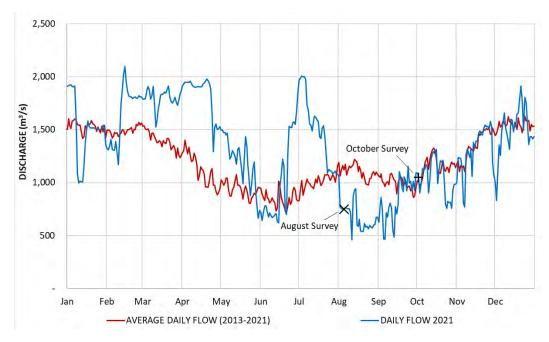


Figure 4. Average daily discharge for the Peace River from 2013 to 2021, as measured at the Peace River above Pine River WSC gauge (07FA004).





4.1.2. Longitudinal Bed Profiles

The longitudinal bed profiles for each channel are plotted in Figure 5 to Figure 9 (2020 and 2021), along with NHC (2019) design elevations, NHC as-built surveys (NHC 2020), the transect locations, and the water surface elevations. Note that profiles for the West Side Channel and the South Side Channel Spur Extension were not collected during the October 2021 trip due to equipment malfunctions (as detailed in Section 3.1.2). Bed profiles are not compared to the design (NHC 2016) as variances and deficiencies were noted in NHC's construction completion document (NHC 2020). The design elevations are included as a reference. In general, the profiles for the Backwater Channel and the South Side Channel Spur Extension match well with the as-built survey, while the East Side Channel, West Side Channel, and Main Channel exhibit larger discrepancies between the current bed profile and the profile documented in the NHC as-built surveys, as discussed below. While portions of the channels showed scouring, overall, a net aggradation of bed material was observed along the longitudinal profiles of all channels compared to the as-built surveys.

4.1.2.1. Backwater Channel

In the Backwater Channel (Figure 5), changes in the longitudinal profiles between 2020 and 2021 were insignificant. Any discrepancies between the bed elevations were likely a result of misalignment of longitudinal tracks during the survey. Overall, the longitudinal profile agreed with the as-built survey (NHC 2020). Field observations showed that a sand deposit was present at the downstream extent, causing an increase in bed elevation of up to 0.5 m compared to the NHC as-built survey.

4.1.2.1. South Side Channel Spur Extension

The shape of the bed profile in the South Side Channel Spur Extension from 2020 and 2021 (Figure 6) matched well with the as-built survey (NHC 2020), suggesting that the change in bedform was minimal between the surveys. Most differences between the records were likely due to misalignment of longitudinal tracks. Habitat functions are likely as intended.

4.1.2.2. East Side Channel

Substantial changes have occurred in the longitudinal bed profile of the East Channel (Figure 7) since the as-built survey (NHC 2020). The most notable discrepancies between the channel the as-built survey (NHC 2020) and the 2020 and 2021 profiles were found at the inlet, where, in 2020, the surveyed bed elevation was up to 1.0 m higher than during the as-built. By the time of the 2021 survey, the elevated bed appeared to persist for a longer portion of the channel. The elevated bed in the upstream section causes an increase in water surface slope. Further downstream, around transect GME2, the water surface slope flattens out again. These changes may have a negative effect on the intended habitat function, by decreasing connectivity with the mainstem of the Peace River, and by partial dewatering during low flow events.

Of note, the upstream 170 m section of the East Side Channel was not surveyed during the October 2021 survey, because the water level was too low for the equipment to function properly.



However, the field crew noted that this section of the channel was wetted during the time of the survey, thus still providing some habitat function.

The pattern of shallow and deep sections in the channel bed profile along the East Channel was also found to have shifted longitudinally relative to the as-built elevations (NHC 2020), but this pattern was also consistent between the 2020 and 2021 surveys. Sediment transport reduced the depth of deep sections, relative to the crest of shallow sections.

4.1.2.3. West Side Channel

The bed profile of the West Side Channel in August 2021 has changed since the May 2020 as-built survey (NHC 2020; Figure 8). These changes could influence the intended habitat functions based on shifts of habitat suitability parameters. The changes were caused by sediment redistribution processes. Also, differences between the August 2020 and August 2021 bed profiles suggest continued bedform changes between the two survey dates.

At the upstream end of the West Side Channel, all profiles (as-built, August 2020, and August 2021) agree well up to transect GMW2. Between GMW2 and GMW3, the elevations of deep sections in the 2021 survey agree well with the as-built profile. However, the aggraded material in shallow sections, caused increased elevations which are approximately 0.3 to 0.4 m higher than elevations of shallow sections in the as-built survey. Between transects GMW3 and GMW4, the elevation differences between shallow and deep sections increased, suggesting aggradation of shallow and scouring of deep sections. The residual depth of deep sections remained greater compared to the as-built, indicating that the intended hydraulic variability was still present. Between the as-built and 2021 surveys, the longitudinal position of bedform features shifted upstream by 4 to 10 m. At transect GMW4, a shallow section has formed which marked the highest point in the bed profile both in August 2020 and August 2021. This shallow section was less pronounced during the May 2020 as-built survey and increased in length from approximately 100 m in August 2020 to approximately 150 m in August 2021.

4.1.2.4. Main Channel Bar

In the Main Channel Bar, changes have occurred in upstream depressions 1 to 5 (Figure 9) since the as-built survey (NHC 2020). These changes are largely due to sediment accumulation in the upstream depressions, causing increases in bed elevation of approximately 1.0 to 2.0 m (for reference the design depth for the depression was 1.5 m to 2.0 m). Misalignment of longitudinal tracks also caused discrepancies between the bed profiles, although to a smaller degree. For instance, the October 2021 profile tended to be elevated by 0.2 to 0.5 m above the August 2021 profile; this is because the October 2021 track was closer to the bank, where the water depth is naturally shallower. However, when the 2021 profile tracks are laid over a surface model of the channel design with depressions, the tracks clearly cross all depressions. Therefore, the change in longitudinal profiles for depressions 1 to 5 can be attributed to bedform alterations.

Few changes were observed for depressions 6 to 11. Here, the longitudinal profiles of 2021 agree well with the 2020 profiles, and with the as-built survey (NHC 2020). The hydraulic complexity and



associated habitat function that was intended by the depressions appears to be achieved for depressions 6 to 11, based on the velocity distribution shown in Figure 10. For depressions 1 to 5, however, the hydraulic complexity is reduced, which may affect the habitat function if the values of habitat suitability parameters are altered. A more thorough assessment of functionality of these depressions will be completed during Year 3.



Figure 5. Plots of Backwater Channel longitudinal bed profiles and water surface elevations for 2020 (top) and 2021 (bottom) surveys. Also shown are the Backwater Channel bed profile in the as-built survey (May 2020) and NHC bed design, and location of transects.

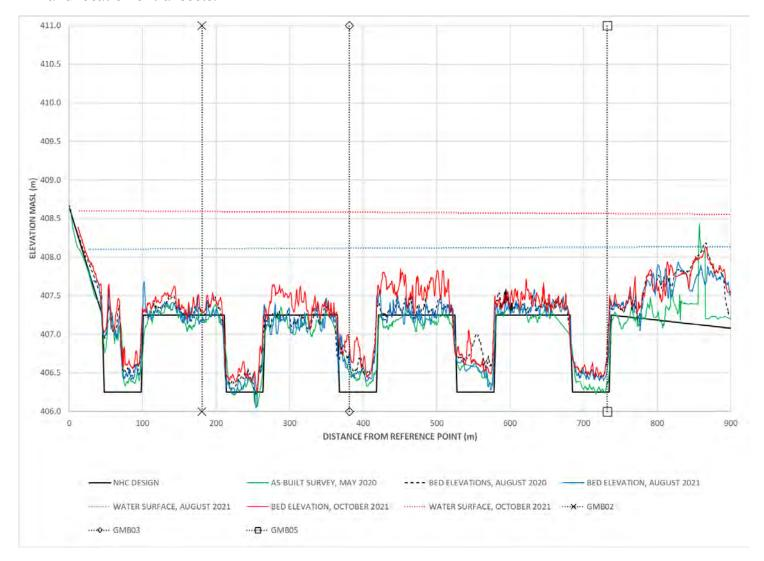




Figure 6. Plots of South Side Channel Spur Extension longitudinal bed profiles and water surface elevations for 2020 (top) and 2021 (bottom) surveys. Also shown are the South Side Channel Spur Extension bed profile in the as-built survey (May 2020) and NHC bed design, and location of transects.

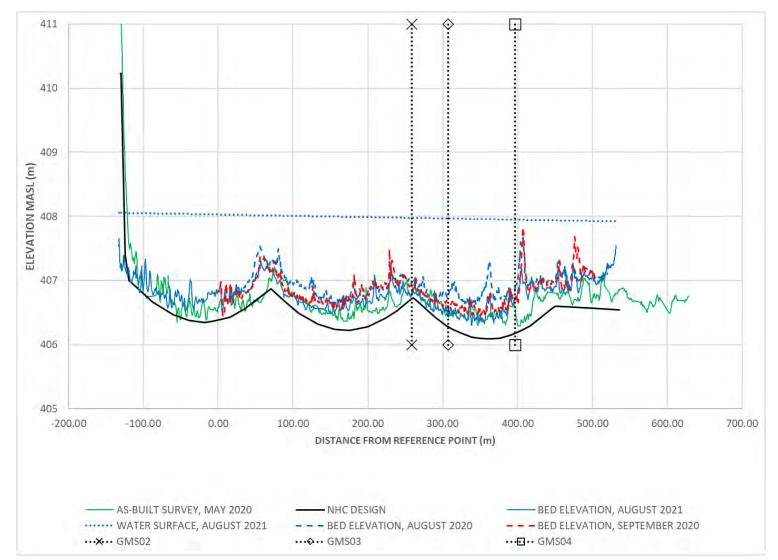




Figure 7. Plots of East Side Channel longitudinal bed profiles and water surface elevations for 2020 (top) and 2021 (bottom) surveys. Also shown are the East Side Channel bed profile in the as-built survey (May 2020) and NHC bed design, and location of transects.

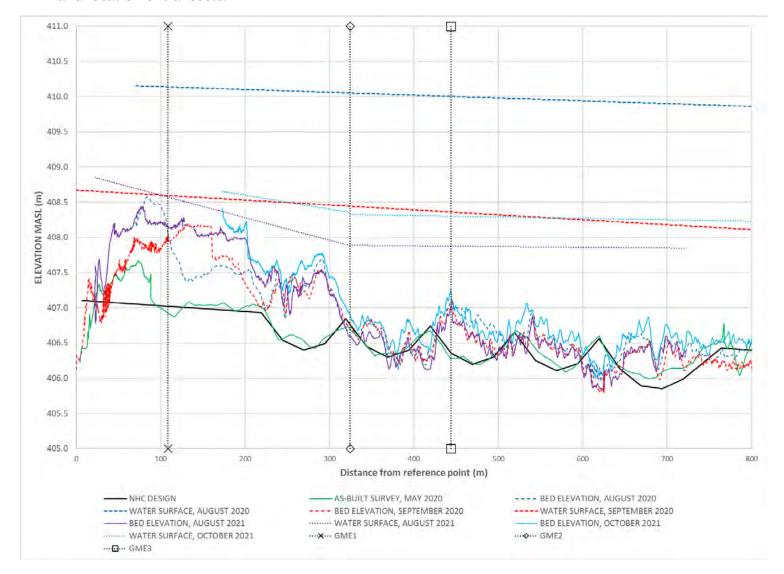




Figure 8. Plots of West Side Channel longitudinal bed profiles and water surface elevations for 2020 (top) and 2021 (bottom) surveys. Also shown are the West Side Channel bed profile in the as-built survey (May 2020) and NHC bed design, and location of transects.

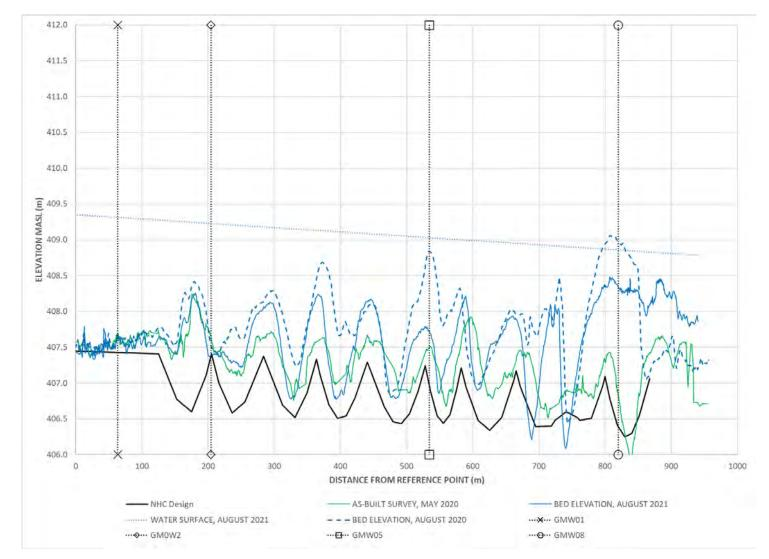




Figure 9. Plots of Main Channel Bar longitudinal bed profiles and water surface elevations for 2020 (top) and 2021 (bottom) surveys. Also shown are the Main Channel Bar bed profile in the as-built survey (May 2020) and NHC bed design, and location of transects.

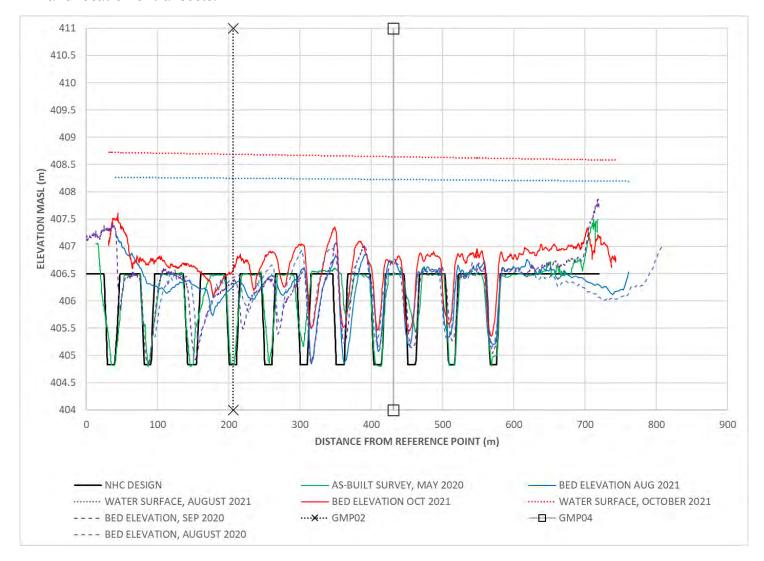
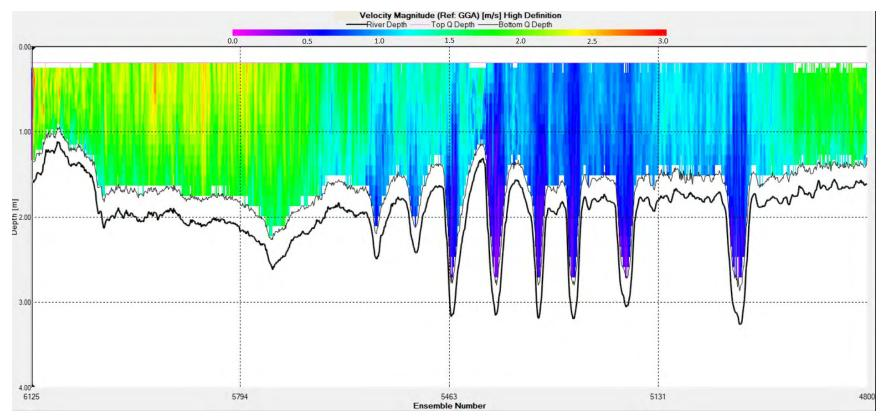




Figure 10. Plot of bed depth and velocity profile along Main Channel Bar on October 1, 2021, during moderate Peace River flows (~900 m³/s).





4.1.3. Weighted Usable Habitat

Side Channel Site 108R offset habitat is expected to be used by Arctic Grayling, Mountain Whitefish, and Rainbow Trout for feeding and rearing and Walleye for feeding (BC Hydro 2015c). Weighted usable widths (WUW) are summarized by transect in Table 4. Weighted usable area (WUA) is summarized for each channel (and the overall Side Channel Site 108R area) by species for each survey (i.e., August 4-6 and October 1-2, 2021, when Peace River flows were ~743 m³/s and ~883 – 1,100 m³/s, respectively). The results below describe habitat suitability at the flows present during data collection, but due to variation in depth and velocity at other flows, cannot be considered representative of habitat suitability at all flows that may occur throughout the year.

In September 2021 data collection was limited to the Main Channel Bar, East Side Channel, and Backwater Channel. Data collection was not possible for the West Side Channel or South Side Channel Spur Extension due to equipment failure. The results for WUA and usability by species and channel are described in the following sections.

4.1.3.1. Arctic Grayling

WUA and usability were similar for adult and juvenile Arctic Grayling. During the August surveys, adult Arctic Grayling WUA was 41,487 m² and usability was 42% of the 99,222 m² wetted area (Table 4). Usability was highest in the slow water of the Backwater Channel, South Side Channel Spur Extension (89% of each) and in the East Side Channel (68%), while it was lower in the Main Channel Bar and West Side Channel (5% and 19%, respectively) that have faster water velocities. With higher flows in the October survey, WUA and usability for adult Arctic Grayling was lower at 25,903 m² and 37% of the 69,280 m² wetted area, respectively. As in August, usability was highest in the Backwater Channel (79%) and East Side Channel (63%) and lower in the Main Channel Bar (3%). WUA and usability for juvenile Arctic Grayling were similar to the adult values. Site-wide usability for all of Side Channel Site 108R was 41% in the August survey and 37% in the October Survey. In individual channels in both surveys, adult and juvenile usability varied by less than 5%.

4.1.3.2. Mountain Whitefish

WUA and usability for adult Mountain Whitefish during the August surveys were 49,276 m² and 50% of the 99,222 m² wetted area, respectively, with the highest usability observed in the West Side Channel, Backwater Channel, and South Side Channel Spur Extension (54 - 59%). During the October surveys, WUA and usability for adult Mountain Whitefish were 28,504 m² and 41% respectively of the 69,280 m² wetted area. During this survey, usability was similar in the East Side Channel (67%) and Backwater Channel (65%), but lower in the Main Channel Bar (20%).

WUA and usability for juvenile Mountain Whitefish during the August survey were 26,897 m² and 27% of the 99,222 m² wetted area, respectively. The lowest usability was in the Main Channel Bar (7%; Table 4), while usability in the other channels ranged from 27 – 47%. During the September survey, WUA and usability for juvenile Mountain Whitefish was 13,740 m² and 20% of the 69,280 m² wetted area, respectively. Results were similar for the October survey, when usability was 5% in the Main Channel Bar, 42% in the East Side Channel, and 35% in the Backwater Channel.



4.1.3.3. Rainbow Trout

WUA and usability for Rainbow Trout (juveniles and adults) during the August survey were 42,852 m² and 43% of the 99,222 m² wetted area, respectively. Usability was similar in the East and West Side Channels (65% and 67%, respectively) and comparatively low in the Main Channel Bar and South Side Channel Spur Extension and Backwater Channel (36%, 19%, and 30%, respectively). During the October survey, WUA and usability for Rainbow Trout were 20,079 m² and 29% of the 69,280 m² total wetted area, respectively. As in August, usability was highest in the East Side Channel (80%) and lower in the Main Channel Bar and Backwater Channel (22% and 25%, respectively). Total WUA in the East Side Channel was greater during the September survey, however percentage of WUA was higher during the October survey.

4.1.3.4. Walleye

WUA and usability for Walleye rearing during the August surveys were 33,856 m² and 34% of the 99,222 m² total wetted area, respectively. Percent usable habitat was highest in the slow water of the South Side Channel Spur Extension and the Backwater Channel (62% in both locations), moderate in the East and West side channels (46% and 31% respectively), but notably lower in the Main Channel Bar (6%). During the October survey, WUA and usability for Walleye was 23,295 m² and 34% of the 69,280 m² wetted area, respectively. In October, higher flows increased usability in the East Side Channel and the Backwater Channel (61% and 70%) but slightly decreased usability in the Main Channel Bar (3%).



Table 4. Weighted usable area (WUA) in Side Channel Site 108R channels for a) Arctic Grayling, b) Mountain Whitefish, c) Rainbow Trout, and d) Walleye.

a) Arctic Grayling

Criteria	Month	Channel	Peace River Discharge (m³/s)	WUA (m²)	Wetted Area (m²)	Usability (%)
Artic Grayling	Aug/2021	Main Channel Bar	743	1,590	33,683	5%
Adult		East Side Channel	743	6,400	9,430	68%
		West Side Channel	743	4,320	23,327	19%
		South Side Channel Spur Extension	743	7,890	8,881	89%
		Backwater Channel	743	21,287	23,900	89%
	Aug-2021 Total		743	41,487	99,222	42%
	Oct/2021	Main Channel Bar	883	1,208	36,584	3%
		East Side Channel ¹	1,002	4,466	7,093	63%
		West Side Channel ²	-	-	-	-
		South Side Channel Spur Extension ²	-	-	-	-
		Backwater Channel	942	20,289	25,687	79%
	Oct-2021 Total		942	25,963	69,364	37%
Arctic Grayling	Aug/2021	Main Channel Bar	743	1,491	33,683	4%
Juvenile		East Side Channel	743	6,097	9,430	65%
		West Side Channel	743	4,031	23,327	17%
		South Side Channel Spur Extension	743	7,890	8,881	89%
		Backwater Channel	743	21,287	23,900	89%
	Aug-2021 Total		743	40,796	99,222	41%
	Oct/2021	Main Channel Bar	883	1,077	36,584	3%
		East Side Channel ¹	1,002	4,202	7,093	59%
		West Side Channel ²	-	-	-	-
		South Side Channel Spur Extension ²	-	-	-	-
		Backwater Channel	942	20,289	25,687	79%
	Oct-2021 Total		942	25,568	69,364	37%

¹ Upstream end of longitudunal profile of channel was not surveyed in October 2021 due to shallow water



 $^{^2\,\}mathrm{Longitudunal}$ profile of channel was not surveyed in October 2021

Table 4. Continued.

b) Mountain Whitefish

Criteria	Month	Channel	Peace River Discharge (m³/s)	WUA (m²)	Wetted Area (m²)	Usability (%)
Mountain	Aug/2021	Main Channel Bar	743	13,613	33,683	40%
Whitefish Adult		East Side Channel	743	4,060	9,430	43%
		West Side Channel	743	13,408	23,327	57%
		South Side Channel Spur Extension	743	5,218	8,881	59%
		Backwater Channel	743	12,977	23,900	54%
	Aug-2021 Total		743	49,276	99,222	50%
	Oct/2021	Main Channel Bar	883	7,170	36,584	20%
		East Side Channel ¹	1,002	4,780	7,093	67%
		West Side Channel ²	-	-	-	-
		South Side Channel Spur Extension ²	-	-	-	-
		Backwater Channel	942	16,613	25,687	65%
	Oct-2021 Total		942	28,563	69,364	41%
Mountain	Aug/2021	Main Channel Bar	743	2,274	33,683	7%
Whitefish Juvenile		East Side Channel	743	3,735	9,430	40%
		West Side Channel	743	6,339	23,327	27%
		South Side Channel Spur Extension	743	3,226	8,881	36%
		Backwater Channel	743	11,324	23,900	47%
	Aug-2021 Total		743	26,897	99,222	27%
	Oct/2021	Main Channel Bar	883	1,764	36,584	5%
		East Side Channel ¹	1,002	3,012	7,093	42%
		West Side Channel ²	-	-	-	-
		South Side Channel Spur Extension ²	-	-	-	-
		Backwater Channel	942	9,006	25,687	35%
	Oct-2021 Total		942	13,782	69,364	20%

¹Upstream end of longitudunal profile of channel was not surveyed in October 2021 due to shallow water



²Longitudunal profile of channel was not surveyed in October 2021

Table 4. Continued.

c) Rainbow Trout

Criteria	Month	Channel	Peace River Discharge (m³/s)	WUA (m²)	Wetted Area (m²)	Usability (%)
Rainbow Trout	Aug/2021	Main Channel Bar	743	12,122	33,683	36%
Juvenile/Adult		East Side Channel	743	6,173	9,430	65%
		West Side Channel	743	15,737	23,327	67%
		South Side Channel Spur Extension	743	1,692	8,881	19%
		Backwater Channel	743	7,128	23,900	30%
	Aug-2021 Total		743	42,852	99,222	43%
	Oct/2021	Main Channel Bar	883	8,121	36,584	22%
		East Side Channel ¹	1,002	5,670	7,093	80%
		West Side Channel ²	-	-	-	-
		South Side Channel Spur Extension ²	-	-	-	-
		Backwater Channel	942	6,366	25,687	25%
	Oct-2021 Total		942	20,157	69,364	29%

¹Upstream end of longitudunal profile of channel was not surveyed in October 2021 due to shallow water

d) Walleye

Criteria	Month	Channel	Peace River Discharge (m³/s)	WUA (m²)	Wetted Area (m²)	Usability (%)
Walleye Adult	Aug/2021	Main Channel Bar	743	1,877	33,683	6%
Rearing		East Side Channel	743	4,317	9,430	46%
		West Side Channel	743	7,328	23,327	31%
		South Side Channel Spur Extension	743	5,487	8,881	62%
		Backwater Channel	743	14,847	23,900	62%
	Aug-2021 Total		743	33,856	99,222	34%
	Oct/2021	Main Channel Bar	883	1,168	36,584	3%
		East Side Channel ¹	1,002	4,306	7,093	61%
		West Side Channel ²	-	-	-	-
		South Side Channel Spur Extension ²	-	-	-	-
		Backwater Channel	942	17,865	25,687	70%
	Oct-2021 Total		942	23,339	69,364	34%

¹Upstream end of longitudunal profile of channel was not surveyed in October 2021 due to shallow water

4.1.4. Substrate and Channel Morphology

The condition of LWD structures, substrates, channel profiles, and vegetation were assessed visually on September 5, 2021 when Peace River flows were low (approximately 450 m³/s). (photos are available in Appendix C). Visual assessments of the functionality of the offset channels were also completed at higher flow ranges during the physical habitat transect surveys and fish sampling. Few instances of aquatic vegetation were noted upon analysis of the photo/video recordings, except in the backwater channel where instances of macrophyte growth were observed.



²Longitudunal profile of channel was not surveyed in October 2021

²Longitudunal profile of channel was not surveyed in October 2021

4.1.4.1. Backwater Channel

The low-velocity Backwater Channel had a high percentage of fines with mostly gravel and cobble substrates exposed along the banks. The substrate in deep portions of the thalweg was not visually assessed, although a high percentage of fines was observed in the mid-depth areas that become visible at low flows. In particular, the transect midway along the length of the Backwater Channel had a high degree of fines, suggesting that sediment is settling at this point. There was minor evidence of bank erosion and sloughing, although the bank profile generally matched the design (NHC 2016). Notable macrophyte growth was present throughout the channel (see photos in Appendix C).

4.1.4.2. South Side Channel Spur Extension

Stream substrate within the South Side Channel Spur Extension was dominated by silt and fine sediment, with some gravel and little cobble present (Table 5). At low flows, submerged boulder clusters were visible, but these were covered with a thick layer of fine sediment, which may have reduced interstitial spaces among boulders. Aquatic macrophytes were not common during the survey, although colonization by aquatic macrophytes is expected to occur over time.

4.1.4.3. East Side Channel

Stream substrate within the East Side Channel was predominantly gravel and cobble, with some fine sediment present. Buried root wads were structurally intact and provided good instream cover and refuge from high flows. The structures were partially dewatered under low flows (450 m³/s) but still offered some cover for fish. The vertical debris catcher pilings were intact and had begun to accumulate additional woody debris. The pilings and buried root wads that provide protection on both banks at the inlet to the channel were also intact. Sloughing and erosion were observed along the banks of the East Side Channel. During the survey on September 6, 2021, the field crew observed that approximately 100 m of the upstream end of the East Side Channel was dewatered, and flow in the downstream portion appeared to be driven by sub-surface inputs (Figure 11). Water in the channel was notably less turbid than in other channels. Several isolated pools were observed in the dewatered section, which could present a stranding risk to fish. This channel had connected flow through it during the August (743 m³/s) and October (~903 m³/s) physical habitat surveys. Aquatic macrophytes were not observed within the East Side Channel.

4.1.4.4. West Side Channel

Physical habitat characteristics of the West Side Channel were similar to those of the East Side Channel, although stream substrate was slightly larger and more dominated by cobble (Table 5). Debris catcher pilings were intact and were accumulating additional woody debris. There was some evidence of bank erosion and sloughing of gravels and cobbles throughout the channel, though erosion and sloughing were not more significant than in Year 1. As in Year 1, erosion was visible on the right bank within the lower portion of the channel, upstream of the confluence with the South Side Channel. At low flows (i.e., 450 m³/s), an isolated pool formed that may pose a risk of fish stranding. There was evidence of continuing deposition of gravel and cobble in the South Side Channel downstream of the West Side Channel confluence, as indicated by the presence



of an alluvial fan forming in the South Side Channel. Aquatic macrophytes were not observed within the West Side Channel.

4.1.4.5. Main Channel Bar

Substrate at the Main Channel Bar generally consisted of cobble with some gravel and few fines. Observations at this location were made of the dewatered substrate visible during low flows in the Peace River, and of the underwater substrate within approximately 5 m of shore. Aquatic macrophytes were not observed in the Main Channel Bar.

4.1.4.6. South Side Channel

No physical habitat transects are located within the South Side Channel as the area was not enhanced.

Table 5. Summary of substrate classification by channel within Site C 108R in 2021.

Area	Transect	Substrate Class (%) 1									
		Silt/fines	Gravel	Cobble		Bedrock					
Backwater Channel	GMB01	17.0	60.5	22.5	0.0	0.0					
	GMB02	33.3	53.3	13.3	0.0	0.0					
	GMB03	79.2	15.0	5.8	0.0	0.0					
	GMB04	30.0	47.5	22.5	0.0	0.0					
	GMB05	17.5	52.0	30.5	0.0	0.0					
Total		33.8	45.1	21.1	0.0	0.0					
East Side Channel	GME01	1.8	46.1	52.1	0.0	0.0					
	GME02	16.2	52.7	31.4	0.0	0.0					
	GME03	10.3	56.7	33.4	0.0	0.0					
	GME04	5.5	76.3	19.0	0.0	0.0					
	GME05	6.7	82.5	10.8	0.0	0.0					
Total		9.1	55.9	35.3	0.0	0.0					
Main Channel Bar	GMP01	3.5	28.2	69.0	0.0	0.0					
	GMP02	7.8	36.9	55.3	0.0	0.0					
	GMP03	3.8	45.0	51.3	0.0	0.0					
	GMP04	13.8	29.3	56.7	0.0	0.0					
Total		9.9	33.2	57.1	0.0	0.0					
South Side Channel Spur	GMS04	62.1	17.9	4.5	6.0	0.0					
Extension	GMS03	63.5	26.3	10.2	0.0	0.0					
	GMS02	70.0	21.4	8.6	0.0	0.0					
Total		65.1	21.7	7.7	2.1	0.0					
West Side Channel	GMW01	11.7	13.5	74.6	0.0	0.0					
	GMW02	7.7	43.3	48.1	0.0	0.0					
	GMW05	9.8	53.5	36.4	0.0	0.0					
	GMW07	0.7	42.5	56.8	0.0	0.0					
	GMW08	0.6	55.9	43.6	0.0	0.0					
Total		5.6	42.2	52.0	0.0	0.0					

¹ Silt/fines: 0-2 mm, Gravel: 2 - 64 mm, Cobble: 65-264 mm, Boulder: 265 - 4000mm



Figure 11. Dewatering present in the uppermost ~150 m of the East Side Channel on September 6, 2021 (discharge of approximately 450 m³/s).



4.2. Fish Community in 2021

4.2.1. Small-fish Boat Electroshocking

Small-fish boat electroshocking was conducted from August 4 to October 31, 2021. For photos of fish sampling and examples of individual fish captured by all methods consult Appendix A. A total of 13,947 m of linear habitat was electroshocked with 18,033 seconds of electroshocking effort applied (Table 6). Discharge in the Peace River was more consistent in Year 2 than Year 1; discharge measured between 744 m³/s in August and 1,080 m³/s in October (Year 1 discharge ranged from 2,134 m³ to 392 m³/s). Conductivity and water temperatures were within guidelines during all electroshocking surveys (170 – 620 μS/cm and 6.4 °C to 21.0°C¹¹) across all dates (Table 6). Water visibility varied between 0.4 and 2.5 m.

Small boat electrofishing yielded a catch of 266 fish, for a total CPUE of 3.25 fish/km-hour (Table 7)¹². Of the indicator species, Mountain Whitefish had the highest yield (129 fish; 1.58 fish/km-hour), followed by Walleye (9 fish; 0.11 fish/km-hour) and Bull Trout (3 fish;

¹² Note that electrofishing effort is presented in seconds, but effort within CPUE is presented in minutes, to allow for a more intuitive presentation of results.



¹¹ Note that three temperature exceedances up to 21.0°C were recorded in the Backwater Channel on August 4, 2021, however, these are expected to be the artifact of sampling in a shallow, low flow location, near the surface and, the deeper water sampled by boat electrofishing would be below 20°C.

0.04 fish/km-hour). Combined total CPUE for non-indicator species was 1.49 fish/km-hour. For a detailed breakdown of species captures by site, see Appendix D.

The highest catch rate during small-fish boat electroshocking was in the South Side Channel Spur Extension (83 fish; 29.38 fish/km-hour; Table 7), followed by the West Side Channel (67 fish; 24.70 fish/km-hour), the East Side Channel (50 fish; 17.56 fish/km-hour), the Backwater Channel (40 fish; 11.80 fish/km-hour), and the South Side Channel (26 fish; 5.54 fish/km-hour). Indicator species were captured in all the offset channels (Appendix D).



Offset Effectiveness Monitoring of Side Channel Site 108R

Table 6. Summary of site conditions and sampling effort during small-fish boat electroshocking surveys in Side Channel Site 108R offset habitat, August – October 2021. The Main Channel Bar was not sampled.

Channel	Site	Date	Discharge	Electofisher	Cloud Cover 1	Water Surface	Water	Water	Conductivity		Settings	Length	Effort
			(m^3/s)	Model		Visibility	Visibility (m)	Temp (°C)	(μS/cm)	Percent	Frequency (Hz)	(m)	(seconds)
Backwater Channel	PCR-OCES03	4-Aug-2021	746	GPP 5.0	Clear (0-10%)	High (flat surface)	0.4	21.0	620	50	30	723	1,106
	PCR-OCES04	4-Aug-2021	746	GPP 5.0	Clear (0-10%)	High (flat surface)	0.4	21.0	620	50	30	723	1,103
		31-Oct-2021	1080	GPP5.0	Clear (0-10%)	High (flat surface)	to bottom	6.7	170	20	30	723	225
	PCR-SB07	4-Aug-2021	746	GPP 5.0	Clear (0-10%)	High (flat surface)	0.4	21.0	540	55	30	479	597
		26-Sep-2021	1030	GPP 2.5	Unbroken clouds	High (flat surface)	1.2	11.7	193.2	13	60	500	847
											Area Total	3,148	3,878
East Side Channel	PCR-OCES07	5-Aug-2021	744	GPP 5.0	Clear (0-10%)	High (flat surface)	2.5	14.2	200	50	30	512	836
		31-Oct-2021	1080	GPP5.0	Clear (0-10%)	High (flat surface)	to bottom	6.4	170	20	30	412	709
	PCR-OCES08	5-Aug-2021	744	GPP 5.0	Clear (0-10%)	High (flat surface)	2	13.2	210	50	30	523	679
		31-Oct-2021	1080	GPP5.0	Clear (0-10%)	High (flat surface)	to bottom	6.4	170	20	30	700	1,073
											Area Total	2,147	3,297
South Side Channel	PCR-OCES01	5-Aug-2021	744	GPP 5.0	Clear (0-10%)	High (flat surface)	1.5	16.3	220	40	30	527	609
		31-Oct-2021	1080	GPP5.0	Clear (0-10%)	High (flat surface)	to bottom	6.7	170	22	30	509	799
	PCR-OCES02	31-Oct-2021	1080	GPP5.0	Clear (0-10%)	High (flat surface)	to bottom	6.7	170	20	30	1,300	1,666
	PCR-OCES09	5-Aug-2021	744	GPP 5.0	Clear (0-10%)	High (flat surface)	1.3	14.3	220	35	30	437	532
	PCR-OCES10	5-Aug-2021	744	GPP 5.0	Clear (0-10%)	High (flat surface)	2	13.5	210	45	30	389	432
	PCR-OCES11	4-Aug-2021	746	GPP 5.0	Clear (0-10%)	High (flat surface)	0.4	n/c	540	55	30	480	597
											Area Total	3,642	4,635
South Side Channel Spur Extension	PCR-OCES05	5-Aug-2021	744	GPP 5.0	Clear (0-10%)	High (flat surface)	0.7	13.1	290	40	30	668	935
		31-Oct-2021	1080	GPP5.0	Clear (0-10%)	High (flat surface)	to bottom	6.9	270	22	30	668	978
	PCR-OCES06	5-Aug-2021	744	GPP 5.0	Clear (0-10%)	High (flat surface)	0.7	14.8	280	45	30	675	807
		31-Oct-2021	1080	GPP 5.0	Clear (0-10%)	High (flat surface)	to bottom	6.9	270	22	30	675	1,067
											Area Total	2,686	3,787
West Side Channel	PCR-OCES12	5-Aug-2021	744	GPP 5.0	Clear (0-10%)	High (flat surface)	2	13.3	220	45	30	779	913
		30-Oct-2021	1120	GPP5.0	Clear (0-10%)	High (flat surface)	n/c	6.7	170	20	30	729	772
	PCR-OCES13	4-Aug-2021	746	GPP 5.0	Clear (0-10%)	High (flat surface)	2	13.2	200	40	30	816	751
											Area Total	2,324	2,436
											Grand Total	13,947	18,033

 $[\]overline{^{1}\text{Clear} = <10\% \text{ cloud}; \text{ Partly Cloudy} = 10-50\% \text{ cloud}, \text{ Mostly Cloudy} = 50-90\% \text{ cloud}; \text{ Overcast} = >90\% \text{ cloud}, \text{ n/c} = \text{not collected}}$



Table 7. Summary of fish captured by small-fish boat electroshocking in Year 2 (2021); the Main Channel Bar was not sampled.

Channel ¹	Species ²															
	Arctic	Grayling	Bull	Trout	Bu	ırbot	Mountain	Whitefish	Rainbo	w Trout	Wa	lleye	Non-Indicate	or Species	All Sp	ecies
	Catch	CPUE ²	Catch	CPUE ²	Catch	CPUE 2	Catch	CPUE ²	Catch	CPUE 2	Catch	CPUE 2	Catch	CPUE ²	Catch	CPUE ²
Backwater Channel	0	0.00	0	0.00	1	0.29	9	2.65	0	0.00	7	2.06	23	6.78	40	11.80
East Side Channel	0	0.00	0	0.00	0	0.00	27	9.48	0	0.00	0	0.00	23	8.08	50	17.56
South Side Channel	0	0.00	1	0.21	1	0.21	10	2.13	0	0.00	1	0.21	13	2.77	26	5.54
West Side Channel	0	0.00	2	0.74	0	0.00	55	20.28	1	0.37	1	0.37	8	2.95	67	24.70
South Side Channel Spur Extension	0	0.00	0	0.00	0	0.00	28	9.91	0	0.00	0	0.00	55	19.47	83	29.38
Total ³	0	0.00	3	0.04	2	0.02	129	1.58	1	0.01	9	0.11	122	1.49	266	3.25

¹ Only channels sampled are shown

² CPUE = Catch Per Unit Effort (fish/km-hour)

³ Total CPUE (per species) was calculated as total catch/total effort

4.2.2. Large-Fish Boat Electroshocking

Large-fish boat electroshocking was repeated at three locations within Side Channel Site 108R (the East Side Channel, West Side Channel, and the Main Channel Bar of the mainstem of the Peace River). Sampling was carried out on four occasions from late August to late September 2021 (Table 8). Daily average discharge ranged from 572 m³/s to 873 m³/s. In total, 8,024 m of habitat were electroshocked during 7,348 seconds of effort.

Over the course of sampling 517 fish were captured (Table 9). Of the indicator species, Mountain Whitefish were the most numerous (266 individuals; 16.24 fish/km/hour), followed by Walleye (15 individuals; 0.92 fish/min) and Bull Trout (8 individuals; 0.49 fish/km-hour) (Table 9). A total of 228 non-indicator fish were captured, with a CPUE of 13.92 fish/km-hour. No Rainbow Trout, Arctic Grayling, Burbot or Goldeye were captured. For a detailed breakdown of catch by species see Appendix D.

CPUE was highest in the Main Channel Bar (178 fish captured; 115.89 fish/km-hour), followed by the West Side Channel (219 fish captured; 101.20 fish/km-hour) and the East Side Channel (120 fish captured; 70.93 fish/km-hour; Table 9).



Offset Effectiveness Monitoring of Side Channel Site 108R

Table 8. Summary of site conditions and sampling effort during large-fish boat electroshocking surveys in the Peace River in August and September 2021. All sampling used an SRH-18H electroshocking boat.

Channel	Site	Date	Discharge (m ³ /s) ¹	Water	Air Temp	Conductivity	Water	Cloud Cover ²	Model		Settings	Site Length	Effort
			3 ()	Temp (°C)	(°C)	(μS/cm)	Visibility (m)			Percent	Amperes	(m)	(seconds)
East Side Channel	OEM-DSC	17-Aug-2021	873	13.1	12	180	1.1	Partly Cloudy (10-50%)	SR-18H (Cas)	15	4	660	805
		24-Aug-2021	632	13.1	15	200	0.2	Clear (0-10%)	SR-18H (Cas)	15	4	560	721
		1-Sep-2021	572	11.8	10	180	0.65	Overcast (90-100%)	SR-18H (Cas)	15	4	560	685
		14-Sep-2021	678	11.26	15	210	1.1	overcast	SR-18H Cal	41	2.5	451	519
											Channel Effort	2,231	2,730
Main Channel Bar	OEM-MS	16-Aug-2021	533	14	15	170	1.2	Mostly Cloudy (51-90%)	SR-18H (Cas)	15	3.9	740	505
		25-Aug-2021	513	14	22	180	0.25	Clear (0-10%)	SR-18H (Cas)	15	4	740	461
		1-Sep-2021	572	n/c	17	180	1.2	Partly Cloudy (10-50%)	SR-18H (Cas)	15	4	740	494
		14-Sep-2021	678	11.33	14	220	1.1	overcast	SR-18H Cal	44	2.5	740	408
											Channel Effort	2,960	1,868
West Side Channel	OEM-USC	17-Aug-2021	873	13.3	15	170	1	Clear (0-10%)	SR-18H (Cas)	15	4	890	700
		24-Aug-2021	632	14.4	20	200	0.2	Clear (0-10%)	SR-18H (Cas)	15	4	950	860
		1-Sep-2021	572	12.1	12	170	1.1	Overcast (90-100%)	SR-18H (Cas)	16	4	810	739
		15-Sep-2021	921	11	13	200	1.5	mostly cloudy	SR-18H Cal	45	2.5	183	451
											Channel Effort	2,833	2,750
											Total Effort	8,024	7,348

¹ Discharge represented as daily average, measured at the PAP WSC gauge in the Peace River mainstem

Table 9. Summary of fish captured through large-fish boat electroshocking in Year 2 (2021); only the East Side Channel, West Side Channel and the Main Channel Bar were sampled.

Channel 1								Specie	es								
	Arctic (Grayling	Bull	Trout	Bu	Burbot Mountain Whitefish Rainbow Trout						lleye	Non-In	Non-Indicator		All Species	
	Catch	CPUE ²	Catch	CPUE ²	Catch	CPUE ²	Catch	CPUE ²	Catch	CPUE ²	Catch	CPUE ²	Catch	CPUE ²	Catch	CPUE ²	
East Side Channel	(0.00	,	2 1.18	C	0.00	50	29.55	(0.00	1	0.59	67	39.60	120	70.93	
West Side Channel	(0.00		3 1.39	0	0.00	122	56.37	(0.00	9	4.16	85	39.28	219	101.20	
Main Channel Bar	(0.00		3 1.95	0	0.00	94	61.20	(0.00	5	3.26	76	49.48	178	115.89	
Total ³	0	0.00		8 0.49	0	0.00	266	16.24		0.00	15	0.92	228	13.92	517	31.57	

¹Only channels sampled are shown



² Clear = <10% cloud; Partly Cloudy = 10-50% cloud, Mostly Cloudy = 50-90% cloud; Overcast = >90% cloud, n/c = not collected

² CPUE = Catch Per Unit Effort (fish/km-hour)

³Total CPUE (per species) was calculated as total catch/total effort

4.2.3. Backpack Electrofishing

In Year 2, 9,755 seconds of backpack electrofishing were carried out across 1,288 m of shoreline (Table 10). Most of this effort was targeted in the East and West Side Channels (3,867 seconds and 4,380 seconds, respectively), with an additional 1,508 seconds conducted in the South Side Channel.

In total, 422 fish were captured, and CPUE was 120.91 fish/km-hour. Few indicator species were captured; fourteen Burbot were captured across all sites (4.01 fish/km-hour), but no other indicator species were observed. The most fish were caught in the South Side Channel (189 individuals; 2118.28 fish/km-hour) followed by the West Side Channel (132 individuals; 182.96 fish/km-hour) and the East Side Channel (101 individuals; 195.08 fish/km-hour; Table 11). For a detailed breakdown of catch by species, see Table 8 in Appendix D.



Table 10. Summary of site conditions and sampling effort during backpack electrofishing surveys in the Peace River in August - October 2021.

Channel	Site	Date	Daily Average	Water	Conductivity	Estimated	EF Model		Settings	<u> </u>	Site Length	Effort
			Discharge (m ³ /s)	Temp (°C)	(μS/cm)	Visibility (m)	-	Volts (V)		Duty Cycle (%)	_	
East Side Channel	PCR-BP03	26-Sep-2021	1,030	12.0	200	1.2	12-B	200	60	36	105	752
_		25-Oct-2021	949	8.3	200		LR-24	300	60	12	77	891
	PCR-OCEF03	5-Aug-2021	744	13.0	180	1.5	12-B	500	60	n/c	100	901
_		25-Oct-2021	949	8.3	200		LR24	300	60	12	100	691
	PCR-OCEF05	5-Aug-2021	744	13.3	180	1.5	12-B	500	60		100	632
									Cł	nannel Total	482	3,867
South Side Channel	PCR-OCEF06	5-Aug-2021	744	13.8	180	1.5	12-5R	500	60	n/c	100	730
		25-Oct-2021	949	8.3	200	3	LR24	300	60	12	113	778
									Cł	nannel Total	213	1,508
West Side Channel	PCR-BP01	26-Sep-2021	1,030	12.1	185	1.3	12-B	200	60	36	100	835
		25-Oct-2021	949	9.4	190	2	LR24	300	60	12	93	661
	PCR-OCEF02	5-Aug-2021	744	13.1	180	1.5	12-B	500	60	n/c	100	505
		25-Oct-2021	949	9.0	190	2	LR24	300	60	12	110	901
	PCR-OCEF04	26-Oct-2021	976	8.3	200	3	LR24	300	60	12	90	784
•	PCR-OCEF07	5-Aug-2021	744	13.2	180	1.5	12-B	500	60	n/c	100	694
									Cl	nannel Total	593	4,380
										Grand Total	1,288	9,755



Table 11. Summary of indicator species captured by backpack electrofishing in Year 2 (2021).

Channel 1								Sp	ecies							
	Arctic	Grayling	Bull	Trout	Bu	rbot	Mountain	Rainbo	Rainbow Trout Walleye		lleye	Non-Indicator		All Species		
	Catch	CPUE ²	Catch	CPUE ²	Catch	CPUE 2	Catch	CPUE ²	Catch	CPUE ²	Catch	CPUE ²	Catch	CPUE ²	Catch	CPUE ²
East Side Channel	0	0.00	0	0.00	1	1.93	0	0.00	0	0.00	0	0.00	100	193.14	101	195.08
South Side Channel	0	0.00	0	0.00	11	123.29	0	0.00	0	0.00	0	0.00	178	1994.99	189	2118.28
West Side Channel	0	0.00	0	0.00	2	2.77	0	0.00	0	0.00	0	0.00	130	180.18	132	182.96
Total ³	0	0.00	0	0.00	14	4.01	0	0.00	0	0.00	0	0.00	408	116.90	422	120.91

¹Only areas sampled are shown

² CPUE = Catch Per Unit Effort (fish/km-hour)

³ Total CPUE (per species) was calculated as total catch/total effort

4.2.4. Minnow and Hoop Trapping, Gillnetting and Beach Seining

Due to the low catch of indicator species, data tables for minnow and hoop trapping, gillnetting and beach seining have been placed in Appendix D. In total 842 hours of trapping with minnow and hoop traps were completed between late August and early October. Trapping was concentrated in the East, West, and South Side Channels. A total of four fish were captured (all in minnow traps): three sucker spp. in the South Side Channel Spur Extension and one Longnose Sucker in the West Side Channel. None of the fish captured were indicator species.

Three gill net sets were made between late September and late October. A total of 6.5 hours of gillnetting was conducted, with each set ranging between 2.0 and 2.3 hours. Twenty-seven fish were captured in the East Side Channel, including 22 sucker spp., 4 Northern Pike, and 1 Mountain Whitefish. A Mountain Whitefish and a White Sucker were captured in the South Side Channel. All fish captured were adults. No fish were captured at the site located in the Backwater Channel.

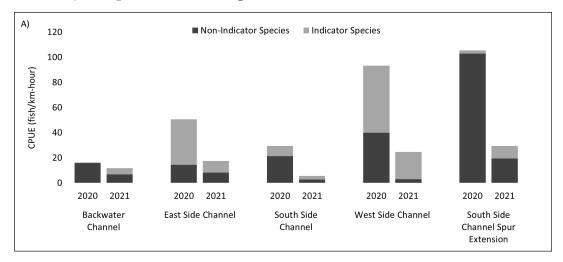
Beach seining was conducted in late September and late October over 1,500 m² of habitat, including 1,200 m² in the South Side Channel, 300 m² in the South Side Channel Spur Extension, and three 12 m long seines in the East Side Channel. In total, 587 fish were captured, including four in the East Side Channel, 115 in the South Side Channel, and 468 in the South Side Channel Spur Extension. None of the fish captured were indicator species.

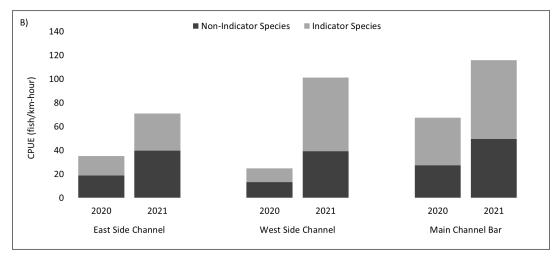
4.2.5. Catch by Year

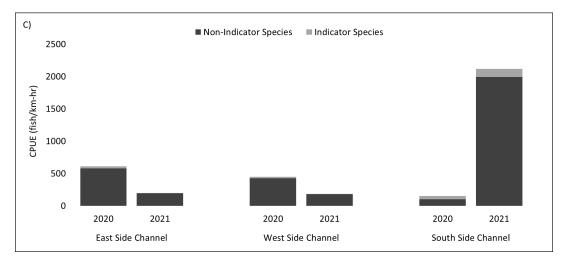
Preliminary figures were generated to compare the CPUE of indicator and non-indicator species for the three electrofishing methods in each offset channel by year (2020 and 2021). Monitoring shows continued fish use of the Side Channel Site 108R habitats, with some differences present between years and between methods. Further analysis of between year trends is planned for Year 3 reporting.



Figure 12. Catch per unit effort (CPUE) for indicator and non-indicator species by offset location, for Year 1 and Year 2 of Side Channel Site 108R OEM, for a) small-fish boat electroshocking, b) large-fish boat electroshocking, and c) backpack electrofishing.







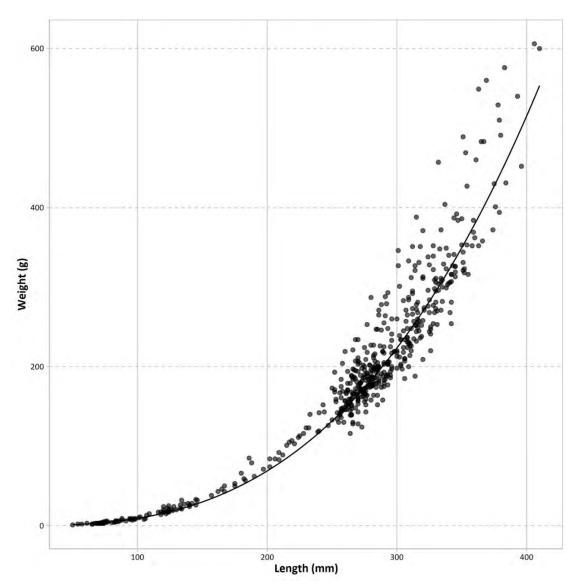


4.3. <u>Individual Fish Metrics</u>

4.3.1. Length-Weight Relationship

Out of the indicator species, Mountain Whitefish had a substantially higher catch which allowed the length-weight relationship to be plotted, and for condition factor to be calculated. The length-weight relationship indicates that in 2021 the Mountain Whitefish catch was dominated by adults sized from 250 – 350 mm FL, although smaller individuals were captured as well (Figure 13). In individuals smaller than 250 mm FL there is little variation in the relationship between length and weight, but above 250 mm FL variation is more obvious.

Figure 13. Length-weight relationship for Mountain Whitefish captured within Side Channel Site 108R in 2021.





4.3.2. Condition Factor

Body condition (Fulton's Condition Factor (K)) was calculated for the two years of study for Mountain Whitefish. Too few individuals of other species were captured to calculate a condition factor. Analysis of between year trends is planned for Year 3 reporting.

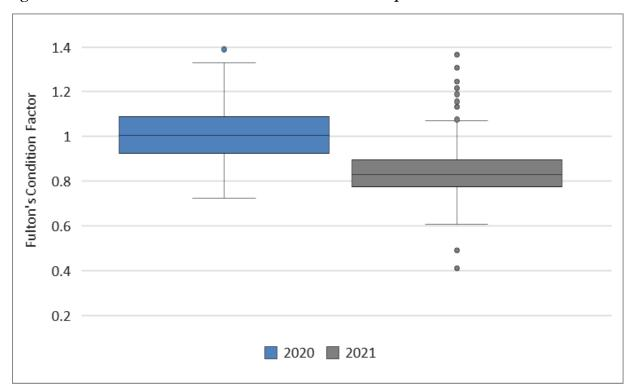


Figure 14. Condition factor for Mountain Whitefish captured in 2020 and 2021.

4.3.3. Length Frequency

Length frequency histograms were generated for fish caught using electrofishing (backpack and small and large boat electrofishing combined; Figure 15, Figure 16 and Figure 17). The catch of Mountain Whitefish was biased larger individuals (i.e., ≥250 mm), with individuals under 250 mm less common. This is likely due to the methods used; the catch was predominately made via boat electroshocking, which tends to be biased towards larger bodied individuals that inhabit deeper water that boats can access.

Among other indicator species with individuals captured, Bull Trout and Walleye only had size ranges representative of adult fish captured. Burbot were captured more abundantly in sizes representative of juveniles, with only one individual above 200 mm FL. A single large adult Rainbow Trout was also captured. Among non-indicator species, a variety of life stages were present for each sucker species, whereas life stages cannot be discerned for other species.



Figure 15. Length frequency histogram for Mountain Whitefish captured via electrofishing within Side Channel Site 108R in 2021.

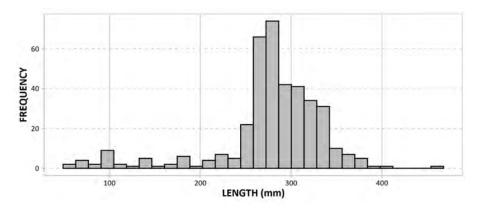


Figure 16. Length frequency histograms for indicator species (excluding Mountain Whitefish) captured in Side Channel Site 108R in 2021 (Mountain Whitefish displayed separately).

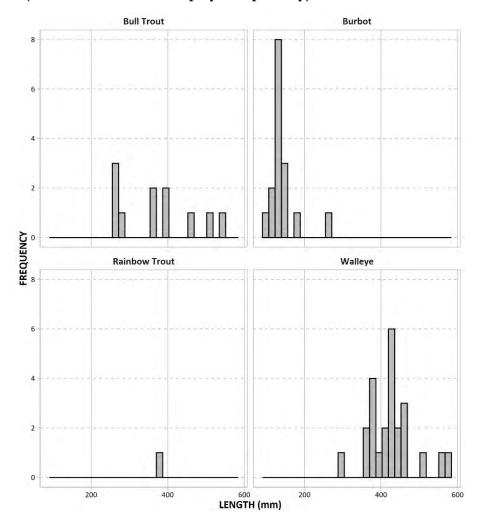
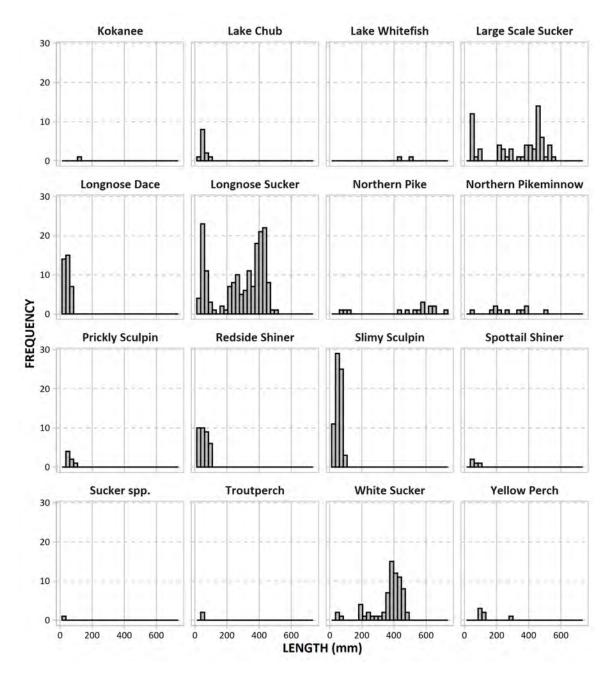




Figure 17. Length frequency histograms for non-indicator species captured in Side Channel Site 108R in 2021.



4.3.4. Diversity Profiles

A diversity profile was used to examine species diversity in Years 1 and 2. Diversity profiles for Site 108R indicate a decline in the effective number of species with increasing values of q, indicating that a few fish species dominate the catch (Figure 18).



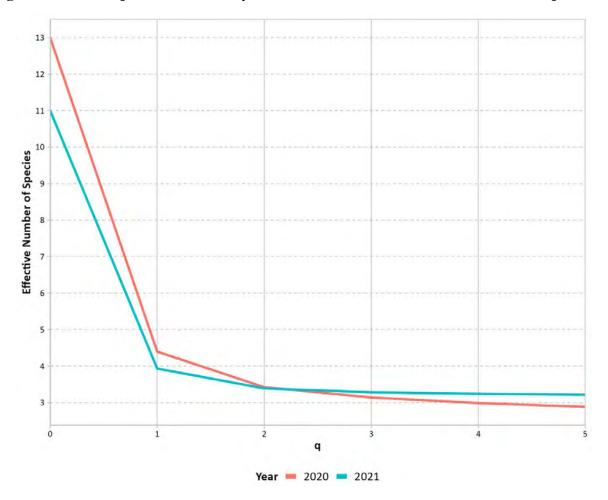


Figure 18. Comparison of diversity metrics between Years 1 and 2, for all fish captured.

5. DISCUSSION

This report describes the second year of Offset Effectiveness Monitoring (OEM) conducted in the late summer and fall of 2021 at the offset area Side Channel Site 108R. The offset area is a large addition of constructed and enhanced aquatic habitat downstream of the Site C Clean Energy Project, designed to provide additional fish habitat to offset the effects of dam construction and site preparation. This study includes effectiveness monitoring of physical habitat attributes and fish use of the offsetting habitats. Overall, the modified and constructed habitats provide new, high-quality fish habitat, as indicated by channel morphology, habitat suitability, and habitat use results.

5.1. Physical Habitat Sampling

5.1.1. Longitudinal Bed Profiles

Results of the longitudinal bed profiles show most sections of the offset channels have preserved asbuilt conditions as planned, though certain sections have been affected by instances of channel degradation. The comparison of longitudinal bed profiles with NHC's as-built surveys (NHC 2020)



showed changes for portions the East, West, and Main Channel, while the Backwater Channel and the South Side Channel Spur Extension matched the as-built more closely (Figure 5 to Figure 9). The deviations from as-built surveys were notable when comparing the 2020 and 2021 bed profiles, i.e., bedform changes continued for the East, West and Main Channel between 2020 and 2021.

While some changes in bed profiles can be attributed to measurement inaccuracies, the major changes are due to geomorphic processes (erosion and aggradation), which are suspected to be driven by high flows in the Peace River in 2020 and 2021. Changes in bed profile at high flows (2,500 m 3 /s) in the East and West Channel were also predicted by NHC's morphodynamic modelling (NHC 2016), which assumed easily erodible substrate may be shifted (D $_{50}$ = 10 mm).

Many of the morphological features included described in the as-built surveys remain, indicating that fish habitat is for the most part provided as intended in the design. A point of concern is that deviations from the as-built have occurred at the inlet or outlet of some offset locations (i.e., the East and West Side Channels, and Main Channel Bar), which may affect flow patterns in the adjacent habitats. In the case of the East Side Channel, aggradation at the inlet led to a loss of connectivity at low flows, and channel drying. Though this likely only occurs at extreme low flows, it illustrates the possibility of changes in bedform over time that could be detrimental to the objectives of the offsetting program (i.e., that the offsets maintain their design and purpose over time).

5.1.2. Weighted Usable Habitat

Habitat suitability results indicate that Side Channel Site 108R continues to provide a large area of high quality functional aquatic habitat. A diversity of habitats is provided by the range of depths, velocities, and substrate compositions within Side Channel Site 108R. In general, the offset habitats are providing suitable habitat for indicator species (i.e., Arctic Grayling, Mountain Whitefish, Rainbow Trout, and Walleye), and represent many thousand square meters of fish habitat that were not previously usable downstream of Site C.

More specifically, WUA and usability calculations (Section 4.1.3;) suggested that all indicator species had substantial usable habitat within the different offset locations of Side Channel Site 108R. Species and life stages that prefer slower, deeper water (i.e., juvenile and adult Arctic Grayling, juvenile and adult Mountain Whitefish, Walleye) have suitable habitat in the Backwater Channel and the South Side Channel Spur Extension. Among species/life stages that prefer moderate velocity in shallower water (i.e., juvenile/adult Rainbow Trout), the West Side Channel and the East Side Channel were the preferred habitat. Despite some changes due to aggradation, these offset locations continue to provide large areas of highly usable habitat, supporting the objective that the offset locations maintain their design and purpose over time.

5.1.3. Substrate and Channel Morphology

Surveys of substrate, large woody debris, and vegetation indicate that for the most part, these additional components of fish habitat are performing as expected. Gravel and cobbles dominated the



higher velocity locations (i.e., the West and East Side Channels, and the Main Channel Bar) while low velocity locations (i.e., the Backwater Channel and the South Side Channel Spur Extension) featured abundant fine sediment. Aquatic vegetation was observed in the Backwater Channel; however, other channels appear to remain unvegetated. Submerged root wads and debris catcher pilings were intact. Channel widening may continue in locations where banks have sloughed, particularly in the East and West Side Channels.

Overall, the variety of substrates found in the different offset locations offer suitable habitat for fish. The abundance of cobble offers rich interstitial spaces for juvenile fish, however, some fine sediment accumulation in slow velocity habitats may infill those spaces. The large woody debris and debris catchers have withstood high flows and continue to provide quality cover for juvenile fish. Colonization by vegetation has only been evident in the Backwater Channel, but less macrophyte growth would be expected at other offset locations with higher velocities and substrate dominated by gravel and cobble. These habitat factors are functioning as designed, however, continued bank sloughing and channel widening in the East and West Side Channels may affect the quality of fish habitat in adjacent habitats at low flows.

5.2. Fish Community

Fish habitat use data collected in Year 2 indicates that the enhanced and constructed habitats are being used by some but not all the Indicator Species. Of the indicator species, Mountain Whitefish had the highest catch in the offsetting habitats, Walleye were present in lower numbers, while a single capture of Rainbow Trout and no captures of Arctic Grayling were recorded. The absence of Rainbow Trout and Arctic Grayling are likely a function of the overall abundance of these species in the area surrounding Side Channel Site 108R. In the Peace River near 108R the 2020 Peace River Large Fish Indexing Program reported only 4 Rainbow Trout and 6 Arctic Grayling in (Golder 2021), while the Peace River Composition and Abundance Survey reported 10 Arctic Grayling and 3 Rainbow Trout (Triton 2021). Without a large source population surrounding the site, colonization by these species may take place slowly, despite available high-quality habitat. Mountain Whitefish were the most abundance indicator species captured in the above studies, and their presence in the offset areas indicate that the Peace River population is expanding into the newly wetted (or enhanced) areas as planned (BC Hydro 2015a).

Overall, non-indicator species were a larger portion of the catch than indicator species, making up 75% of the total catch. Though not considered target species, these groups nonetheless represent important parts of the aquatic ecosystem. Their continued presence in the offset locations supports the objective of creating a biologically effective offset that supports ongoing productivity.

6. CONCLUSION

This report represents Year 2 of offset environmental monitoring at Side Channel Site 108R. Physical features of Side Channel Site 108R, and the fish community were monitored. Modelled results of



habitat suitability show offsetting is providing habitat for the indicator species it was designed for. The longitudinal bed profiles and ADCP transects show for the most part the channels are maintaining their form, with some exceptions. Overall, the fish captures in 2021 suggest that fish continue to use habitat in Side Channel Site 108R. Of the indicator species, many Mountain Whitefish were captured, with fewer of the other indicator species encountered. Further monitoring is planned to occur in 2022 (Year 3). Recommendations for the Year 3 study can be found in a separate recommendations memo (Whelan and Sherstone 2022).



REFERENCES

- BC Hydro. 2015a. Fisheries and Aquatic Habitat Monitoring and Follow-up Program. Site C Clean Energy Project, British Columbia Hydro and Power Authority. December 22, 2015.
- BC Hydro. 2015b. DFO Application for Authorization Site Preparation Site C Clean Energy Project. Report prepared by BC Hydro. Submitted to DFO on 23 February 2015. 80 pages + 15 appendices.
- BC Hydro. 2015c. DFO Application for Authorization Dam Construction, Reservoir Preparation, and Filling- Site C Clean Energy Project. Report prepared by BC Hydro. Submitted to DFO on 15 December 2015. 178 pages + 24 appendices.
- Blackwell, B.G., M.L. Brown and D. Willis. 2000. Relative weight (Wr) status and current use in fisheries assessment and management. Reviews in Fisheries Science 8:1–44.
- Bovee, K.D. 1978. Probability-of-use criteria for the family salmonidae: Instream flow information paper No. 4, U.S. Fish and Wildlife Service, FWS/OBS-78/07, Ft. Collins, Colorado.
- DFO (Fisheries and Oceans Canada). 2015. Fisheries Act Authorization (15-HPAC-00170). Issued September 30, 2015. 6 pp.
- DFO (Fisheries and Oceans Canada). 2016. Reissuance of *Fisheries Act* Authorization (15-HPAC-01160). Issued August 22, 2016. 16 pp.
- ECWO (Environment Canada Water Office). 2020. Real-Time Hydrometric Data Graph for Peace River above Pine River (07FA004) (BC). Available online at: https://wateroffice.ec.gc.ca/report/real-time-e.html?stn=07FA004. Accessed on February 1, 2020.
- EMA. (Environmental Management Associates Ltd.). 1994. Bull trout juvenile and spawning habitat preference criteria, Smith-Dorrien Creek, Alberta. Edmonton, AB: Alberta Environmental Protection; 18 pp.
- Golder Associates Ltd. 2017. Site C Reservoir Tributary Fish Population Indexing Survey (Mon-1b, Task 2c) 2016 Investigations. Report prepared for BC Hydro, Vancouver, British Columbia. Golder Report No. 1650533: 28 pages + 3 appendices.
- Golder Associates Ltd. 2019. Site C Reservoir Tributary Fish Population Indexing Survey (Mon-1b, Task 2c) 2018 Investigations. Report prepared for BC Hydro, Vancouver, British Columbia. Golder Report No. 1650533: 49 pages + 3 appendices.
- Golder (Golder Associates Ltd.). 2020. Site C Clean Energy Project Offset Effectiveness Monitoring. River Road Rock Spurs and Upper Site 109L 2019 investigations. Report prepared for BC Hydro, Vancouver, British Columbia. Golder Report No. 19121769F: 50 pages + 4 appendices.



- Golder Associates Ltd. 2021. Peace River Large Fish Indexing Survey 2020 Investigations. Report prepared for BC Hydro, Vancouver, British Columbia. Golder Report No. 20136470-015. 98 pages + 6 appendices.
- Hubert. W.A., R.S. Helzner, and L.A. Lee. 1985. Habitat Suitability Index Models and Instream Flow Suitability Curves: Arctic Grayling Riverine Populations. Biological Report by USGS. 35 pp. Available online at: https://play.google.com/books/reader?id=f2ijb6EYVpgC&pg=GBS. https://play.google.com/books/reader?id=f2ijb6EYVpgC&pg=GBS.
- Le Cren, E. 1951. The length-weight relationship and seasonal cycle in gonad weight and condition in the perch (*Perca fluviatilis*). J. Animal Ecology. 66: 1504-1512.
- Leinster T and C.A. Cobbold. 2012. Measuring diversity: the importance of species similarity. Ecology 93(3): 477–489.
- Ma B.O., E. Parkinson, E. Olson, D.C. Pickard, B. Connors, C. Schwarz, and D. Marmorek. 2015. Site C Monitoring Plan power analysis. Final report. Prepared for BC Hydro by ESSA Technologies Ltd. 64 pp. + appendices.
- Mainstream (Mainstream Aquatics Ltd.). 2006. Habitat No Net Loss Plan for the Dunvegan Hydroelectric Project 2nd Revision. Prepared for Glacier Power Ltd. Report No. 04005F: 57 pp. + appendices.
- Mainstream (Mainstream Aquatics Ltd.). 2010. Site C fisheries studies Peace River Fish Inventory. Prepared for BC Hydro Site C Project, Corporate Affairs Report No. 09008AF: 90 p. + plates (Volume 1) and appendices (Volume 2).
- Mainstream (Mainstream Aquatics Ltd.). 2011. Site C fisheries studies 2010 Peace River Fish Inventory. Prepared for B.C. Hydro Site C Project, Corporate Affairs Report No. 10005F: 102 p. + plates and appendices.
- Mainstream (Mainstream Aquatics Ltd.). 2013. Site C fisheries studies 2011 Peace River Fish Inventory. Prepared for B.C. Hydro Site C Project, Corporate Affairs Report No. 11005F: 98 p. + plates and appendices.
- NHC (Northwest Hydraulic Consultants). 2016. Site C Clean Energy Project Downstream Fish Habitat Mitigation Side Channel Site 108R and 109L Detailed Design Memorandum. Memo prepared for BC Hydro. February 28, 2016.
- NHC (Northwest Hydraulic Consultants). 2019. Site C Clean Energy Project; General Plant; Fish Habitat Mitigation; Downstream Side Channel Site 108R; 2018 Construction; Construction Access. Issues for Construction Drawing Set. November 14, 2019.
- NHC (Northwest Hydraulic Consultants). 2020. Site C 108R Habitat Compensation Construction Completion Document. August 14, 2020.



- Oksanen, J., F.G. Blanchet, M. Friendly, R. Kindt, P. Legendre, D. McGlinn, P.R. Minchin, R.B. O'Hara, G.L. Simpson, P. Solymos, M. Henry H. Stevens, E. Szoecs, and H. Wagner 2020. vegan: Community Ecology Package. R package version 2.5-7. Available online at: https://rdrr.io/cran/vegan/. Accessed on February 3, 2021.
- Ptolemy, R. 2001. Water use planning (WUP) Delphi curves. BC Ministry of Environment, Victoria, BC.
- R Core Team. 2020. R: A language and environment for statistical computing. R Foundation for Statistical Computing, Vienna, Austria. Available online at: https://www.R-project.org. Accessed on February 4, 2021.
- Triton Environmental Consultants Ltd. 2022. Peace River Fish Composition and Abundance Survey Mon-2, Task 2b Construction Year 7 (2021) Annual Report. Report prepared for BC Hydro, Vancouver, British Columbia. Report No. 10584/P5311: 100 pages + 7 appendices.
- Whelan, C. and T. Sherstone. 2022. Side Channel Site 108R Year 2 Recommendations Memo. Prepared for BC Hydro by Ecofish Research Ltd., May 3, 2022.

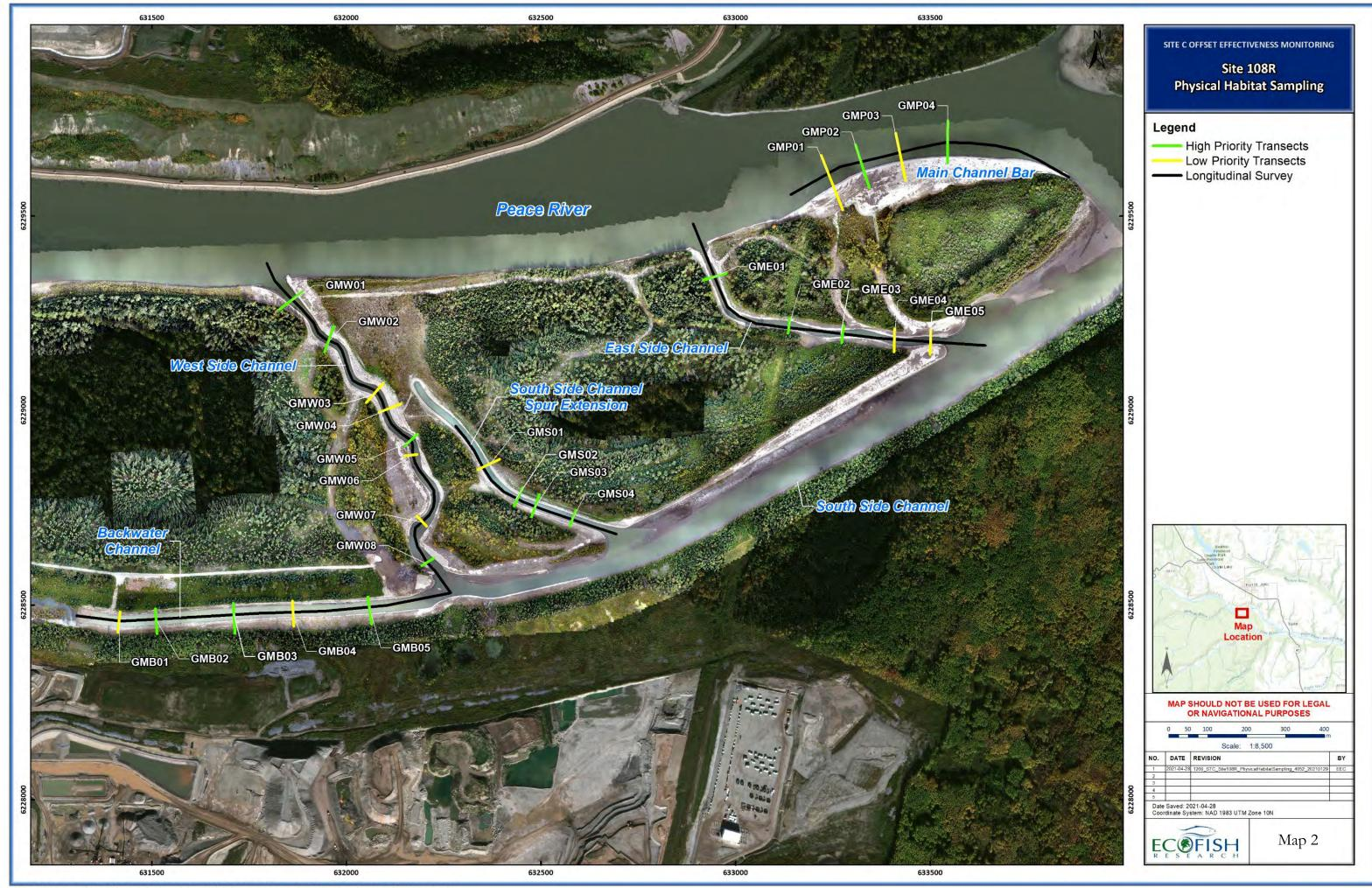
Personal Communications

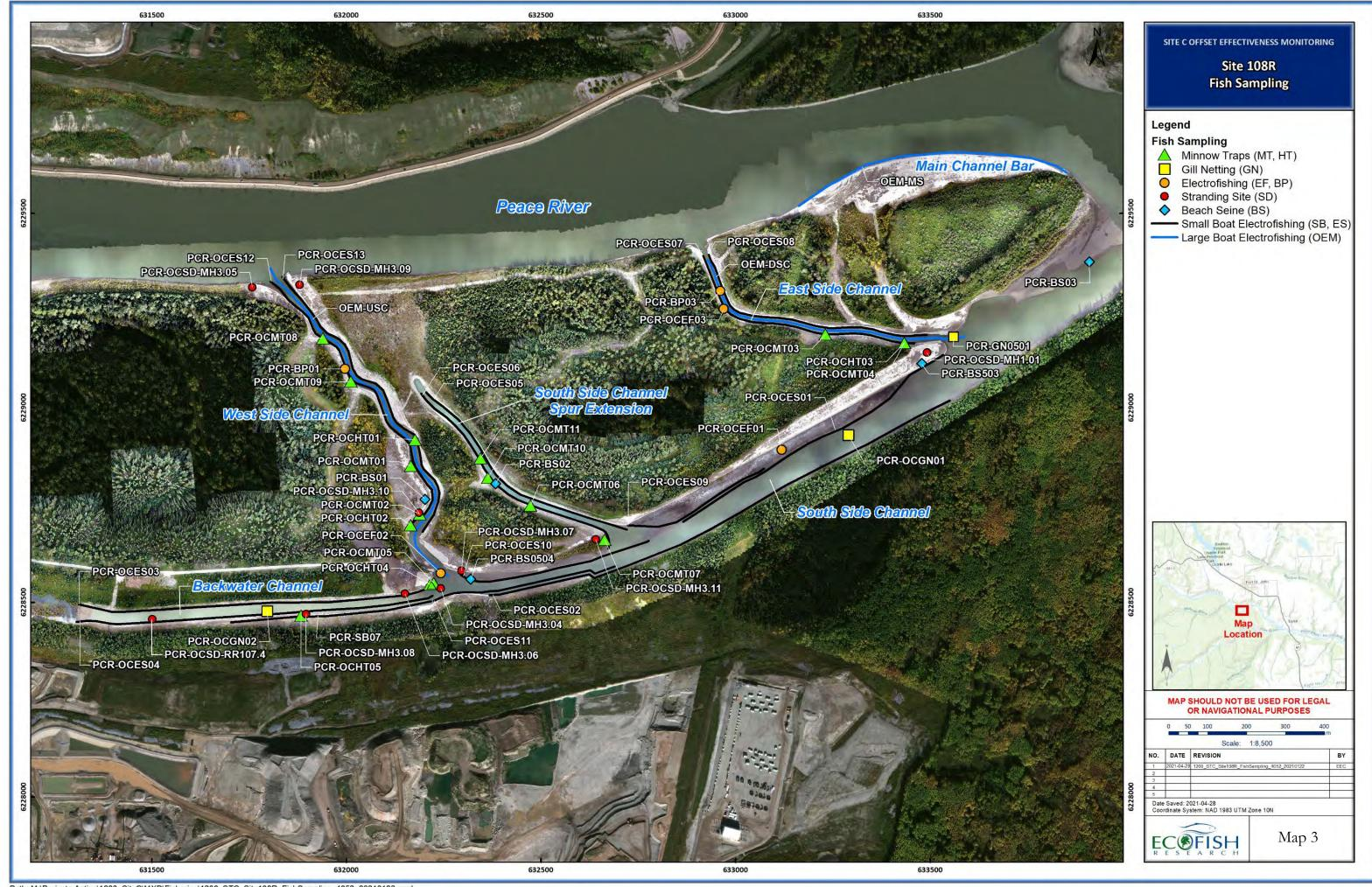
- Ford, D. 2021. Associate / Senior Fisheries Biologist, Golder Associates Ltd. Email communication with T. Sherstone, Ecofish Research Ltd. January 15, 2021.
- LeRuez, M. 2021. Senior Project Manager, Triton Environmental Consultants. Email communication with T. Sherstone, Ecofish Research Ltd. January 5, 2021.



PROJECT MAPS







APPENDICES



Appendix A. Fish Sampling Photographs



TABLE OF CONTENTS

LIST	OF FIGURES	II
1.	SOUTH SIDE CHANNEL SPUR EXTENSION	1
2.	EAST SIDE CHANNEL	4
3.	WEST SIDE CHANNEL	7
4.	BACKWATER CHANNEL	12
5.	SOUTH SIDE CHANNEL	15
6.	FISH SPECIES CAUGHT	18



LIST OF FIGURES

Figure 1.	Looking downstream at PCR-OCES05 on August 6, 2021 (762 m ³ /s)	1
Figure 2.	Looking downstream at PCR-OCES06 on August 5, 2021 (748 m³/s)	1
Figure 3.	Looking at minnow trap set at PCR-OCMT10 on August 4, 2021 (747 m³/s)	2
Figure 4.	Looking at minnow trap set at PCR-OCMT11 on August 4, 2021 (747 m³/s)	2
Figure 5.	Looking at minnow trap set at PCR-OCMT16 on August 4, 2021 (747 m³/s)	3
Figure 6.	Looking at PCR-OCMT19 on August 4, 2021 (747 m³/s)	3
Figure 7.	Looking downstream at PCR-OCES07 on August 5, 2021 (748 m³/s)	4
Figure 8.	Looking downstream at PCR-OCES08 on August 5, 2021 (748 m³/s).	4
Figure 9.	Looking upstream at PCR-OCEF03 on August 5, 2021 (748 m³/s).	5
Figure 10.	Looking at minnow trap set at PCR-OCMT03 on August 4, 2021 (747 m³/s)	5
Figure 11.	Looking at minnow trap set at PCR-OCMT04 on August 4, 2021 (747 m³/s)	6
Figure 12.	Looking at hoop trap set at PCR-OCHT03 on August 5, 2021 (748 m³/s)	6
Figure 13.	Looking downstream at PCR-OCES12 on August 4, 2021 (747 m³/s).	7
Figure 14.	Looking upstream top of PCR-OCES13 on August 4, 2021 (747 m³/s)	7
Figure 15.	Looking downstream at PCR-OCEF02 on October 25, 2021 (823 m³/s)	8
Figure 16.	Looking downstream at PCR-OCEF04 on October 26, 2021 (811 m³/s).	8
Figure 17.	Looking at minnow trap set at PCR-OCMT01 on October 25, 2021 (823 m³/s)	9
Figure 18.	Looking at minnow trap set at PCR-OCMT02 on August 4, 2021 (747 m³/s)	9
Figure 19.	Looking at minnow trap set at PCR-OCMT05 on August 4, 2021 (747 m³/s)	10
Figure 20.	Looking at PCR-OCMT08 on August 4, 2021 (747 m³/s)	10
Figure 21.	Looking at PCR-OCMT09 on August 4, 2021 (747 m³/s)	11
Figure 22.	Looking at hoop trap set at PCR-OCHT02 on August 4, 2021 (747 m³/s)	11
Figure 23.	Looking downstream at PCR-OCES03 on August 4, 2021 (747 m³/s).	12
Figure 24.	Looking downstream at PCR-OCES04 on August 4, 2021 (747 m³/s).	12
Figure 25.	Looking at PCR-OCMT12 on October 25, 2021 (823 m ³ /s)	13
Figure 26.	Looking at PCR-OCMT13 on October 25, 2021 (823 m ³ /s)	13
Figure 27.	Looking at PCR-OCMT14 on October 25, 2021 (823 m ³ /s)	14
Figure 28.	Looking at PCR-OCMT15 on October 25, 2021 (823 m³/s).	14



Figure 29.	Looking downstream at PCR-OCES01 on August 4, 2021 (747 m ³ /s)15
Figure 30.	Looking downstream at PCR-OCES09 on August 4, 2021 (747 m³/s)15
Figure 31.	Looking downstream at PCR-OCES10 on August 4, 2021 (747 m³/s)16
Figure 32.	Looking downstream at PCR-OCES11 on August 4, 2021 (747 m³/s)16
Figure 33.	Looking at gill net set at PCR-OCGN0501 on October 26, 2021 (811 m³/s)17
Figure 34.	Burbot (132 mm) caught at PCR-OCEF06 on October 25, 2021 (823 m³/s)18
Figure 35.	Burbot (146 mm) caught at PCR-OCEF06 on August 5, 2021 (748 m³/s)18
Figure 36.	Yellow Perch (125 mm) caught at PCR-OCES04 on August 4, 2021 (747 m³/s)19
Figure 37.	Northern Pike (72 mm) caught at PCR-OCEF06 on August 5, 2021 (748 m³/s)19
Figure 38.	Lake Chub (59 mm) caught at PCR-OCEF02 on October 25, 2021 (823 m³/s)20
Figure 39.	Largescale Sucker (399 mm) caught at PCR-OCES10 on August 5, 2021 (748 m³/s)20
Figure 40.	Longnose Sucker (43 mm) caught at PCR-BS03 on October 26, 2021 (811 m³/s)21
Figure 41.	Longnose Dace (34 mm) caught at PCR-OCEF02 on October 25, 2021 (823 m ³ /s),21



1. SOUTH SIDE CHANNEL SPUR EXTENSION

Figure 1. Looking downstream at PCR-OCES05 on August 6, 2021 (762 m³/s).



Figure 2. Looking downstream at PCR-OCES06 on August 5, 2021 (748 m³/s).





Figure 3. Looking at minnow trap set at PCR-OCMT10 on August 4, 2021 (747 m³/s).




Figure 4. Looking at minnow trap set at PCR-OCMT11 on August 4, 2021 (747 m³/s).





Figure 5. Looking at minnow trap set at PCR-OCMT16 on August 4, 2021 (747 m³/s).



Figure 6. Looking at PCR-OCMT19 on August 4, 2021 (747 m³/s).





2. EAST SIDE CHANNEL

Figure 7. Looking downstream at PCR-OCES07 on August 5, 2021 (748 m³/s).



Figure 8. Looking downstream at PCR-OCES08 on August 5, 2021 (748 m³/s).





Figure 9. Looking upstream at PCR-OCEF03 on August 5, 2021 (748 m³/s).




Figure 10. Looking at minnow trap set at PCR-OCMT03 on August 4, 2021 (747 m³/s).





Figure 11. Looking at minnow trap set at PCR-OCMT04 on August 4, 2021 (747 m³/s).



Figure 12. Looking at hoop trap set at PCR-OCHT03 on August 5, 2021 (748 m³/s).





3. WEST SIDE CHANNEL

Figure 13. Looking downstream at PCR-OCES12 on August 4, 2021 (747 m³/s).



Figure 14. Looking upstream top of PCR-OCES13 on August 4, 2021 (747 m³/s).





Figure 15. Looking downstream at PCR-OCEF02 on October 25, 2021 (823 m³/s).



Figure 16. Looking downstream at PCR-OCEF04 on October 26, 2021 (811 m³/s).






Figure 17. Looking at minnow trap set at PCR-OCMT01 on October 25, 2021 (823 m³/s).



Figure 18. Looking at minnow trap set at PCR-OCMT02 on August 4, 2021 (747 m³/s).





Figure 19. Looking at minnow trap set at PCR-OCMT05 on August 4, 2021 (747 m³/s).



Figure 20. Looking at PCR-OCMT08 on August 4, 2021 (747 m³/s).





Figure 21. Looking at PCR-OCMT09 on August 4, 2021 (747 m³/s).



Figure 22. Looking at hoop trap set at PCR-OCHT02 on August 4, 2021 (747 m³/s).





4. BACKWATER CHANNEL

Figure 23. Looking downstream at PCR-OCES03 on August 4, 2021 (747 m³/s).



Figure 24. Looking downstream at PCR-OCES04 on August 4, 2021 (747 m³/s).





Figure 25. Looking at PCR-OCMT12 on October 25, 2021 (823 m³/s).



Figure 26. Looking at PCR-OCMT13 on October 25, 2021 (823 m³/s).



Figure 27. Looking at PCR-OCMT14 on October 25, 2021 (823 m³/s).



Figure 28. Looking at PCR-OCMT15 on October 25, 2021 (823 m³/s).



5. SOUTH SIDE CHANNEL

Figure 29. Looking downstream at PCR-OCES01 on August 4, 2021 (747 m³/s).



Figure 30. Looking downstream at PCR-OCES09 on August 4, 2021 (747 m³/s).





Figure 31. Looking downstream at PCR-OCES10 on August 4, 2021 (747 m³/s).



Figure 32. Looking downstream at PCR-OCES11 on August 4, 2021 (747 m³/s).





Figure 33. Looking at gill net set at PCR-OCGN0501 on October 26, 2021 (811 m³/s).





6. FISH SPECIES CAUGHT

Figure 34. Burbot (132 mm) caught at PCR-OCEF06 on October 25, 2021 (823 m³/s).



Figure 35. Burbot (146 mm) caught at PCR-OCEF06 on August 5, 2021 (748 m³/s).





Figure 36. Yellow Perch (125 mm) caught at PCR-OCES04 on August 4, 2021 (747 m³/s).



Figure 37. Northern Pike (72 mm) caught at PCR-OCEF06 on August 5, 2021 (748 m³/s).





Figure 38. Lake Chub (59 mm) caught at PCR-OCEF02 on October 25, 2021 (823 m³/s).



Figure 39. Largescale Sucker (399 mm) caught at PCR-OCES10 on August 5, 2021 (748 m³/s).



Figure 40. Longnose Sucker (43 mm) caught at PCR-BS03 on October 26, 2021 (811 m³/s).



Figure 41. Longnose Dace (34 mm) caught at PCR-OCEF02 on October 25, 2021 (823 m³/s).



Appendix B. Physical Habitat Transect Photographs



TABLE OF CONTENTS

LIS	ST OF FIGURES	I
1.	SOUTH SIDE CHANNEL SPUR EXTENSION	1
2.	EAST SIDE CHANNEL	12
3.	WEST SIDE CHANNEL	24
4.	MAIN CHANNEL BAR	38
5.	BACKWATER CHANNEL	43



LIST OF FIGURES

Figure 1.	Looking upstream at transect GMS02.	1
Figure 2.	Looking downstream at transect GMS02.	2
Figure 3.	Looking RL-RR at transect GMS02.	3
Figure 4.	Looking RR-RL at transect GMS02.	4
Figure 5.	Looking upstream at transect GMS03.	5
Figure 6.	Looking downstream at transect GMS03.	6
Figure 7.	Looking RL-RR at transect GMS03.	7
Figure 8.	Looking RR-RL at transect GMS03.	8
Figure 9.	Looking upstream at transect GMS04.	9
Figure 10.	Looking downstream at transect GMS04.	10
Figure 11.	Looking RL-RR at transect GMS04.	10
Figure 12.	Looking RR-RL at transect GMS04.	11
Figure 13.	Looking upstream at transect GME01.	12
Figure 14.	Looking downstream at transect GME01.	13
Figure 15.	Looking RL-RR at transect GME01.	14
Figure 16.	Looking RR-RL at transect GME01.	15
Figure 17.	Looking upstream at transect GME02.	16
Figure 18.	Looking downstream at transect GME02.	17
Figure 19.	Looking RL-RR at transect GME02.	18
Figure 20.	Looking RR-RL at transect GME02.	19
Figure 21.	Looking upstream at transect GME03.	20
Figure 22.	Looking downstream at transect GME03.	21
Figure 23.	Looking RL-RR at transect GME03.	22
Figure 24.	Looking RR-RL at transect GME03.	23
Figure 25.	Looking upstream at transect GMW01.	24
Figure 26.	Looking downstream at transect GMW01	25
Figure 27.	Looking RL-RR at transect GMW01.	26
Figure 28.	Looking RR-RL at transect GMW01	27

Figure 29.	Looking upstream at transect GMW02.	28
Figure 30.	Looking downstream at transect GMW02	29
Figure 31.	Looking RL-RR at transect GMW02.	30
Figure 32.	Looking RR-RL at transect GMW02.	31
Figure 33.	Looking upstream at transect GMW05.	32
Figure 34.	Looking downstream at transect GMW05.	33
Figure 35.	Looking RL-RR at transect GMW05.	34
Figure 36.	Looking RR-RL at transect GMW05.	35
Figure 37.	Looking upstream at transect GMW08.	36
Figure 38.	Looking downstream at transect GMW08.	36
Figure 39.	Looking RL-RR at transect GMW08.	37
Figure 40.	Looking upstream at transect GMP02.	38
Figure 41.	Looking downstream at transect GMP02.	39
Figure 42.	Looking RR-RL at transect GMP02.	40
Figure 43.	Looking upstream at transect GMP04.	41
Figure 44.	Looking RR-RL at transect GMP04.	42
Figure 45.	Looking upstream at transect GMB02	43
Figure 46.	Looking downstream at transect GMB02	44
Figure 47.	Looking RL-RR at transect GMB02.	45
Figure 48.	Looking RR-RL at transect GMB02.	46
Figure 49.	Looking upstream at transect GMB03	47
Figure 50.	Looking downstream at transect GMB03.	48
Figure 51.	Looking RL-RR at transect GMB03.	49
Figure 52.	Looking RR-RL at transect GMB03.	50
Figure 53.	Looking upstream at transect GMB05	51
Figure 54.	Looking downstream at transect GMB05.	52
Figure 55.	Looking RL-RR at transect GMB05.	53
Figure 56.	Looking RR-RL at transect GMB05.	54



1. SOUTH SIDE CHANNEL SPUR EXTENSION

Figure 1. Looking upstream at transect GMS02.

a) August 5, 2021 (743 m³/s).



b) October 2, 2021 (883 m³/s).





Figure 2. Looking downstream at transect GMS02.

a) August 5, 2021 (743 m³/s).





Figure 3. Looking RL-RR at transect GMS02.





Figure 4. Looking RR-RL at transect GMS02.







Figure 5. Looking upstream at transect GMS03.

a) August 5, 2021 (743 m³/s).







Figure 6. Looking downstream at transect GMS03.







Figure 7. Looking RL-RR at transect GMS03.



b) October 2, 2021 (893 m³/s).



Figure 8. Looking RR-RL at transect GMS03.



b) October 2, 2021 (893 m³/s).





Figure 9. Looking upstream at transect GMS04.



b) October 2, 2021 (916 m³/s).



Figure 10. Looking downstream at transect GMS04.

a) August 5, 2021 (743 m^3/s).



Figure 11. Looking RL-RR at transect GMS04.

a) August 5, 2021 (743 m³/s).





Figure 12. Looking RR-RL at transect GMS04.





2. EAST SIDE CHANNEL

Figure 13. Looking upstream at transect GME01.

a) August 6, 2021 (743 m³/s).







Figure 14. Looking downstream at transect GME01.







Figure 15. Looking RL-RR at transect GME01.







Figure 16. Looking RR-RL at transect GME01.



Figure 17. Looking upstream at transect GME02.







Figure 18. Looking downstream at transect GME02.





Figure 19. Looking RL-RR at transect GME02.





Figure 20. Looking RR-RL at transect GME02.



Figure 21. Looking upstream at transect GME03.





Figure 22. Looking downstream at transect GME03.





Figure 23. Looking RL-RR at transect GME03.





Figure 24. Looking RR-RL at transect GME03.







3. WEST SIDE CHANNEL

Figure 25. Looking upstream at transect GMW01.

a) August 6, 2021 (743 m^3/s).





Figure 26. Looking downstream at transect GMW01.





Figure 27. Looking RL-RR at transect GMW01.





Figure 28. Looking RR-RL at transect GMW01.





Figure 29. Looking upstream at transect GMW02.





Figure 30. Looking downstream at transect GMW02.

a) August 6, 2021 (743 m³/s).







Figure 31. Looking RL-RR at transect GMW02.





Figure 32. Looking RR-RL at transect GMW02.







Figure 33. Looking upstream at transect GMW05.

a) August 6, 2021 (743 m³/s).





Figure 34. Looking downstream at transect GMW05.





Figure 35. Looking RL-RR at transect GMW05.



Figure 36. Looking RR-RL at transect GMW05.





Figure 37. Looking upstream at transect GMW08.

a) October 2, 2021.



Figure 38. Looking downstream at transect GMW08.







Figure 39. Looking RL-RR at transect GMW08.



4. MAIN CHANNEL BAR

Figure 40. Looking upstream at transect GMP02.

a) August 6, 2021 (743 m³/s).







Figure 41. Looking downstream at transect GMP02.





Figure 42. Looking RR-RL at transect GMP02.

a) August 6, 2021 (743 m³/s).





Figure 43. Looking upstream at transect GMP04.

a) August 6, 2021 (743 m³/s).







Figure 44. Looking RR-RL at transect GMP04.

a) August 6, 2021 (743 m³/s).







5. BACKWATER CHANNEL

Figure 45. Looking upstream at transect GMB02.

a) August 4, 2021 (743 m³/s).







Figure 46. Looking downstream at transect GMB02.





Figure 47. Looking RL-RR at transect GMB02.







Figure 48. Looking RR-RL at transect GMB02.





Figure 49. Looking upstream at transect GMB03.





Figure 50. Looking downstream at transect GMB03.





Figure 51. Looking RL-RR at transect GMB03.



b) October 2, 2021 (943 m³/s).



Figure 52. Looking RR-RL at transect GMB03.





Figure 53. Looking upstream at transect GMB05.

a) August 4, 2021 (743 m³/s).



b) October 2, 2021 (934 m³/s).



Figure 54. Looking downstream at transect GMB05.



b) October 2, 2021 (934 m³/s).



Figure 55. Looking RL-RR at transect GMB05.





Figure 56. Looking RR-RL at transect GMB05.



b) October 2, 2021 (934 m³/s).







TABLE OF CONTENTS

LIST	OF FIGURES	
1.	SOUTH SIDE CHANNEL SPUR EXTENSION	. 1
	EAST SIDE CHANNEL	
	WEST SIDE CHANNEL	
	RACKWATER CHANNEL	



LIST OF FIGURES

Figure 1.	Looking river right to river left on September 5, 2021 (450 m ³ /s)1
Figure 2.	Representative substrate on the right bank in the downstream section on September 5, 2021 (450 m³/s)1
Figure 3.	Looking river right to river left midway up the channel on September 5, 2021 (450 m³/s).
Figure 4.	Looking upstream at the channel on September 5, 2021 (450 m ³ /s)2
Figure 5.	Looking downstream at the channel on September 5, 2021 (450 m ³ /s)3
Figure 6.	Representative substrate on river right bank looking downstream on September 5, 2021 (450 m³/s)
Figure 7.	Representative underwater substrate on September 5, 2021 (450 m³/s)4
Figure 8.	Looking downstream at large woody debris structures and isolated pools in the mid- section of the channel on September 5, 2021 (450 m ³ /s)
Figure 9.	Representative substrate from river right bank to river left bank at the mid-section of the channel on September 5, 2021 (450 m ³ /s)
Figure 10.	Representative substrate on the river right bank in the upper-section of the channel on September 5, 2021 (450 m³/s)
Figure 11.	Looking downstream in the mid-section of the channel on September 5, 2021 (450 m ³ /s)
Figure 12.	Looking upstream from mid-channel at the upper section of the channel on September 5, 2021 (450 m ³ /s)
Figure 13.	Looking downstream from river right at the upper section of the channel on September 5, 2021 (450 m³/s)
Figure 14.	Large woody debris looking river right to river left in the upper section where the Peace River flows into the channel on September 5, 2021 (450 m ³ /s)8
Figure 15.	Representative underwater substrate on September 5, 2021 (450 m³/s)8
Figure 16.	Large woody debris on both banks in the upper section of the channel on September 5, 2021 (450 m ³ /s)9
Figure 17.	Representative substrate looking upstream in the upper section of the channel on September 5, 2021 (450 m³/s)9
Figure 18.	Representative substrate and large woody debris on the river left bank looking upstream in the middle section of the channel on September 5, 2021 (450 m ³ /s)10



Figure 19.	Looking downstream towards the Main Channel in the lower section of the channel on September 5, 2021 (450 m ³ /s)
Figure 20.	Looking downstream at large woody debris in the lower channel near the confluence with Main Channel on September 5, 2021 (450 m ³ /s)
Figure 21.	Representative underwater substrate on September 5, 2021 (450 m ³ /s)11
Figure 22.	Recent bank erosion and aggradation on river right forming an isolated pool at the downstream end of the West Side Channel on September 6, 2021 (discharge of approximately 450 m³/s).
Figure 23.	Representative substrate on the north bank in the western end of the channel on September 5, 2021 (450 m³/s)
Figure 24.	Representative substrate on the north bank in the western end of the channel on September 5, 2021 (450 m³/s)
Figure 25.	Looking from the north bank to the south bank at the western end of the channel on September 5, 2021 (450 m ³ /s)14
Figure 26.	Looking east along the channel on September 5, 2021 (450 m ³ /s)14
Figure 27.	Looking from the north bank to south bank in the western end of the channel on September 5, 2021 (450 m ³ /s)
Figure 28.	Looking from the north bank to south bank in the western end of the channel on September 5, 2021 (450 m ³ /s)
Figure 29.	Representative substrate of the south bank in the western end of the channel on September 5, 2021 (450 m³/s)
Figure 30.	Representative substrate of the western end of the channel on September 5, 2021 (450 m³/s)
Figure 31.	Looking east in the western end of the channel on September 5, 2021 (450 m ³ /s)17
Figure 32.	Looking east at the Main channel on September 5, 2021 (450 m ³ /s)17
Figure 33.	Dewatering and fine sediment aggradation at the confluence of the Backwater and South Side Channels on September 6, 2021 (discharge of approximately 450 m ³ /s)18



1. SOUTH SIDE CHANNEL SPUR EXTENSION

Figure 1. Looking river right to river left on September 5, 2021 (450 m³/s).



Figure 2. Representative substrate on the right bank in the downstream section on September 5, 2021 (450 m³/s).





Figure 3. Looking river right to river left midway up the channel on September 5, 2021 $(450 \text{ m}^3/\text{s})$.



Figure 4. Looking upstream at the channel on September 5, 2021 (450 m³/s).





Figure 5. Looking downstream at the channel on September 5, 2021 (450 m³/s).



Figure 6. Representative substrate on river right bank looking downstream on September 5, 2021 (450 m³/s).





Figure 7. Representative underwater substrate on September 5, 2021 (450 m³/s).



2. EAST SIDE CHANNEL

Figure 8. Looking downstream at large woody debris structures and isolated pools in the mid-section of the channel on September 5, 2021 (450 m³/s).



Figure 9. Representative substrate from river right bank to river left bank at the mid-section of the channel on September 5, 2021 (450 m³/s).





Figure 10. Representative substrate on the river right bank in the upper-section of the channel on September 5, 2021 (450 m³/s).



Figure 11. Looking downstream in the mid-section of the channel on September 5, 2021 $(450 \text{ m}^3/\text{s})$.





Figure 12. Looking upstream from mid-channel at the upper section of the channel on September 5, 2021 (450 m³/s).



Figure 13. Looking downstream from river right at the upper section of the channel on September 5, 2021 (450 m³/s).





Figure 14. Large woody debris looking river right to river left in the upper section where the Peace River flows into the channel on September 5, 2021 (450 m³/s).



Figure 15. Representative underwater substrate on September 5, 2021 (450 m³/s).



3. WEST SIDE CHANNEL

Figure 16. Large woody debris on both banks in the upper section of the channel on September 5, 2021 (450 m³/s).



Figure 17. Representative substrate looking upstream in the upper section of the channel on September 5, 2021 (450 m³/s).





Figure 18. Representative substrate and large woody debris on the river left bank looking upstream in the middle section of the channel on September 5, 2021 (450 m³/s).



Figure 19. Looking downstream towards the Main Channel in the lower section of the channel on September 5, 2021 (450 m³/s).





Figure 20. Looking downstream at large woody debris in the lower channel near the confluence with Main Channel on September 5, 2021 (450 m³/s).



Figure 21. Representative underwater substrate on September 5, 2021 (450 m³/s).



Figure 22. Recent bank erosion and aggradation on river right forming an isolated pool at the downstream end of the West Side Channel on September 6, 2021 (discharge of approximately 450 m³/s).





4. BACKWATER CHANNEL

Figure 23. Representative substrate on the north bank in the western end of the channel on September 5, 2021 (450 m³/s).



Figure 24. Representative substrate on the north bank in the western end of the channel on September 5, 2021 (450 m³/s).





Figure 25. Looking from the north bank to the south bank at the western end of the channel on September 5, 2021 (450 m³/s).



Figure 26. Looking east along the channel on September 5, 2021 (450 m³/s).





Figure 27. Looking from the north bank to south bank in the western end of the channel on September 5, 2021 (450 m³/s).



Figure 28. Looking from the north bank to south bank in the western end of the channel on September 5, 2021 (450 m³/s).





Figure 29. Representative substrate of the south bank in the western end of the channel on September 5, 2021 (450 m³/s).



Figure 30. Representative substrate of the western end of the channel on September 5, 2021 (450 m³/s).





Figure 31. Looking east in the western end of the channel on September 5, 2021 (450 m³/s).



Figure 32. Looking east at the Main channel on September 5, 2021 (450 m³/s).



Figure 33. Dewatering and fine sediment aggradation at the confluence of the Backwater and South Side Channels on September 6, 2021 (discharge of approximately 450 m³/s).





Appendix D. General Fish Data



LIST OF TABLES

Table 1.	Summary of site conditions and sampling effort from minnow trap and hoop trap sampling in the Peace River in August - October 2021
Table 2.	Summary of site conditions and sampling effort from beach seine sampling in the Peace River in September and October 2021
Table 3.	Summary of site conditions and sampling effort from gillnet sampling in the Peace River in August - October 2021
Table 4.	Summary of fish capture from minnow trap and hoop trap sampling in the Peace River in August - October 2021
Table 5.	Summary of fish capture from beach seine sampling in the Peace River in October 2021.
Table 6.	Summary of fish capture from gill net sampling in the Peace River in August - October 20214
Table 7.	Summary of fish capture from small boat electrofishing sampling in the Peace River in August - October 2021
Table 8.	Summary of fish capture from backpack electrofishing sampling in the Peace River in August – October 2021
Table 9.	Summary of fish capture from large boat electrofishing sampling in the Peace River in August - October 202111
Table 10.	Summary of fish capture data, morphometric measurements and tagging information of all fish captured during sampling in 2021



Table 1. Summary of site conditions and sampling effort from minnow trap and hoop trap sampling in the Peace River in August - October 2021.

Channel	Site ¹	Date Set	Time Set (hh:mm)	Date Pulled	Pulled (hh:mm)	Discharge (m ³ /s)	Depth (m)	Effort (Hours)
Backwater Channel	PCR-OCMT12	4-Aug-2021	10:16	5-Aug-2021	9:59	748	2	22.73
		25-Oct-2021	15:37	26-Oct-2021	12:38	823	1	21.02
	PCR-OCMT13	4-Aug-2021	10:19	5-Aug-2021	10:05	748	1.5	22.67
			15:15	26-Oct-2021	12:26	823	0.6	21.18
	PCR-OCMT14	4-Aug-2021	10:57	5-Aug-2021	10:40	748	1.5	23.02
			15:00	26-Oct-2021	12:18	823	1	21.3
							Channel Total	131.92
East Side Channel	PCR-OCHT03	4-Aug-2021	10:10	5-Aug-2021	14:45	748	0.6	23.17
	PCR-OCHT06	4-Aug-2021	9:43	5-Aug-2021	14:32	748	1.6	22.6
	PCR-OCMT03	4-Aug-2021	15:32	5-Aug-2021	14:58	748	0.5	23.43
			13:52	26-Oct-2021	12:44	823	n/c	22.87
	PCR-OCMT04	4-Aug-2021	15:30	5-Aug-2021	14:43	748	0.65	23.22
			13:49	26-Oct-2021	12:40	823	n/c	22.85
							Channel Total	138.14
South Side Channel Spur Extension	PCR-OCMT06	25-Oct-2021	14:14	26-Oct-2021	12:12	823	n/c	21.97
The state of the s	PCR-OCMT10	4-Aug-2021	14:42	5-Aug-2021	11:30	748	0.85	20.8
			14:19	26-Oct-2021	12:17	823	n/c	21.97
	PCR-OCMT11	4-Aug-2021	14:28	5-Aug-2021	11:41	748	0.75	21.22
			14:19	26-Oct-2021	12:21	823	n/c	22.03
	PCR-OCMT16	4-Aug-2021	13:57	5-Aug-2021	11:57	748	1.1	22
			14:28	26-Oct-2021	12:27		n/c	21.98
	PCR-OCMT17	4-Aug-2021	14:16	5-Aug-2021			0.85	21.5
			14:24	26-Oct-2021	12:24	823	n/c	22
	PCR-OCMT18	25-Oct-2021	14:41	26-Oct-2021	12:10		n/c	21.48
	PCR-OCMT19	4-Aug-2021	16:08	5-Aug-2021			1	21.88
			14:06	26-Oct-2021	12:07	823		22.02
								260.85
West Side Channel	PCR-OCHT02	4-Aug-2021	9:39	5-Aug-2021			1 1.5 0.6 1.5 0.6 1.5 1 Channel Total 0.6 1.6 0.5 n/c 0.65 n/c Channel Total n/c 0.85 n/c 0.75 n/c 1.1 n/c 0.85 n/c 1.1 n/c 0.85 n/c 1.2 1.2 1.2 1.2 1.5	23.05
	PCR-OCMT01	4-Aug-2021	16:07	5-Aug-2021	21 12:38 823 1 21 10:05 748 1.5 21 12:26 823 0.6 21 10:40 748 1.5 21 12:18 823 1 Channel Total 21 14:45 748 0.6 21 14:58 748 0.5 21 12:44 823 n/c 21 12:40 823 n/c 21 12:40 823 n/c 21 12:40 823 n/c 21 12:40 823 n/c 21 12:12 823 n/c 21 12:12 823 n/c 21 12:12 823 n/c 21 12:17 823 n/c 21 12:17 823 n/c 21 12:21 823 n/c 21 12:27 823 n/c	22.38		
			13:10	26-Oct-2021				22.03
	PCR-OCMT02	4-Aug-2021		5-Aug-2021				22.82
			13:00	26-Oct-2021				22.37
	PCR-OCMT05	4-Aug-2021	11:03	5-Aug-2021	10:49		0.5	22.93
	_	4-Aug-2021		5-Aug-2021				22.92
		25-Oct-2021	14:42	26-Oct-2021				21.27
	PCR-OCMT08	4-Aug-2021	14:10	5-Aug-2021	11:29			22.1
		4-Aug-2021		5-Aug-2021				22.02
		25-Oct-2021	13:30	26-Oct-2021				21.57
	PCR-OCMT09	4-Aug-2021	14:04	5-Aug-2021				22.72
			13:21	26-Oct-2021				21.63
	PCR-OCMT15	25-Oct-2021	16:02	26-Oct-2021	13:00	823		20.97
								310.78
							Grand-Total	841.7

¹ Sites ending in "MT" refers to minnow traps, "HT" refers to hoop traps.



Table 2. Summary of site conditions and sampling effort from beach seine sampling in the Peace River in September and October 2021.

Channel	Site	Date	Average Daily Discharge (m³/s)	Water Temp. (°C)	Estimated Visibility (m)	Haul #	Time In (hh:mm)	Time Out (hh:mm)	Site Length (m)	Site Area (m²)
East Side Channel	PCR-BS03	26-Oct-2021	812	n/c	n/c	1	11:18	11:19	12	n/c
				n/c	n/c	2	11:26	11:27	12	n/c
				n/c	n/c	3	11:33	11:34	12	n/c
								Channel Total	36	n/c
South Side Channel	PCR-BS01	26-Sep-2021	1,012	12.1	1.3	1	9:39	9:41	25	100
				12.1	1.2	2	9:35	9:36	25	100
				12.1	1.4	3	9:43	9:46	25	100
	PCR-BS03	26-Sep-2021	1,012	12.0	1.3	1	14:10	14:11	25	100
				12.0	1.2	2	14:15	14:17	25	100
				12.0	1.2	3	14:04	14:05	25	100
	PCR-BS0504	26-Sep-2021	1,012	12.1	1.2	1	10:10	10:12	25	100
				12.1	1.2	2	10:16	10:17	25	100
				12.1	1.4	3	10:19	10:21	25	100
	PCR-BS503	26-Sep-2021	1,012	12.0	1.2	1	16:04	16:05	25	100
				12.0	1.2	2	16:07	16:08	25	100
				12.0	1.2	3	16:08	16:09	25	100
								Channel Total	372	1200
South Side Channel Spur Extension	PCR-BS02	26-Sep-2021	1,012	12.1	1.0	1	10:57	11:02	25	100
				12.1	1.0	2	11:03	11:05	25	100
				12.1	1.0	3	11:11	11:12	25	100
								Channel Total	75	300
					•			Grand Total	483	1,500



Table 3. Summary of site conditions and sampling effort from gillnet sampling in the Peace River in August - October 2021.

Channel	Site	Daily Average	Date	Effort
		Discharge (m ³ /s)		(Hours) ¹
South Side Channel	PCR-GN0501	812	26-Oct-2021	2.0
		1,012	26-Sep-2021	2.3
	PCR-OCGN01	812	26-Oct-2021	2.1
			Total	6.5

¹All gillnet sets were conducted with a net composed of 38 mm, 64 mm, and 89 mm panels

Table 4. Summary of fish capture from minnow trap and hoop trap sampling in the Peace River in August - October 2021.

Channel	Site	Method ¹	Date	Species	Number Captured
South Side Channel Spur Extension	PCR-OCMT06	МТ	25-Oct-2021	Longnose Sucker	1
	PCR-OCMT10	МТ	25-Oct-2021	Large Scale Sucker	1
				Longnose Sucker	1
				Channel Total	3
West Side Channel	PCR-OCMT08	МТ	4-Aug-2021	Longnose Sucker	1
				Channel Total	1
				Grand Total	4

 $^{^{1}}$ MT = Minnow Trap



Table 5. Summary of fish capture from beach seine sampling in the Peace River in October 2021.

East Side Channel PCR-BS03 26-Oct-2021 Longnose Dace Longnose Sucker Slimy Sculpin Channel Total South Side Channel PCR-BS03 26-Sep-2021 Longnose Dace Redside Shiner Slimy Sculpin Sucker spp. Unknown PCR-BS0504 26-Sep-2021 Redside Shiner PCR-BS503 26-Sep-2021 Redside Shiner Channel Total South Side Channel Spur Extension PCR-BS02 26-Sep-2021 Longnose Dace Northern Pikeminnow	umber	Common Name	Date	Site	Channel
Longnose Sucker Slimy Sculpin Channel Total South Side Channel PCR-BS03 26-Sep-2021 Longnose Dace Redside Shiner Slimy Sculpin Sucker spp. Unknown PCR-BS0504 26-Sep-2021 Redside Shiner PCR-BS503 26-Sep-2021 Redside Shiner Channel Total South Side Channel Spur Extension PCR-BS02 26-Sep-2021 Longnose Dace Northern Pikeminnow Redside Shiner	ptured				
Slimy Sculpin Channel Total South Side Channel PCR-BS03 26-Sep-2021 Longnose Dace Redside Shiner Slimy Sculpin Sucker spp. Unknown PCR-BS0504 PCR-BS0504 PCR-BS503 26-Sep-2021 Redside Shiner Channel Total South Side Channel Spur Extension PCR-BS02 26-Sep-2021 Longnose Dace Northern Pikeminnow Redside Shiner	1	Longnose Dace	26-Oct-2021	PCR-BS03	East Side Channel
South Side Channel PCR-BS03 26-Sep-2021 Longnose Dace Redside Shiner Slimy Sculpin Sucker spp. Unknown PCR-BS0504 26-Sep-2021 Redside Shiner PCR-BS503 26-Sep-2021 Redside Shiner Channel Total South Side Channel Spur Extension PCR-BS02 26-Sep-2021 Longnose Dace Northern Pikeminnow Redside Shiner	2	Longnose Sucker			
South Side Channel PCR-BS03 26-Sep-2021 Longnose Dace Redside Shiner Slimy Sculpin Sucker spp. Unknown PCR-BS0504 26-Sep-2021 Redside Shiner PCR-BS503 26-Sep-2021 Redside Shiner Channel Total South Side Channel Spur Extension PCR-BS02 26-Sep-2021 Longnose Dace Northern Pikeminnow Redside Shiner	1	Slimy Sculpin			
Redside Shiner Slimy Sculpin Sucker spp. Unknown PCR-BS0504 26-Sep-2021 Redside Shiner PCR-BS503 26-Sep-2021 Redside Shiner Channel Total South Side Channel Spur Extension PCR-BS02 26-Sep-2021 Longnose Dace Northern Pikeminnow Redside Shiner	4	Channel Total			
Slimy Sculpin Sucker spp. Unknown PCR-BS0504 26-Sep-2021 Redside Shiner PCR-BS503 26-Sep-2021 Redside Shiner Channel Total South Side Channel Spur Extension PCR-BS02 26-Sep-2021 Longnose Dace Northern Pikeminnow Redside Shiner	20	Longnose Dace	26-Sep-2021	PCR-BS03	South Side Channel
Sucker spp. Unknown PCR-BS0504 26-Sep-2021 Redside Shiner PCR-BS503 26-Sep-2021 Redside Shiner Channel Total South Side Channel Spur Extension PCR-BS02 26-Sep-2021 Longnose Dace Northern Pikeminnow Redside Shiner	11	Redside Shiner			
Unknown PCR-BS0504 26-Sep-2021 Redside Shiner PCR-BS503 26-Sep-2021 Redside Shiner Channel Total South Side Channel Spur Extension PCR-BS02 26-Sep-2021 Longnose Dace Northern Pikeminnow Redside Shiner	1	Slimy Sculpin			
PCR-BS0504 26-Sep-2021 Redside Shiner PCR-BS503 26-Sep-2021 Redside Shiner Channel Total South Side Channel Spur Extension PCR-BS02 26-Sep-2021 Longnose Dace Northern Pikeminnow Redside Shiner	49	Sucker spp.			
PCR-BS503 26-Sep-2021 Redside Shiner Channel Total South Side Channel Spur Extension PCR-BS02 26-Sep-2021 Longnose Dace Northern Pikeminnow Redside Shiner	32	Unknown			
South Side Channel Spur Extension PCR-BS02 26-Sep-2021 Longnose Dace Northern Pikeminnow Redside Shiner	1	Redside Shiner	26-Sep-2021	PCR-BS0504	
South Side Channel Spur Extension PCR-BS02 26-Sep-2021 Longnose Dace Northern Pikeminnow Redside Shiner	1	Redside Shiner	26-Sep-2021	PCR-BS503	
Northern Pikeminnow Redside Shiner	115	Channel Total			
Redside Shiner	1	Longnose Dace	26-Sep-2021	PCR-BS02	South Side Channel Spur Extension
	1	Northern Pikeminnow			
Spottail Shiner	136	Redside Shiner			
	1	Spottail Shiner			
Sucker spp.	149	Sucker spp.			
White Sucker	1	White Sucker			
Cyprinid spp.	2	Cyprinid spp.			
Unknown	177	Unknown			
Channel Total	468	Channel Total	·		<u> </u>
Grand Total	587	Grand Total			

Table 6. Summary of fish capture from gill net sampling in the Peace River in August - October 2021.

Channel	Site	Date	Species	Size Class	Number
				(mm)	Captured
East Side Channel	PCR-GN0501	26-Sep-2021	Large Scale Sucker	≥300	4
			Longnose Sucker	≥300	14
			Northern Pike	≥300	4
	_		White Sucker	≥300	1
		26-Oct-2021	Longnose Sucker	≥300	3
	_		Mountain Whitefish	200-299	1
				Channel Total	27
South Side Channel	PCR-OCGN01	26-Oct-2021	Mountain Whitefish	200-299	1
	_		White Sucker	200-299	1
			·	Channel Total	2
				Grand Total	29



Table 7. Summary of fish capture from small boat electrofishing sampling in the Peace River in August - October 2021.

Channel	Site	Date	Species	Size Class (mm)	Number
					Captured
Backwater Channel	PCR-OCES03	4-Aug-2021	Walleye	≥300	3
			White Sucker	≥300	2
			Yellow Perch	≤150	1
				Site Total	6
	PCR-OCES04	4-Aug-2021	Northern Pike	≥300	1
			Walleye	≥300	1
			White Sucker	≥300	2
			Yellow Perch	≤150	3
		31-Oct-2021	Burbot	151-199	1
			Mountain Whitefish	≥300	2
			Mountain Whitefish	200-299	1
				Site Total	11
	PCR-SB07	4-Aug-2021	Longnose Sucker	≥300	1
			Northern Pike	≥300	2
			Walleye	≥300	3
			White Sucker	≥300	1
			White Sucker	200-299	1
			Yellow Perch	≤150	1
		26-Sep-2021	Longnose Sucker	≤150	1
			Longnose Sucker	≥300	3
			Mountain Whitefish	≥300	1
			Mountain Whitefish	200-299	5
			Northern Pike	≥300	1
			Northern Pikeminnow	≤150	1
			White Sucker	≤150	1
			White Sucker	≥300	1
				Site Total	23
				Area Total	40



Table 7. Continued (2 of 5).

Channel	Site	Date	Species	Size Class (mm)	Number Captured
East Side Channel	PCR-OCES07	5-Aug-2021	Mountain Whitefish	≥300	7
	- 0.43.5		Mountain Whitefish	200-299	3
		31-Oct-2021	Longnose Sucker		2
			Mountain Whitefish		1
			Mountain Whitefish	200-299	2
			Redside Shiner	≤150	2
			Slimy Sculpin	≤150	1
				Site Total	18
	PCR-OCES08	5-Aug-2021	Longnose Sucker	151-199	1
			Mountain Whitefish	≤150	1
			Mountain Whitefish	≥300	5
			Mountain Whitefish	200-299	3
		31-Oct-2021	Longnose Sucker	≤150	5
			Mountain Whitefish	200-299	5
			Redside Shiner	≤150	9
			Slimy Sculpin	≤150	2
			Troutperch	≤150	1
				Site Total	32
				Area Total	50

Table 7. Continued (3 of 5).

Area	Site	Date	Species	Size Class (mm)	Number
					Captured
South Side Channel	PCR-OCES01	5-Aug-2021	White Sucker	200-299	1
		31-Oct-2021	White Sucker	200-299	1
				Site Total	2
	PCR-OCES09	5-Aug-2021	White Sucker	≥300	1
			Bull Trout	≥300	1
			Large Scale Sucker	≥300	1
			Longnose Sucker	≥300	1
			Longnose Sucker	200-299	2
			Mountain Whitefish	≤150	2
			Redside Shiner	≤150	1
			Walleye	≥300	1
			White Sucker	≥300	4
				Site Total	14
	PCR-OCES11	4-Aug-2021	Burbot	≤150	1
			Kokanee	≤150	1
			Mountain Whitefish	≥300	3
			Mountain Whitefish	200-299	5
				Site Total	10
				Area Total	26



Table 7. Continued (4 of 5).

Channel	Site	Date	Species	Size Class (mm)	Number Captured
South Side Channel Spur Extension	PCR-OCES05	5-Aug-2021	Longnose Sucker	≥300	2
			Longnose Sucker	200-299	1
			Mountain Whitefish	≥300	5
			Mountain Whitefish	200-299	3
			White Sucker	≥300	5
			White Sucker	200-299	1
	_		White Sucker	n/c	1
	_	31-Oct-2021	Longnose Sucker	≤150	5
			Mountain Whitefish	200-299	1
			Redside Shiner	≤150	6
			White Sucker	≤150	1
				Site Total	31
	PCR-OCES06	5-Aug-2021	Longnose Sucker	≥300	3
			Mountain Whitefish	≥300	12
			Mountain Whitefish	200-299	5
			White Sucker	≥300	3
	_		White Sucker	200-299	2
		31-Oct-2021	Lake Chub	≤150	1
			Large Scale Sucker	≤150	3
			Mountain Whitefish	≥300	1
			Mountain Whitefish	200-299	1
			Redside Shiner	≤150	19
			Spottail Shiner	≤150	2
	·		·	Site Total	52
·				Area Total	83



Table 7. Continued (5 of 5).

Channel	Site	Date	Species	Size Class (mm)	Number Captured
West Side Channel	PCR-OCES12	5-Aug-2021	Large Scale Sucker	≥300	1
			Longnose Sucker	200-299	1
			Mountain Whitefish	≤150	2
			Mountain Whitefish	≥300	5
			Mountain Whitefish	200-299	5
			Redside Shiner	≤150	1
			Slimy Sculpin	≤150	1
			Walleye	≥300	1
			White Sucker	n/c	1
	_	30-Oct-2021	Mountain Whitefish	≤150	6
			Mountain Whitefish	≥300	1
			Mountain Whitefish	200-299	5
				Site Total	30
	PCR-OCES13	4-Aug-2021	Bull Trout	≥300	1
			Longnose Sucker	≥300	1
			Longnose Sucker	200-299	2
			Mountain Whitefish	≥300	7
	_		Mountain Whitefish	200-299	14
	_	30-Oct-2021	Bull Trout	200-299	1
			Mountain Whitefish	≤150	4
			Mountain Whitefish	≥300	1
			Mountain Whitefish	200-299	5
			Rainbow Trout	≥300	1
			·	Site Total	37
				Area Total	67
				Grand Total	266



Table 8. Summary of fish capture from backpack electrofishing sampling in the Peace River in August – October 2021.

Channel	Site	Date	Species	Size Class	Number
				(mm)	Captured
East Side Channel	PCR-BP03	26-Sep-2021	Lake Chub	≤150	3
			Longnose Dace	≤150	1
			Longnose Sucker	≤150	
			Redside Shiner	≤150	1
			Slimy Sculpin	≤150	1
			White Sucker	≤150	1
		25-Oct-2021	Burbot	≤150	1
			Large Scale Sucker	≤150	1
			Longnose Dace	≤150	
			Longnose Sucker	≤150	
			Slimy Sculpin	≤150	10
	DCD OCEE03	E A 2021	Sucker spp.	≤150 ≤150	
	PCR-OCEF03	5-Aug-2021	Longnose Dace	≤150	
			Longnose Sucker	≤150 ≤150	1
			Slimy Sculpin Slimy Sculpin	n/c	29
		25-Oct-2021	Longnose Sucker	≤150	
		25-0-2021	Slimy Sculpin	≤150 ≤150	
	PCR-OCEF05	5-Aug-2021	Longnose Sucker	≤150 ≤150	
	1 CR-OCLI 05	3-11ug-2021	Prickly Sculpin	≤150 ≤150	1
			Slimy Sculpin	≤150	15
			oming occupin	Area Total	10:
South Side Channel	PCR-OCEF06	5-Aug-2021	Burbot	≤150	(
			Burbot	200-299	
			Longnose Dace	≤150	4
			Longnose Sucker	≤150	:
			Northern Pike	≤150	
			Prickly Sculpin	≤150	2
			Slimy Sculpin	≤150	17
			Troutperch	≤150	1
		25-Oct-2021	Burbot	≤150	1
			Lake Chub	≤150	1
			Longnose Sucker	≤150	72
			Redside Shiner	≤150	72
			Slimy Sculpin	≤150	1
				Area Total	189
West Side Channel	PCR-BP01	26-Sep-2021	Longnose Dace	≤150	19
		25-Oct-2021	Lake Chub	≤150	2
			Longnose Sucker	≤150	8
			Prickly Sculpin	≤150	2
			Slimy Sculpin	≤150	(
	PCR-OCEF02	5-Aug-2021	Burbot	≤150	2
			Longnose Sucker	≤150	1
			Prickly Sculpin	≤150	2
			Redside Shiner	≤150	2
			Slimy Sculpin	≤150	1
		25.0 . 2024	Spottail Shiner	≤150	
		25-Oct-2021	Lake Chub	≤150	3
			Longnose Dace	≤150	(
			Longnose Sucker	≤150	-
	DCD OCEE94	26.0 2024	Slimy Sculpin	≤150 ≤150	13
	PCR-OCEF04	26-Oct-2021	Large Scale Sucker	≤150 ≤150	13
			Longnose Dace	≤150	
			Longnose Sucker	≤150	1
			Redside Shiner	≤150	11
	DOD OCEROS	F A 2021	Slimy Sculpin	≤150	1
	PCR-OCEF07	5-Aug-2021	Lake Chub	≤150	2
			Longnose Dace	≤150	21
			Longnose Sucker	≤150	3
			Slimy Sculpin	≤150 Area Total	12 132



Table 9. Summary of fish capture from large boat electrofishing sampling in the Peace River in August - October 2021.

Channel	Site 1	Date	Species	Size Class	Number
			_	(mm)	Captured
East Side Channel	OEM-DSC	17-Aug-2021	Bull Trout	≥300	1
			Lake Whitefish	≥300	1
			Large Scale Sucker	≥300	2
			Longnose Sucker	≥300	7
			Mountain Whitefish	≥300	11
			Mountain Whitefish	200-299	5
			Northern Pike	≥300	4
			White Sucker	≥300	4
		24-Aug-2021	Lake Whitefish	≥300	1
			Mountain Whitefish	≤ 150	1
			Mountain Whitefish	≥300	10
			Mountain Whitefish	200-299	13
			Spottail Shiner	≤ 150	1
			White Sucker	≥300	6
			Yellow Perch	200-299	1
		1-Sep-2021	Longnose Sucker	≥300	13
			Mountain Whitefish	≥300	5
			Mountain Whitefish	200-299	4
			Northern Pike	≥300	1
			White Sucker	≥300	10
			White Sucker	200-299	1
		14-Sep-2021	Bull Trout	≥300	1
			Longnose Sucker	≥300	5
			Mountain Whitefish	200-299	1
			Walleye	≥300	1
			White Sucker	≥300	10
				Area Total	120

¹OEM sites had data collected by Golder Associates



Table 9. Continued (2 of 3).

Channel	Site 1	Date	Species	Size Class	Number
-				(mm)	Captured
Main Channel Bar	OEM-MS	16-Aug-2021	Large Scale Sucker	≥300	10
			Large Scale Sucker	200-299	1
			Longnose Sucker	≥300	17
			Longnose Sucker	200-299	2
			Mountain Whitefish	≥300	9
			Mountain Whitefish	200-299	20
			Northern Pike	≥300	1
			Redside Shiner	≤ 150	1
			Walleye	≥300	2
			White Sucker	≥300	2
		25-Aug-2021	Bull Trout	≥300	1
			Bull Trout	200-299	1
			Large Scale Sucker	≥300	2
			Large Scale Sucker	200-299	1
			Longnose Sucker	≥300	9
			Longnose Sucker	200-299	6
			Mountain Whitefish	≥300	5
			Mountain Whitefish	151-199	1
			Mountain Whitefish	200-299	18
			Northern Pikeminnow	≥300	1
			Redside Shiner	≤ 150	1
		1-Sep-2021	Bull Trout	≥300	1
		•	Large Scale Sucker	≥300	3
			Longnose Dace	≤ 150	1
			Longnose Sucker	≥300	9
			Mountain Whitefish	≥300	6
			Mountain Whitefish	200-299	20
			Walleye	≥300	1
		14-Sep-2021	Longnose Sucker	≥300	5
		1	Longnose Sucker	200-299	2
			Mountain Whitefish	≥300	3
			Mountain Whitefish	200-299	12
			Northern Pikeminnow	≥300	2
			Walleye	≥300	2
			J	Area Total	178

¹OEM sites had data collected by Golder Associates



Table 9. Continued (3 of 3).

Channel	Site 1	Date	Species	Size Class	Numbe
				(mm)	Capture
West Side Channel	OEM-USC	17-Aug-2021	Large Scale Sucker	≥300	
		-	Large Scale Sucker	200-299	
			Longnose Sucker	≥300	
			Longnose Sucker	151-199	
			Longnose Sucker	200-299	
			Mountain Whitefish	≤150	
			Mountain Whitefish	≥300	
			Mountain Whitefish	151-199	
			Mountain Whitefish	200-299	1
			Northern Pike	≥300	
			Walleye	≥300	
			White Sucker	≥300	
		24-Aug-2021	Bull Trout	200-299	
			Lake Chub	≤150	
			Large Scale Sucker	200-299	
			Longnose Sucker	≤150	
			Longnose Sucker	≥300	
			Longnose Sucker	200-299	
			Mountain Whitefish	≤150	
			Mountain Whitefish	≥300	
			Mountain Whitefish	151-199	
			Mountain Whitefish	200-299	
			Northern Pikeminnow	≥300	
			Northern Pikeminnow	200-299	
			Slimy Sculpin	≤150 >200	
			Walleye	≥300 200,200	
			Walleye	200-299	
		1-Sep-2021	White Sucker Bull Trout	200-299 ≥300	
		1-3ep-2021	Bull Trout	200-299	
			Large Scale Sucker	≥300	
			Large Scale Sucker	200-299	
			Longnose Sucker	≥300	
			Longnose Sucker	200-299	
			Mountain Whitefish	≤150	
			Mountain Whitefish	≥300	
			Mountain Whitefish	151-199	
			Mountain Whitefish	200-299	
			Northern Pikeminnow	≥300	
			Northern Pikeminnow	151-199	
			Walleye	≥300	
			White Sucker	≥300	
			White Sucker	200-299	
		15-Sep-2021	Large Scale Sucker	≥300	
		-	Longnose Sucker	≥300	
			Longnose Sucker	200-299	
			Mountain Whitefish	≤150	
			Mountain Whitefish	≥300	
			Mountain Whitefish	151-199	
			Mountain Whitefish	200-299	
			Northern Pike	≥300	
			Northern Pikeminnow	151-199	
				Area Total	2
				Grand Total	5:

¹OEM sites had data collected by Golder Associates



Table 10. Summary of fish capture data, morphometric measurements and tagging information of all fish captured during sampling in 2021.

	samping in 2021.									
Site Name	Date	Fish ID	Method	Species	Length (mm)	Weight (g)	Tag Number			
OEM-DSC	17-Aug-2021	383629	BE	Lake Whitefish	506	1685	900230000032508			
OEM-DSC	17-Aug-2021	383630	BE	Mountain Whitefish	340	305				
OEM-DSC	17-Aug-2021	383631	BE	Mountain Whitefish	374	372	900230000262337			
OEM-DSC	17-Aug-2021	383632	BE	Mountain Whitefish	321	274	900230000262773			
OEM-DSC	17-Aug-2021	383633	BE	Mountain Whitefish	396	452	900230000262875			
OEM-DSC	17-Aug-2021	383634	BE	Mountain Whitefish	307	271	900230000262904			
OEM-DSC	17-Aug-2021	383635	BE	Mountain Whitefish	366	358				
OEM-DSC	17-Aug-2021	383636	BE	Mountain Whitefish	313	257	900230000262601			
OEM-DSC	17-Aug-2021	383637	BE	Mountain Whitefish	350	353				
OEM-DSC	17-Aug-2021	383638	BE	Mountain Whitefish	290	217	900228000463177			
OEM-DSC	17-Aug-2021	383639	BE	Mountain Whitefish	341	306	900230000262149			
OEM-DSC	17-Aug-2021	383640	BE	Mountain Whitefish	274	202	900228000461621			
OEM-DSC	17-Aug-2021	383641	BE	Mountain Whitefish	283	201	900228000464617			
OEM-DSC	17-Aug-2021	383642	BE	Mountain Whitefish	272	180	900228000462616			
OEM-DSC	17-Aug-2021	383643	BE	Mountain Whitefish	338	323	900230000262073			
OEM-DSC	17-Aug-2021	383644	BE	Mountain Whitefish	302	239	900230000262842			
OEM-DSC	0	383645	BE		441	994	900230000262763			
	17-Aug-2021			Longnose Sucker						
OEM-DSC	17-Aug-2021	383646	BE	Longnose Sucker	416	751	900230000268110			
OEM-DSC	17-Aug-2021	383647	BE	Longnose Sucker	443	1090	900230000262637			
OEM-DSC	17-Aug-2021	383648	BE	Large Scale Sucker	362	575	900230000262879			
OEM-DSC	17-Aug-2021	383649	BE	White Sucker	461	1315	900230000262229			
OEM-DSC	17-Aug-2021	383650	BE	Longnose Sucker	462	956	900230000079206			
OEM-DSC	17-Aug-2021	383651	BE	White Sucker	425	873	900230000262268			
OEM-DSC	17-Aug-2021	383652	BE	Mountain Whitefish	279	178	900228000464236			
OEM-DSC	17-Aug-2021	383653	BE	Longnose Sucker	444	1050	900230000262989			
OEM-DSC	17-Aug-2021	383654	BE	Large Scale Sucker	395	757	900230000262820			
OEM-DSC	17-Aug-2021	383655	BE	Longnose Sucker	403	857	900230000268906			
OEM-DSC	17-Aug-2021	383656	BE	Longnose Sucker	448	1126	900230000262076			
OEM-DSC	17-Aug-2021	383657	BE	White Sucker	436	1111	900230000262116			
OEM-DSC	17-Aug-2021	383658	BE	Northern Pike	643	1967	900230000262950			
OEM-DSC	17-Aug-2021	383659	BE	White Sucker	410	837	900230000262956			
OEM-DSC	17-Aug-2021	383660	BE	Northern Pike	587	1540	900230000266518			
OEM-DSC	17-Aug-2021	383661	BE	Northern Pike	621	1866	900230000262797			
OEM-DSC	17-Aug-2021	383662	BE	Northern Pike	616	1864	900230000268315			
OEM-DSC	17-Aug-2021	383663	BE	Bull Trout	542	1666	900230000263041			
OEM-DSC	24-Aug-2021	385558	BE	Mountain Whitefish	74	5				
OEM-DSC	24-Aug-2021	385559	BE	Spottail Shiner	62	3				
OEM-DSC	24-Aug-2021	385560	BE	Lake Whitefish	435	987	900230000263505			
OEM-DSC	24-Aug-2021	385561	BE	Mountain Whitefish	352	323				
OEM-DSC	24-Aug-2021	385562	BE	White Sucker	464	1161	900230000262633			
OEM-DSC	24-Aug-2021	385563	BE	Mountain Whitefish	375	430				
OEM-DSC	24-Aug-2021	385564	BE	Mountain Whitefish	261	146	900228000464339			
OEM-DSC	24-Aug-2021	385565	BE	Mountain Whitefish	262	179	900228000464863			
OEM-DSC	24-Aug-2021	385566	BE	Mountain Whitefish	332	304	900230000262071			
OEM-DSC	24-Aug-2021	385567	BE	Mountain Whitefish	270	176	900228000465745			
OEM-DSC	24-Aug-2021	385568	BE	White Sucker	438	989	981098104794867			
OEM-DSC	24-Aug-2021	385569	BE BE	Mountain Whitefish	285	164	900228000463060			
OEM-DSC	24-Aug-2021	385570	BE	White Sucker	418	881	900228000403000			
OEM-DSC OEM-DSC	24-Aug-2021 24-Aug-2021	385571	BE BE	Mountain Whitefish	282	186	900230000203371			
OEM-DSC OEM-DSC	0	385572	BE	Mountain Whitefish	280	196	900228000463133			
	24-Aug-2021									
OEM-DSC	24-Aug-2021	385573	BE	White Sucker	456	1019	900230000262866			



Table 10. Continued (2 of 23).

Site Name	Date	Fish ID	Method	Species Leng	gth (mm)	Weight (g)	Tag Number
OEM-DSC	24-Aug-2021	385574	BE	Mountain Whitefish	303	234	900230000262502
OEM-DSC	24-Aug-2021	385575	BE	Mountain Whitefish	285	195	900228000462676
OEM-DSC	24-Aug-2021	385576	BE	White Sucker	426	1010	900230000263439
OEM-DSC	24-Aug-2021	385577	BE	White Sucker	473	1131	900230000262756
OEM-DSC	24-Aug-2021	385578	BE	Mountain Whitefish	209	83	900228000463223
OEM-DSC	24-Aug-2021	385579	BE	Mountain Whitefish	276	170	900228000462045
OEM-DSC	24-Aug-2021	385580	BE	Mountain Whitefish	308	237	900230000263743
OEM-DSC	24-Aug-2021	385581	BE	Mountain Whitefish	315	278	900230000263804
OEM-DSC	24-Aug-2021	385582	BE	Mountain Whitefish	285	198	900228000462339
OEM-DSC	24-Aug-2021	385583	BE	Mountain Whitefish	338	299	
OEM-DSC	24-Aug-2021	385584	BE	Mountain Whitefish	305	218	900230000262146
OEM-DSC	24-Aug-2021	385585	BE	Mountain Whitefish	328	277	900230000263205
OEM-DSC	24-Aug-2021	385586	BE	Mountain Whitefish	313	235	900230000263343
OEM-DSC	24-Aug-2021	385587	BE	Mountain Whitefish	266	163	
OEM-DSC	24-Aug-2021	385588	BE	Mountain Whitefish	270	160	900228000462644
OEM-DSC	24-Aug-2021	385589	BE	Mountain Whitefish	247	126	900228000462890
OEM-DSC	24-Aug-2021	385590	BE	Yellow Perch	285	330	900228000463066
OEM-DSC	1-Sep-2021	387947	BE	Mountain Whitefish	376	401	
OEM-DSC	1-Sep-2021	387948	BE	Mountain Whitefish	312	273	981098104933862
OEM-DSC	1-Sep-2021	387949	BE	Mountain Whitefish	279	185	900228000464972
OEM-DSC	1-Sep-2021	387950	BE	Mountain Whitefish	355	316	
OEM-DSC	1-Sep-2021	387951	BE	Mountain Whitefish	334	306	900026000034672
OEM-DSC	1-Sep-2021	387952	BE	Mountain Whitefish	254	134	900228000462603
OEM-DSC	1-Sep-2021	387953	BE	Longnose Sucker	432	868	900230000158131
OEM-DSC	1-Sep-2021	387954	BE	White Sucker	450	1112	900230000158096
OEM-DSC	1-Sep-2021	387955	BE	Longnose Sucker	447	1091	900230000158064
OEM-DSC	1-Sep-2021	387956	BE	Mountain Whitefish	311	248	
OEM-DSC	1-Sep-2021	387957	BE	Mountain Whitefish	285	200	900228000462676
OEM-DSC	1-Sep-2021	387958	BE	White Sucker	370	606	900230000158175
OEM-DSC	1-Sep-2021	387959	BE	White Sucker	400	738	
OEM-DSC	1-Sep-2021	387960	BE	Longnose Sucker	443	1102	900230000204858
OEM-DSC	1-Sep-2021	387961	BE	Longnose Sucker	391	756	900230000158035
OEM-DSC	1-Sep-2021	387962	BE	White Sucker	398	760	900230000263445
OEM-DSC	1-Sep-2021	387963	BE	Longnose Sucker	413	850	900230000158361
OEM-DSC	1-Sep-2021	387964	BE	Longnose Sucker	464	1329	900230000158053
OEM-DSC	1-Sep-2021	387965	BE	White Sucker	377	568	900230000263252
OEM-DSC	1-Sep-2021	387966	BE	Longnose Sucker	438	892	900230000158356
OEM-DSC	1-Sep-2021	387967	BE	Mountain Whitefish	271	178	900228000462616
OEM-DSC	1-Sep-2021	387968	BE	Northern Pike	478	810	900230000158213
OEM-DSC	1-Sep-2021	387969	BE	White Sucker	418	896	900230000263571
OEM-DSC	1-Sep-2021	387970	BE	Longnose Sucker	425	935	900230000158057
OEM-DSC	1-Sep-2021	387971	BE	White Sucker	415	894	900230000204031
OEM-DSC	1-Sep-2021	387972	BE	Longnose Sucker	400	840	981098104938332
OEM-DSC	1-Sep-2021	387973	BE	Longnose Sucker	444	1028	900230000263564
OEM-DSC	1-Sep-2021	387974	BE	Longnose Sucker	396	851	900230000158208
OEM-DSC	1-Sep-2021	387975	BE	Longnose Sucker	405	816	900230000158473
OEM-DSC	1-Sep-2021	387976	BE	White Sucker	425	1002	900230000263439
OEM-DSC	1-Sep-2021	387977	BE	White Sucker	398	770	900230000158070



Table 10. Continued (3 of 23).

Site Name	Date	Fish ID	Method	Species Leng	th (mm)	Weight (g)	Tag Number
OEM-DSC	1-Sep-2021	387978	BE	Longnose Sucker	345	528	900230000158255
OEM-DSC	1-Sep-2021	387979	BE	White Sucker	391	766	900230000158051
OEM-DSC	1-Sep-2021	387980	BE	White Sucker	203	91	900228000462631
OEM-DSC	14-Sep-2021	383651	BE	White Sucker	469	1358	900230000268298
OEM-DSC	14-Sep-2021	383652	BE	White Sucker	392	718	900230000202007
OEM-DSC	14-Sep-2021	383654	BE	White Sucker	405	893	900230000209495
OEM-DSC	14-Sep-2021	383655	BE	Longnose Sucker	433	862	900230000210440
OEM-DSC	14-Sep-2021	383656	BE	White Sucker	479	1464	900230000269534
OEM-DSC	14-Sep-2021	383657	BE	White Sucker	410	1003	900230000268611
OEM-DSC	14-Sep-2021	383658	BE	Longnose Sucker	420	847	900230000211313
OEM-DSC	14-Sep-2021	383659	BE	Longnose Sucker	435	1008	900026000054794
OEM-DSC	14-Sep-2021	383660	BE	White Sucker	380	860	900230000268972
OEM-DSC	14-Sep-2021	383661	BE	Longnose Sucker	420	830	900230000209498
OEM-DSC	14-Sep-2021	383662	BE	White Sucker	432	958	900230000211907
OEM-DSC	14-Sep-2021	383663	BE	Longnose Sucker	340	493	900230000269150
OEM-DSC	14-Sep-2021	383664	BE	White Sucker	318	461	900230000268766
OEM-DSC	14-Sep-2021	383665	BE	Mountain Whitefish	278	184	900228000439559
OEM-DSC	14-Sep-2021	383666	BE	White Sucker	433	1108	900230000269707
OEM-DSC	14-Sep-2021	383667	BE	White Sucker	384		900230000210009
OEM-DSC	14-Sep-2021	383668	BE	Walleye	360	497	900230000268679
OEM-DSC	14-Sep-2021	383669	BE	Bull Trout	390	537	900230000266575
OEM-MS	16-Aug-2021	383462	BE	Mountain Whitefish	345	326	900230000204620
OEM-MS	16-Aug-2021	383463	BE	Mountain Whitefish	295	194	900228000465375
OEM-MS	16-Aug-2021	383464	BE	Mountain Whitefish	270	164	900228000465618
OEM-MS	16-Aug-2021	383465	BE	Mountain Whitefish	266		900228000463220
OEM-MS	16-Aug-2021	383466	BE	Mountain Whitefish	312		900230000262178
OEM-MS	16-Aug-2021	383467	BE	Mountain Whitefish	258	148	900228000463132
OEM-MS	16-Aug-2021	383468	BE	Mountain Whitefish	336		900230000205405
OEM-MS	16-Aug-2021	383469	BE	Mountain Whitefish	324	276	900230000262104
OEM-MS	16-Aug-2021	383470	BE	Mountain Whitefish	283	198	900228000462823
OEM-MS	16-Aug-2021	383471	BE	Mountain Whitefish	283	207	900228000348975
OEM-MS	16-Aug-2021	383472	BE	Mountain Whitefish	265	168	900228000462529
OEM-MS	16-Aug-2021	383473	BE	Mountain Whitefish	342		900230000262047
OEM-MS	16-Aug-2021	383474	BE	Mountain Whitefish	282		900228000463248
OEM-MS	16-Aug-2021	383475	BE	Mountain Whitefish	283	186	900228000462331
OEM-MS	16-Aug-2021	383476	BE	Mountain Whitefish	339	303	900230000262461
OEM-MS	16-Aug-2021	383477	BE	Mountain Whitefish	293	248	981098104942943
OEM-MS	0	383478	BE	Mountain Whitefish	289	219	900228000462975
OEM-MS	16-Aug-2021		BE	Mountain Whitefish	324		900230000210487
	16-Aug-2021	383479		Northern Pike			
OEM-MS	16-Aug-2021	383480	BE		445	666	900230000262920
OEM-MS	16-Aug-2021	383481	BE	Large Scale Sucker	453	1154	900230000262292
OEM-MS	16-Aug-2021	383482	BE	Mountain Whitefish	273	169	900228000460193
OEM-MS	16-Aug-2021	383483	BE	Large Scale Sucker	494		900230000262151
OEM-MS	16-Aug-2021	383484	BE	White Sucker	407	832	900230000268770
OEM-MS	16-Aug-2021	383485	BE	Longnose Sucker	392		900230000262244
OEM-MS	16-Aug-2021	383486	BE	Large Scale Sucker	476		900230000263048
OEM-MS	16-Aug-2021	383487	BE	Large Scale Sucker	539	1737	900230000262929
OEM-MS	16-Aug-2021	383488	BE	Longnose Sucker	445	1006	900230000262643
OEM-MS	16-Aug-2021	383489	BE	Longnose Sucker	385	650	900230000262488



Table 10. Continued (4 of 23).

Site Name	Date	Fish ID	Method	Species Leng	gth (mm)	Weight (g)	Tag Number
OEM-MS	16-Aug-2021	383490	BE	Large Scale Sucker	444	1094	900230000262181
OEM-MS	16-Aug-2021	383491	BE	Longnose Sucker	450	1051	981098106068945
OEM-MS	16-Aug-2021	383492	BE	Longnose Sucker	394	813	900230000262713
OEM-MS	16-Aug-2021	383493	BE	Walleye	455	908	900230000080683
OEM-MS	16-Aug-2021	383494	BE	Mountain Whitefish	282	214	900228000461952
OEM-MS	16-Aug-2021	383495	BE	Walleye	450	1040	900230000262614
OEM-MS	16-Aug-2021	383496	BE	Mountain Whitefish	315	252	900230000262340
OEM-MS	16-Aug-2021	383497	BE	Mountain Whitefish	285	196	900228000465063
OEM-MS	16-Aug-2021	383498	BE	Mountain Whitefish	286	200	900228000439087
OEM-MS	16-Aug-2021	383499	BE	Mountain Whitefish	280	175	900228000636077
OEM-MS	16-Aug-2021	383500	BE	Mountain Whitefish	257	143	900228000463245
OEM-MS	16-Aug-2021	383501	BE	Mountain Whitefish	267	166	900228000465128
OEM-MS	16-Aug-2021	383502	BE	Mountain Whitefish	268	207	900228000462505
OEM-MS	16-Aug-2021	383503	BE	Mountain Whitefish	272		900228000464525
OEM-MS	16-Aug-2021	383504	BE	Redside Shiner	100		
OEM-MS	16-Aug-2021	383505	BE	White Sucker	455	1106	900230000262657
OEM-MS	16-Aug-2021	383506	BE	Longnose Sucker	395		900230000056410
OEM-MS	16-Aug-2021	383507	BE	Longnose Sucker	317	366	900230000262401
OEM-MS	16-Aug-2021	383508	BE	Longnose Sucker	339	452	900230000262576
OEM-MS	16-Aug-2021	383509	BE	Large Scale Sucker	521	1913	900230000262728
OEM-MS	16-Aug-2021	383510	BE	Mountain Whitefish	359	384	9002300002024262
OEM-MS	16-Aug-2021	383511	BE	Large Scale Sucker	440		900230000262105
OEM-MS	16-Aug-2021	383512	BE	Longnose Sucker	386		900230000262160
OEM-MS	16-Aug-2021	383513	BE	Longnose Sucker	443		900230000262091
OEM-MS	16-Aug-2021	383514	BE	Longnose Sucker	410		900230000262214
OEM-MS	16-Aug-2021	383515	BE	Large Scale Sucker	462		900230000262515
OEM-MS	16-Aug-2021	383516	BE	Large Scale Sucker	459		900230000262507
OEM-MS	Q	383517	BE	Longnose Sucker	362		900230000202307
OEM-MS	16-Aug-2021	383518	BE BE	Longnose Sucker	374		900230000053138
	16-Aug-2021		BE BE	O			
OEM-MS	16-Aug-2021	383519		Large Scale Sucker	279		900228000461704
OEM-MS	16-Aug-2021	383520	BE	Longnose Sucker	284		900228000462233
OEM-MS	16-Aug-2021	383521	BE	Longnose Sucker	403	757	900230000262761
OEM-MS	16-Aug-2021	383522	BE	Large Scale Sucker	464		900230000262469
OEM-MS	16-Aug-2021	383523	BE	Longnose Sucker	334		900230000262807
OEM-MS	16-Aug-2021	383524	BE	Longnose Sucker	364		900230000262263
OEM-MS	16-Aug-2021	383525	BE	Longnose Sucker	271	190	900228000465046
OEM-MS	16-Aug-2021	383526	BE	Longnose Sucker	394		900230000262512
OEM-MS	25-Aug-2021	385914	BE	Mountain Whitefish	335	282	900230000263263
OEM-MS	25-Aug-2021	385915	BE	Northern Pikeminnow	509	1485	0000000440000
OEM-MS	25-Aug-2021	385916	BE	Mountain Whitefish	283		900228000462398
OEM-MS	25-Aug-2021	385917	BE	Mountain Whitefish	293		900228000465055
OEM-MS	25-Aug-2021	385918	BE	Mountain Whitefish	316		900230000262551
OEM-MS	25-Aug-2021	385919	BE	Mountain Whitefish	254		900228000463040
OEM-MS	25-Aug-2021	385920	BE	Mountain Whitefish	281	176	900228000462503
OEM-MS	25-Aug-2021	385921	BE	Longnose Sucker	455	1060	900230000055254
OEM-MS	25-Aug-2021	385922	BE	Mountain Whitefish	290		900228000465467
OEM-MS	25-Aug-2021	385923	BE	Mountain Whitefish	265	160	900228000462383
OEM-MS	25-Aug-2021	385924	BE	Redside Shiner	86		
OEM-MS	25-Aug-2021	385925	BE	Mountain Whitefish	259	130	900228000463006



Table 10. Continued (5 of 23).

Site Name	Date	Fish ID	Method	Species Leng	gth (mm)	Weight (g)	Tag Number
OEM-MS	25-Aug-2021	385926	BE	Mountain Whitefish	293	206	900228000465887
OEM-MS	25-Aug-2021	385927	BE	Large Scale Sucker	542	1594	900230000206216
OEM-MS	25-Aug-2021	385928	BE	Mountain Whitefish	273	182	900228000462494
OEM-MS	25-Aug-2021	385929	BE	Mountain Whitefish	239	118	900228000462189
OEM-MS	25-Aug-2021	385930	BE	Longnose Sucker	254	1075	900230000262233
OEM-MS	25-Aug-2021	385931	BE	Large Scale Sucker	477	1330	900230000263642
OEM-MS	25-Aug-2021	385932	BE	Longnose Sucker	379	588	900230000263511
OEM-MS	25-Aug-2021	385933	BE	Mountain Whitefish	342	316	900230000206447
OEM-MS	25-Aug-2021	385934	BE	Mountain Whitefish	262	152	900228000462277
OEM-MS	25-Aug-2021	385935	BE	Mountain Whitefish	271	175	900228000635897
OEM-MS	25-Aug-2021	385936	BE	Longnose Sucker	347	510	900230000263769
OEM-MS	25-Aug-2021	385937	BE	Mountain Whitefish	282		900228000462257
OEM-MS	25-Aug-2021	385938	BE	Large Scale Sucker	239	168	900228000464937
OEM-MS	25-Aug-2021	385939	BE	Mountain Whitefish	224		900228000462362
OEM-MS	25-Aug-2021	385940	BE	Mountain Whitefish	320		900230000262687
OEM-MS	25-Aug-2021	385941	BE	Mountain Whitefish	289	158	900228000462833
OEM-MS	25-Aug-2021	385942	BE	Longnose Sucker	269	226	900228000462024
OEM-MS	25-Aug-2021	385943	BE	Longnose Sucker	408	787	900230000263871
OEM-MS	25-Aug-2021	385944	BE	Longnose Sucker	430		900230000263674
OEM-MS	25-Aug-2021	385945	BE	Mountain Whitefish	265	152	900228000462595
OEM-MS	25-Aug-2021	385946	BE	Mountain Whitefish	257	144	900228000462686
OEM-MS	25-Aug-2021	385947	BE	Longnose Sucker	237	157	900228000462308
OEM-MS	25-Aug-2021 25-Aug-2021	385948	BE BE	Mountain Whitefish	281	176	900228000402508
OEM-MS	e e	385949	BE	Mountain Whitefish	359	369	900228000078307
OEM-MS	25-Aug-2021	385950	BE BE	Mountain Whitefish	165	46	900230000204402
OEM-MS	25-Aug-2021	385951	BE BE		390		
OEM-MS	25-Aug-2021	385952	BE	Longnose Sucker Bull Trout	360	410	900230000262277
	25-Aug-2021						900230000263971
OEM-MS	25-Aug-2021	385953	BE	Longnose Sucker Bull Trout	368		000220000472204
OEM-MS	25-Aug-2021	385954	BE		265	178	900228000462304
OEM-MS	25-Aug-2021	385955	BE	Longnose Sucker	263		900228000462638
OEM-MS	25-Aug-2021	385956	BE	Longnose Sucker	344		900228000635801
OEM-MS	25-Aug-2021	385957	BE	Longnose Sucker	434		900230000263802
OEM-MS	25-Aug-2021	385958	BE	Longnose Sucker	285	229	900228000463009
OEM-MS	25-Aug-2021	385959	BE	Longnose Sucker	229	138	900228000462875
OEM-MS	1-Sep-2021	388238	BE	Mountain Whitefish	302		900230000158938
OEM-MS	1-Sep-2021	388239	BE	Mountain Whitefish	284		900228000462430
OEM-MS	1-Sep-2021	388240	BE	Mountain Whitefish	252		900228000462822
OEM-MS	1-Sep-2021	388241	BE	Walleye	467	1006	900230000159122
OEM-MS	1-Sep-2021	388242	BE	Mountain Whitefish	275		900228000462361
OEM-MS	1-Sep-2021	388243	BE	Mountain Whitefish	314		900230000031415
OEM-MS	1-Sep-2021	388244	BE	Mountain Whitefish	272		900228000462475
OEM-MS	1-Sep-2021	388245	BE	Mountain Whitefish	266		900228000462469
OEM-MS	1-Sep-2021	388246	BE	Mountain Whitefish	270		900228000438613
OEM-MS	1-Sep-2021	388247	BE	Mountain Whitefish	277	191	900228000462072
OEM-MS	1-Sep-2021	388248	BE	Mountain Whitefish	275	196	900228000462419
OEM-MS	1-Sep-2021	388249	BE	Mountain Whitefish	278	188	900228000462606
OEM-MS	1-Sep-2021	388250	BE	Mountain Whitefish	360	362	900230000204462
OEM-MS	1-Sep-2021	388251	BE	Mountain Whitefish	219	107	900228000463192
OEM-MS	1-Sep-2021	388252	BE	Mountain Whitefish	221	103	900228000462251



Table 10. Continued (6 of 23).

Site Name	Date	Fish ID	Method	Species L	ength (mm)	Weight (g)	Tag Number
OEM-MS	1-Sep-2021	388253	BE	Mountain Whitefish	317	257	900230000158495
OEM-MS	1-Sep-2021	388254	BE	Mountain Whitefish	264	155	900228000462051
OEM-MS	1-Sep-2021	388255	BE	Large Scale Sucker	564	1889	965000000090504
OEM-MS	1-Sep-2021	388256	BE	Mountain Whitefish	264	139	900228000462160
OEM-MS	1-Sep-2021	388257	BE	Large Scale Sucker	503	1448	900230000032842
OEM-MS	1-Sep-2021	388258	BE	Mountain Whitefish	296	200	900228000462847
OEM-MS	1-Sep-2021	388259	BE	Mountain Whitefish	288	174	900228000462441
OEM-MS	1-Sep-2021	388260	BE	Mountain Whitefish	326	250	900230000158595
OEM-MS	1-Sep-2021	388261	BE	Mountain Whitefish	292	188	900228000462829
OEM-MS	1-Sep-2021	388262	BE	Mountain Whitefish	265	139	900228000463026
OEM-MS	1-Sep-2021	388263	BE	Mountain Whitefish	314	188	900230000262721
OEM-MS	1-Sep-2021	388264	BE	Mountain Whitefish	256	141	900228000465473
OEM-MS	1-Sep-2021	388265	BE	Bull Trout	453	1225	900230000204354
OEM-MS	1-Sep-2021	388266	BE	Mountain Whitefish	296	217	900228000462787
OEM-MS	1-Sep-2021	388267	BE	Longnose Sucker	438	966	900230000055896
OEM-MS	1-Sep-2021	388268	BE	Longnose Sucker	407	754	900230000158978
OEM-MS	1-Sep-2021	388269	BE	Longnose Sucker	390		900230000158427
OEM-MS	1-Sep-2021	388270	BE	Large Scale Sucker	398		900230000159188
OEM-MS	1-Sep-2021	388271	BE	Longnose Sucker	344		900230000159160
OEM-MS	1-Sep-2021	388272	BE	Longnose Sucker	411		900230000158292
OEM-MS	1-Sep-2021	388273	BE	Longnose Sucker	389		900230000159103
OEM-MS	1-Sep-2021	388274	BE	Longnose Sucker	399		900230000158183
OEM-MS	1-Sep-2021	388275	BE	Mountain Whitefish	288		900228000348322
OEM-MS	1-Sep-2021	388276	BE	Longnose Sucker	395		900230000158634
OEM-MS	1-Sep-2021	388277	BE	Longnose Sucker	338		900230000158362
OEM-MS	1-Sep-2021	388278	BE	Longnose Dace	77		
OEM-MS	14-Sep-2021	383734	BE	Walleye	372		900230000159131
OEM-MS	14-Sep-2021	383735	BE	Mountain Whitefish	293		900228000464769
OEM-MS	14-Sep-2021	383736	BE	Mountain Whitefish	275		900228000294040
OEM-MS	14-Sep-2021	383737	BE	Mountain Whitefish	289		900228000464485
OEM-MS	14-Sep-2021	383738	BE	Mountain Whitefish	256		900228000460371
OEM-MS	14-Sep-2021	383739	BE	Northern Pikeminnow	390		
OEM-MS	14-Sep-2021	383740	BE	Northern Pikeminnow	341		
OEM-MS	14-Sep-2021	383741	BE	Longnose Sucker	417		900230000269248
OEM-MS	14-Sep-2021	383742	BE	Longnose Sucker	240		900228000461004
OEM-MS	14-Sep-2021	383743	BE	Walleye	420		900230000203409
OEM-MS	14-Sep-2021	383744	BE	Mountain Whitefish	308		900230000081801
OEM-MS	14-Sep-2021	383745	BE	Longnose Sucker	423		900230000269796
OEM-MS	14-Sep-2021	383746	BE	Mountain Whitefish	290		981098104937345
OEM-MS	14-Sep-2021	383747	BE	Mountain Whitefish	217		900228000465486
OEM-MS	14-Sep-2021	383748	BE	Longnose Sucker	432		900230000269282
OEM-MS	14-Sep-2021	383749	BE	Longnose Sucker	346		900230000266541
OEM-MS	14-Sep-2021	383750	BE	Mountain Whitefish	310		900230000268538
OEM-MS	14-Sep-2021	383751	BE	Mountain Whitefish	282		900228000635978
OEM-MS	14-Sep-2021	383752	BE	Longnose Sucker	300		900230000269190
OEM-MS	14-Sep-2021	383753	BE	Mountain Whitefish	282		900228000635921
OEM-MS	14-Sep-2021	383754	BE	Longnose Sucker	290		900228000460487
OEM-MS	14-Sep-2021	383755	BE	Mountain Whitefish	290		900228000465641
OEM-MS	14-Sep-2021	383756	BE	Mountain Whitefish	325		900230000268945
OEM-MS	14-Sep-2021	383757	BE	Mountain Whitefish	289		900228000465887
OEM-MS	14-Sep-2021	383758	BE	Mountain Whitefish	290		900228000465937
OEM-MS	14-Sep-2021	383759	BE	Mountain Whitefish	264		900228000439692
OEM-WS	17-Aug-2021	383698	BE	Mountain Whitefish	384		900230000457072
OEM-USC	17-Aug-2021	383699	BE	Mountain Whitefish	318		70023000202127



Table 10. Continued (7 of 23).

Table 10.	Continued (7 of 2	.J).					
Site Name	Date	Fish ID	Method	Species Le	ength (mm)	Weight (g)	Tag Number
OEM-USC	17-Aug-2021	383700	BE	Mountain Whitefish	288	246	900228000438704
OEM-USC	17-Aug-2021	383701	BE	Mountain Whitefish	260	149	900228000462896
OEM-USC	17-Aug-2021	383702	BE	Mountain Whitefish	283	216	900228000460518
OEM-USC	17-Aug-2021	383703	BE	Mountain Whitefish	304	197	900230000266617
OEM-USC	17-Aug-2021	383704	BE	Mountain Whitefish	325	284	
OEM-USC	17-Aug-2021	383705	BE	Mountain Whitefish	258	169	900228000463109
OEM-USC	17-Aug-2021	383706	BE	Mountain Whitefish	328	254	900230000078157
OEM-USC	17-Aug-2021	383707	BE	Mountain Whitefish	328	339	900230000262228
OEM-USC	17-Aug-2021	383708	BE	Mountain Whitefish	316	255	900230000211669
OEM-USC	17-Aug-2021	383709	BE	Mountain Whitefish	267	187	900228000462654
OEM-USC	17-Aug-2021	383710	BE	Mountain Whitefish	298	219	900228000465175
OEM-USC	17-Aug-2021	383711	BE	Mountain Whitefish	265	151	900228000462378
OEM-USC	17-Aug-2021	383712	BE	Mountain Whitefish	295	189	900228000681087
OEM-USC	17-Aug-2021	383713	BE	Mountain Whitefish	275	167	900228000462585
OEM-USC	17-Aug-2021	383714	BE	Mountain Whitefish	334	271	900230000262999
OEM-USC	17-Aug-2021	383715	BE	Mountain Whitefish	279	202	900228000465101
OEM-USC	17-Aug-2021	383716	BE	Mountain Whitefish	139	28	900226001222354
OEM-USC	17-Aug-2021	383717	BE	Mountain Whitefish	276	165	900228000462691
OEM-USC	17-Aug-2021	383718	BE	Mountain Whitefish	266	130	
OEM-USC	17-Aug-2021	383719	BE	Mountain Whitefish	186	85	900226001222324
OEM-USC	17-Aug-2021	383720	BE	Mountain Whitefish	70	3	
OEM-USC	17-Aug-2021	383721	BE	Longnose Sucker	415	705	
OEM-USC	17-Aug-2021	383722	BE	White Sucker	390	652	900230000262162
OEM-USC	17-Aug-2021	383723	BE	Longnose Sucker	424	972	900230000262961
OEM-USC	17-Aug-2021	383724	BE	White Sucker	380	688	900230000262306
OEM-USC	17-Aug-2021	383725	BE	Longnose Sucker	410	871	900230000262746
OEM-USC	17-Aug-2021	383726	BE	Large Scale Sucker	480	1354	900228000586721
OEM-USC	17-Aug-2021	383727	BE	White Sucker	359	545	900230000262265
OEM-USC	17-Aug-2021	383728	BE	Large Scale Sucker	476	1174	900230000262134
OEM-USC	17-Aug-2021	383729	BE	Large Scale Sucker	456	1167	900230000262638
OEM-USC	17-Aug-2021	383730	BE	Longnose Sucker	315	374	900230000262410
OEM-USC	17-Aug-2021	383731	BE	Walleye	375	629	900230000262013
OEM-USC	17-Aug-2021	383732	BE	Longnose Sucker	412	803	900230000262895
OEM-USC	17-Aug-2021	383733	BE	Longnose Sucker	332	436	900230000262107
OEM-USC	17-Aug-2021	383734	BE	Large Scale Sucker	221	128	900228000463099
OEM-USC	17-Aug-2021	383735	BE	Longnose Sucker	235	171	900228000464764
OEM-USC	17-Aug-2021	383736	BE	Longnose Sucker	175	65	
OEM-USC	17-Aug-2021	383737	BE	Northern Pike	526	1254	981098104794991
OEM-USC	24-Aug-2021	385674	BE	Mountain Whitefish	295	186	900228000462795
OEM-USC	24-Aug-2021	385675	BE	Mountain Whitefish	341	268	900230000262359
OEM-USC	24-Aug-2021	385676	BE	Lake Chub	60	0	
OEM-USC	24-Aug-2021	385677	BE	Mountain Whitefish	306	207	900230000263421
OEM-USC	24-Aug-2021	385678	BE	Mountain Whitefish	282	178	900228000462200
OEM-USC	24-Aug-2021	385679	BE	Mountain Whitefish	326	247	981098106069607
OEM-USC	24-Aug-2021	385680	BE	Mountain Whitefish	76	6	
OEM-USC	24-Aug-2021	385681	BE	Mountain Whitefish	260	146	900228000462320
OEM-USC	24-Aug-2021	385682	BE	Mountain Whitefish	285	200	900228000463149
OEM-USC	24-Aug-2021	385683	BE	Mountain Whitefish	325	244	900230000263232
OEM-USC	24-Aug-2021	385684	BE	Mountain Whitefish	202	84	900228000462478



Table 10. Continued (8 of 23).

Site Name	Date	Fish ID	Method	Species I	Length (mm)	Weight (g)	Tag Number
OEM-USC	24-Aug-2021	385685	BE	Mountain Whitefish	273	124	900228000462050
OEM-USC	24-Aug-2021	385686	BE	Mountain Whitefish	258	145	900228000462582
OEM-USC	24-Aug-2021	385687	BE	Mountain Whitefish	182	59	900226001222334
OEM-USC	24-Aug-2021	385688	BE	Mountain Whitefish	309	231	900230000262498
OEM-USC	24-Aug-2021	385689	BE	Mountain Whitefish	175	53	900226001222263
OEM-USC	24-Aug-2021	385690	BE	Mountain Whitefish	264	145	900228000462652
OEM-USC	24-Aug-2021	385691	BE	Mountain Whitefish	268	234	900228000464506
OEM-USC	24-Aug-2021	385692	BE	Mountain Whitefish	140	26	
OEM-USC	24-Aug-2021	385693	BE	Mountain Whitefish	281	195	900228000462540
OEM-USC	24-Aug-2021	385694	BE	Mountain Whitefish	305	224	900230000263377
OEM-USC	24-Aug-2021	385695	BE	Mountain Whitefish	230	123	900228000465667
OEM-USC	24-Aug-2021	385696	BE	Mountain Whitefish	142	28	
OEM-USC	24-Aug-2021	385697	BE	Mountain Whitefish	244	143	900228000463143
OEM-USC	24-Aug-2021	385698	BE	Mountain Whitefish	266	128	900228000463018
OEM-USC	24-Aug-2021	385699	BE	Mountain Whitefish	256	167	900228000463151
OEM-USC	24-Aug-2021	385700	BE	Mountain Whitefish	343	327	900230000262387
OEM-USC	24-Aug-2021	385701	BE	Mountain Whitefish	256	140	900228000463216
OEM-USC	24-Aug-2021	385702	BE	Mountain Whitefish	277	175	900228000462082
OEM-USC	24-Aug-2021	385703	BE	Mountain Whitefish	257	147	900228000465938
OEM-USC	24-Aug-2021	385704	BE	Mountain Whitefish	296	233	900228000465216
OEM-USC	24-Aug-2021	385705	BE	Mountain Whitefish	276	152	900228000462229
OEM-USC	24-Aug-2021	385706	BE	Mountain Whitefish	345	326	900230000263998
OEM-USC	24-Aug-2021	385707	BE	Mountain Whitefish	260	157	900228000462636
OEM-USC	24-Aug-2021	385708	BE	Mountain Whitefish	306	185	900230000263835
OEM-USC	24-Aug-2021	385709	BE	Mountain Whitefish	270	203	900228000462936
OEM-USC	24-Aug-2021	385710	BE	Mountain Whitefish	77	0	
OEM-USC	24-Aug-2021	385711	BE	Mountain Whitefish	277	164	900228000463214
OEM-USC	24-Aug-2021	385712	BE	Mountain Whitefish	180	66	900226001222226
OEM-USC	24-Aug-2021	385713	BE	Mountain Whitefish	330	295	965000000086588
OEM-USC	24-Aug-2021	385714	BE	Mountain Whitefish	257	175	900228000465060
OEM-USC	24-Aug-2021	385715	BE	Walleye	420	930	900230000262046
OEM-USC	24-Aug-2021	385716	BE	Mountain Whitefish	316	281	900230000263901
OEM-USC	24-Aug-2021	385717	BE	Mountain Whitefish	296	197	900228000462804
OEM-USC	24-Aug-2021	385718	BE	Mountain Whitefish	286	182	900228000465470
OEM-USC	24-Aug-2021	385719	BE	Mountain Whitefish	316	260	900230000210665
OEM-USC	24-Aug-2021	385720	BE	Mountain Whitefish	279	202	900228000462489
OEM-USC	24-Aug-2021	385721	BE	Mountain Whitefish	272	171	900228000680670
OEM-USC	24-Aug-2021	385722	BE	Mountain Whitefish	274	186	900228000462838
OEM-USC	24-Aug-2021	385723	BE	Longnose Sucker	370	596	900230000263227
OEM-USC	24-Aug-2021	385724	BE	Walleye	465	1191	900228000462896
OEM-USC	24-Aug-2021	385725	BE	Mountain Whitefish	342	254	900230000262225
OEM-USC	24-Aug-2021	385726	BE	Longnose Sucker	263	224	900228000462708
OEM-USC	24-Aug-2021	385727	BE	Large Scale Sucker	290	273	900228000462837
OEM-USC	24-Aug-2021	385728	BE	Mountain Whitefish	276	143	900228000462086
OEM-USC	24-Aug-2021	385729	BE	Mountain Whitefish	308	248	900230000262629
OEM-USC	24-Aug-2021	385730	BE	Mountain Whitefish	309	287	900230000263042
OEM-USC	24-Aug-2021	385731	BE	Mountain Whitefish	262	155	900228000462272
OEM-USC	24-Aug-2021	385732	BE	Longnose Sucker	417	878	900230000263249
OEM-USC	24-Aug-2021	385733	BE	Northern Pikeminnow	394	622	
OEM-USC	24-Aug-2021	385734	BE	Longnose Sucker	432	890	900230000263292
OEM-USC	24-Aug-2021	385735	BE	Longnose Sucker	446	923	965000000078290
OEM-USC	24-Aug-2021	385736	BE	Northern Pikeminnow	269	266	
OEM-USC	24-Aug-2021	385737	BE	Northern Pikeminnow	211	101	
OEM-USC	24-Aug-2021	385738	BE	Longnose Sucker	393	773	900230000262560
OEM-USC	24-Aug-2021	385739	BE	White Sucker	246	174	900228000462903
OEM-USC	24-Aug-2021	385740	BE	Longnose Sucker	363	505	900230000263697
OEM-USC	24-Aug-2021	385741	BE	Large Scale Sucker	216	130	900228000463125
OEM-USC	24-Aug-2021	385742	BE	Longnose Sucker	236	137	900228000462432



Table 10. Continued (9 of 23).

Tag Number	ght (g)	ım) Weig	ength (mm)	Species	Method	Fish ID	Date	Site Name	
900228000462646	159	237		Longnose Sucker	BE	385743	24-Aug-2021	OEM-USC	
	99	209		Large Scale Sucker	BE	385744	24-Aug-2021	OEM-USC	
900228000462030	188	269		Bull Trout	BE	385745	24-Aug-2021	OEM-USC	
900228000462748	110	210		Longnose Sucker	BE	385746	24-Aug-2021	OEM-USC	
900228000462135	277	292		Walleye	BE	385747	24-Aug-2021	OEM-USC	
	0	70		Slimy Sculpin	BE	385748	24-Aug-2021	OEM-USC	
	6	87		Longnose Sucker	BE	385749	24-Aug-2021	OEM-USC	
900230000158738	341	344		Mountain Whitefish	BE	387982	1-Sep-2021	OEM-USC	
900228000462509	241	296		Mountain Whitefish	BE	387983	1-Sep-2021	OEM-USC	
	33	145		Mountain Whitefish	BE	387984	1-Sep-2021	OEM-USC	
900228000462724	176	278		Mountain Whitefish	BE	387985	1-Sep-2021	OEM-USC	
900228000462879	153	270		Mountain Whitefish	BE	387986	1-Sep-2021	OEM-USC	
900228000462858	152	243		Mountain Whitefish	BE	387987	1-Sep-2021	OEM-USC	
900230000266532	210	306		Mountain Whitefish	BE	387988	1-Sep-2021	OEM-USC	
900228000463219	136	257		Mountain Whitefish	BE	387989	1-Sep-2021	OEM-USC	
900230000158744	226	310		Mountain Whitefish	BE	387990	1-Sep-2021	OEM-USC	
900230000158796	300	335		Mountain Whitefish	BE	387991	1-Sep-2021	OEM-USC	
900228000438891	159	263		Mountain Whitefish	BE	387992	1-Sep-2021	OEM-USC	
900228000438704	255	290		Mountain Whitefish	BE	387993	1-Sep-2021	OEM-USC	
900230000262629	220	311		Mountain Whitefish	BE	387994	1-Sep-2021	OEM-USC	
900228000463148	175	290		Mountain Whitefish	BE	387995	1-Sep-2021	OEM-USC	
900230000159089	352	358		Mountain Whitefish	BE	387996	1-Sep-2021	OEM-USC	
900228000462005	197	266		Mountain Whitefish	BE	387997	1-Sep-2021	OEM-USC	
900228000462986	205	290		Mountain Whitefish	BE	387998	1-Sep-2021	OEM-USC	
900228000462588	178	280		Mountain Whitefish	BE	387999	1-Sep-2021	OEM-USC	
900228000465954	101	215		Mountain Whitefish	BE	388000	1-Sep-2021	OEM-USC	
900230000158824	234	303		Mountain Whitefish	BE	388001	1-Sep-2021	OEM-USC	
900228000463069	148	268		Mountain Whitefish	BE	388002	1-Sep-2021	OEM-USC	
900230000158111	234	306		Mountain Whitefish	BE	388003	1-Sep-2021	OEM-USC	
900228000462888	206	294		Mountain Whitefish	BE	388004	1-Sep-2021	OEM-USC	
900230000159162	284	309		Mountain Whitefish	BE	388005	1-Sep-2021	OEM-USC	
	465	359		Northern Pikeminnow	BE	388006	1-Sep-2021	OEM-USC	
900228000462743	158	280		Mountain Whitefish	BE	388007	1-Sep-2021	OEM-USC	
900230000159065	860	416		Large Scale Sucker	BE	388008	1-Sep-2021	OEM-USC	
900230000159311	307	306		Longnose Sucker	BE	388009	1-Sep-2021	OEM-USC	
900230000158846	306	330		Mountain Whitefish	BE	388010	1-Sep-2021	OEM-USC	
900230000159090	576	376		Longnose Sucker	BE	388011	1-Sep-2021	OEM-USC	
900230000158944	271	321		Mountain Whitefish	BE	388012	1-Sep-2021	OEM-USC	
900228000462407	171	241		Large Scale Sucker	BE	388013	1-Sep-2021	OEM-USC	
900226001222257	50	175		Mountain Whitefish	BE	388014	1-Sep-2021	OEM-USC	
900228000462287	130	255		Mountain Whitefish	BE	388015	1-Sep-2021	OEM-USC	
900228000463171	178	262		Longnose Sucker	BE	388016	1-Sep-2021	OEM-USC	
981098106071531	987	450		Large Scale Sucker	BE	388017	1-Sep-2021	OEM-USC	
900230000158911	201	303		Mountain Whitefish	BE	388018	1-Sep-2021	OEM-USC	
900230000124506	1310	461		Large Scale Sucker	BE	388019	1-Sep-2021	OEM-USC	
900230000159020	1014	445		Longnose Sucker	BE	388020	1-Sep-2021	OEM-USC	
900230000159245	730	398		Large Scale Sucker	BE	388021	1-Sep-2021	OEM-USC	
900230000158640	784	411		Walleye	BE	388022	1-Sep-2021	OEM-USC	



Table 10. Continued (10 of 23).

Site Name	Date	Fish ID	Method	Species Ler	ngth (mm)	Weight (g)	Tag Number
OEM-USC	1-Sep-2021	388023	BE	Large Scale Sucker	464	1192	900230000159037
OEM-USC	1-Sep-2021	388024	BE	Mountain Whitefish	162	43	900226001222343
OEM-USC	1-Sep-2021	388025	BE	Bull Trout	518	1701	900230000158819
OEM-USC	1-Sep-2021	388026	BE	Walleye	376	598	900230000159189
OEM-USC	1-Sep-2021	388027	BE	Longnose Sucker	334	366	
OEM-USC	1-Sep-2021	388028	BE	Mountain Whitefish	188	79	900226001222315
OEM-USC	1-Sep-2021	388029	BE	Longnose Sucker	254	195	900228000462081
OEM-USC	1-Sep-2021	388030	BE	Walleye	368	555	900230000159131
OEM-USC	1-Sep-2021	388031	BE	Large Scale Sucker	457	1169	900230000158976
OEM-USC	1-Sep-2021	388032	BE	Walleye	424	810	900230000159165
OEM-USC	1-Sep-2021	388033	BE	White Sucker	382	591	900230000158843
OEM-USC	1-Sep-2021	388034	BE	Large Scale Sucker	468	1139	900230000158725
OEM-USC	1-Sep-2021	388035	BE	Longnose Sucker	351	497	900230000158888
OEM-USC	1-Sep-2021	388036	BE	Large Scale Sucker	524	1689	900230000159080
OEM-USC	1-Sep-2021	388037	BE	Bull Trout	268	179	900228000462030
OEM-USC	1-Sep-2021	388038	BE	Walleye	401	714	900230000159276
OEM-USC	1-Sep-2021	388039	BE	Large Scale Sucker	403	741	900230000158098
OEM-USC	1-Sep-2021	388040	BE	Longnose Sucker	243	153	900228000465852
OEM-USC	1-Sep-2021	388041	BE	Large Scale Sucker	230	135	900228000463102
OEM-USC	1-Sep-2021	388042	BE	Large Scale Sucker	455	1030	900230000080516
OEM-USC	1-Sep-2021	388043	BE	White Sucker	365	649	900230000159219
OEM-USC	1-Sep-2021	388044	BE	White Sucker	258	185	900228000462900
OEM-USC	1-Sep-2021	388045	BE	Large Scale Sucker	394	788	900230000033045
OEM-USC	1-Sep-2021	388046	BE	Large Scale Sucker	458	1190	900230000159241
OEM-USC	1-Sep-2021	388047	BE	Large Scale Sucker	341	479	900230000158011
OEM-USC	1-Sep-2021	388048	BE	Large Scale Sucker	456	992	900230000158958
OEM-USC	1-Sep-2021	388049	BE	Longnose Sucker	210	100	900228000462666
OEM-USC	1-Sep-2021	388050	BE	White Sucker	434	950	900230000158820
OEM-USC	1-Sep-2021	388051	BE	Large Scale Sucker	468	1149	
OEM-USC	1-Sep-2021	388052	BE	Longnose Sucker	308	345	900230000159175
OEM-USC	1-Sep-2021	388053	BE	Northern Pikeminnow	197	83	
OEM-USC	1-Sep-2021	388054	BE	White Sucker	412	791	900230000158115
OEM-USC	1-Sep-2021	388055	BE	Large Scale Sucker	289	263	900228000438682
OEM-USC	1-Sep-2021	388056	BE	Large Scale Sucker	222	121	900228000462283
OEM-USC	1-Sep-2021	388057	BE	Large Scale Sucker	256	220	900228000462262
OEM-USC	1-Sep-2021	388058	BE	Longnose Sucker	248	173	900228000463012
OEM-USC	1-Sep-2021	388059	BE	Longnose Sucker	212	105	900228000462333
OEM-USC	1-Sep-2021	388060	BE	Longnose Sucker	204	89	900228000465343
OEM-USC	1-Sep-2021	388061	BE	Northern Pikeminnow	186	69	
OEM-USC	1-Sep-2021	388062	BE	Longnose Sucker	243	169	900228000462004
OEM-USC	15-Sep-2021	383761	BE	Mountain Whitefish	279	174	
OEM-USC	15-Sep-2021	383762	BE	Northern Pike	660	2079	900230000211763
OEM-USC	15-Sep-2021	383763	BE	Large Scale Sucker	436	1041	900230000269062
OEM-USC	15-Sep-2021	383764	BE	Longnose Sucker	387	674	900230000268321
OEM-USC	15-Sep-2021	383765	BE	Longnose Sucker	224	116	900228000460951
OEM-USC	15-Sep-2021	383766	BE	Mountain Whitefish	263	150	900228000464577
OEM-USC	15-Sep-2021	383767	BE	Mountain Whitefish	319	238	900230000268797
OEM-USC	15-Sep-2021	383768	BE	Mountain Whitefish	335	309	900230000205830



Table 10. Continued (11 of 23).

Site Name	Date	Fish ID	Method	Species Leng	gth (mm)	Weight (g)	Tag Number
OEM-USC	15-Sep-2021	383769	BE	Mountain Whitefish	225	113	900228000460813
OEM-USC	15-Sep-2021	383770	BE	Longnose Sucker	313	314	900230000269287
OEM-USC	15-Sep-2021	383771	BE	Mountain Whitefish	265	140	900228000460439
OEM-USC	15-Sep-2021	383772	BE	Mountain Whitefish	288	278	900228000460912
OEM-USC	15-Sep-2021	383773	BE	Mountain Whitefish	90	3	
OEM-USC	15-Sep-2021	383774	BE	Mountain Whitefish	250	133	900228000460515
OEM-USC	15-Sep-2021	383775	BE	Mountain Whitefish	264	179	900228000439153
OEM-USC	15-Sep-2021	383776	BE	Large Scale Sucker	404	893	900230000206704
OEM-USC	15-Sep-2021	383777	BE	Mountain Whitefish	270	207	900228000461823
OEM-USC	15-Sep-2021	383778	BE	Mountain Whitefish	280	191	900228000461795
OEM-USC	15-Sep-2021	383779	BE	Mountain Whitefish	270	143	900228000460478
OEM-USC	15-Sep-2021	383780	BE	Mountain Whitefish	157	38	900226001622171
OEM-USC	15-Sep-2021	383781	BE	Mountain Whitefish	325	268	900230000266567
OEM-USC	15-Sep-2021	383782	BE	Northern Pikeminnow	175	45	
PCR-BP01	26-Sep-2021	(blank)	EF	Longnose Dace	22	(blank)	(blank)
PCR-BP01	26-Sep-2021	(blank)	EF	Longnose Dace	23	(blank)	(blank)
PCR-BP01	26-Sep-2021	(blank)	EF	Longnose Dace	24	(blank)	(blank)
PCR-BP01	26-Sep-2021	(blank)	EF	Longnose Dace	25	(blank)	(blank)
PCR-BP01	26-Sep-2021	(blank)	EF	Longnose Dace	26	(blank)	(blank)
PCR-BP01	26-Sep-2021	(blank)	EF	Longnose Dace	27	(blank)	(blank)
PCR-BP01	26-Sep-2021	(blank)	EF	Longnose Dace	28	(blank)	(blank)
PCR-BP01	26-Sep-2021	(blank)	EF	Longnose Dace	30	(blank)	(blank)
PCR-BP01	26-Sep-2021	(blank)	EF	Longnose Dace	31	(blank)	(blank)
PCR-BP01	26-Sep-2021	(blank)	EF	Longnose Dace	35	(blank)	(blank)
PCR-BP01	26-Sep-2021	(blank)	EF	Longnose Dace	40	(blank)	(blank)
PCR-BP01	26-Sep-2021	(blank)	EF	Longnose Dace	41	(blank)	(blank)
PCR-BP01	25-Oct-2021	213320	EF	Slimy Sculpin	36	(blank)	
PCR-BP01	25-Oct-2021	213321	EF	Slimy Sculpin	61	2	
PCR-BP01	25-Oct-2021	213322	EF	Longnose Sucker	60	2	
PCR-BP01	25-Oct-2021	213323	EF	Prickly Sculpin	64	2	
PCR-BP01	25-Oct-2021	213324	EF	Longnose Sucker	75	3	
PCR-BP01	25-Oct-2021	213325	EF	Slimy Sculpin	69	4	
PCR-BP01	25-Oct-2021	213326	EF	Slimy Sculpin	76	4	
PCR-BP01	25-Oct-2021	213327	EF	Longnose Sucker	56	2	
PCR-BP01	25-Oct-2021	213328	EF	Longnose Sucker	60	2	
PCR-BP01	25-Oct-2021	213329	EF	Lake Chub	56	1	
PCR-BP01	25-Oct-2021	213330	EF	Longnose Sucker	55	2	
PCR-BP01	25-Oct-2021	213331	EF	Lake Chub	50	1	
PCR-BP01	25-Oct-2021	213332	EF	Longnose Sucker	60	2	
PCR-BP01	25-Oct-2021	213333	EF	Longnose Sucker	64	2	
PCR-BP01	25-Oct-2021	213334	EF	Longnose Sucker	59	2	
PCR-BP01	25-Oct-2021	213335	EF	Slimy Sculpin	61	1	
PCR-BP01	25-Oct-2021	213336	EF	Prickly Sculpin	40	(blank)	
PCR-BP01	25-Oct-2021	213337	EF	Slimy Sculpin		(blank)	
PCR-BP03	26-Sep-2021	(blank)	EF	Lake Chub		(blank)	(blank)
PCR-BP03	26-Sep-2021	(blank)	EF	Lake Chub		(blank)	(blank)
PCR-BP03	26-Sep-2021	(blank)	EF	Lake Chub		(blank)	(blank)
PCR-BP03	26-Sep-2021	(blank)	EF	Longnose Dace		(blank)	(blank)



Table 10. Continued (12 of 23).

Site Name	Date	Fish ID	Method	Species	Length (mm)	Weight (g)	Tag Number
PCR-BP03	26-Sep-2021	(blank)	EF	Longnose Dace		(blank)	(blank)
PCR-BP03	26-Sep-2021	(blank)	EF	Longnose Sucker		(blank)	(blank)
PCR-BP03	26-Sep-2021	(blank)	EF	Redside Shiner		(blank)	(blank)
PCR-BP03	26-Sep-2021	(blank)	EF	Slimy Sculpin		(blank)	(blank)
PCR-BP03	26-Sep-2021	(blank)	EF	White Sucker		(blank)	(blank)
PCR-BP03	25-Oct-2021	213278	EF	Large Scale Sucker	103	` '	(biaiik)
PCR-BP03	25-Oct-2021	213279	EF	Burbot	95		
PCR-BP03	25-Oct-2021	213280	EF	Slimy Sculpin	80		
PCR-BP03	25-Oct-2021	213281	EF	Longnose Sucker	80		
PCR-BP03	25-Oct-2021	213281	EF	Slimy Sculpin	73		
PCR-BP03	25-Oct-2021	213282	EF	Slimy Sculpin	73 71	3.5	
PCR-BP03	25-Oct-2021 25-Oct-2021	213283	EF	Longnose Sucker	67	3.3	
PCR-BP03	25-Oct-2021 25-Oct-2021		EF	0	68		
		213285		Longnose Sucker			
PCR-BP03	25-Oct-2021	213286	EF	Slimy Sculpin	63		
PCR-BP03	25-Oct-2021	213287	EF	Longnose Sucker	58		
PCR-BP03	25-Oct-2021	213288	EF	Longnose Sucker	53		
PCR-BP03	25-Oct-2021	213289	EF	Slimy Sculpin	35		
PCR-BP03	25-Oct-2021	213290	EF	Slimy Sculpin	42		
PCR-BP03	25-Oct-2021	213291	EF	Longnose Dace	41	1	
PCR-BP03	25-Oct-2021	213292	EF	Slimy Sculpin	36		
PCR-BP03	25-Oct-2021	213293	EF	Slimy Sculpin	40		
PCR-BP03	25-Oct-2021	213294	EF	Slimy Sculpin	35		
PCR-BP03	25-Oct-2021	213295	EF	Slimy Sculpin	34		
PCR-BP03	25-Oct-2021	213296	EF	Slimy Sculpin	35	0.5	
PCR-BP03	25-Oct-2021	213297	EF	Slimy Sculpin	29	(blank)	
PCR-BP03	25-Oct-2021	213298	EF	Sucker spp.	33	(blank)	
PCR-BP03	25-Oct-2021	213299	EF	Slimy Sculpin	36	0.5	
PCR-BP03	25-Oct-2021	213300	EF	Slimy Sculpin	32	0.5	
PCR-BP03	25-Oct-2021	213301	EF	Slimy Sculpin	35	0.5	
PCR-BP03	25-Oct-2021	213302	EF	Slimy Sculpin	41	1	
PCR-OCEF02	5-Aug-2021	208659	EF	Longnose Sucker	85	5	
PCR-OCEF02	5-Aug-2021	208660	EF	Spottail Shiner	54	1	
PCR-OCEF02	5-Aug-2021	208661	EF	Redside Shiner	87	7	
PCR-OCEF02	5-Aug-2021	208662	EF	Prickly Sculpin	52	1	
PCR-OCEF02	5-Aug-2021	208663	EF	Redside Shiner	98	10	
PCR-OCEF02	5-Aug-2021	208664	EF	Prickly Sculpin	52	1	
PCR-OCEF02	5-Aug-2021	208665	EF	Slimy Sculpin	42	1	
PCR-OCEF02	5-Aug-2021	208666	EF	Burbot	113	8	900226001221112
PCR-OCEF02	5-Aug-2021	208667	EF	Burbot	117	8	900226001617636
PCR-OCEF02	25-Oct-2021	213305	EF	Longnose Sucker	55		
PCR-OCEF02	25-Oct-2021	213306	EF	Longnose Sucker	57	2	
PCR-OCEF02	25-Oct-2021	213307	EF	Lake Chub	59		
PCR-OCEF02	25-Oct-2021	213308	EF	Longnose Dace	31	(blank)	
PCR-OCEF02	25-Oct-2021	213309	EF	Longnose Sucker	64	` '	
PCR-OCEF02	25-Oct-2021	213310	EF	Slimy Sculpin		(blank)	
PCR-OCEF02	25-Oct-2021	213311	EF	Longnose Dace		(blank)	
PCR-OCEF02	25-Oct-2021	213312	EF	Slimy Sculpin		(blank)	
PCR-OCEF02	25-Oct-2021	213313	EF	Lake Chub	54		



Table 10. Continued (13 of 23).

Site Name	Date	Fish ID	Method	Species Length (mm))	Weight (g)		Tag Number
PCR-OCEF02	25-Oct-2021	213314	EF	Lake Chub	54		2	
PCR-OCEF02	25-Oct-2021	213315	EF	Longnose Dace	34	(blank)		
PCR-OCEF02	25-Oct-2021	213316	EF	Longnose Dace	25	(blank)		
PCR-OCEF02	25-Oct-2021	213317	EF	Longnose Dace	29	(blank)		
PCR-OCEF02	25-Oct-2021	213318	EF	Longnose Dace	31	(blank)		
PCR-OCEF02	25-Oct-2021	213319	EF	Slimy Sculpin	36	(blank)		
PCR-OCEF03	5-Aug-2021	208752	EF	Longnose Dace	71		3	
PCR-OCEF03	5-Aug-2021	208753	EF	Longnose Dace	60		3	
PCR-OCEF03	5-Aug-2021	208754	EF	Slimy Sculpin	75		4	
PCR-OCEF03	5-Aug-2021	208755	EF	Longnose Dace	53		1	
PCR-OCEF03	5-Aug-2021	208756	EF	Longnose Dace	52		1	
PCR-OCEF03	5-Aug-2021	208757	EF	Longnose Sucker	32	(blank)		
PCR-OCEF03	5-Aug-2021	208758	EF	Slimy Sculpin	87	,	6	
PCR-OCEF03	5-Aug-2021	208759	EF	Longnose Dace	48		1	
PCR-OCEF03	5-Aug-2021	208760	EF	Longnose Dace	81		5	
PCR-OCEF03	5-Aug-2021	208761	EF	Longnose Dace	65		3	
PCR-OCEF03	5-Aug-2021	208762	EF	Longnose Dace	60		2	
PCR-OCEF03	5-Aug-2021	208763	EF	Longnose Dace	52		1	
PCR-OCEF03	25-Oct-2021	213268	EF	Slimy Sculpin	45		0.5	
PCR-OCEF03	25-Oct-2021	213269	EF	Slimy Sculpin	40		0.5	
PCR-OCEF03	25-Oct-2021	213270	EF	Slimy Sculpin		(blank)	0.5	
PCR-OCEF03	25-Oct-2021	213271	EF	Slimy Sculpin	63	(biaint)	2	
PCR-OCEF03	25-Oct-2021	213271	EF	Slimy Sculpin	40		0.5	
PCR-OCEF03	25-Oct-2021	213272	EF	Slimy Sculpin	36		0.5	
PCR-OCEF03	25-Oct-2021	213274	EF	Slimy Sculpin	65		2.5	
PCR-OCEF03	25-Oct-2021 25-Oct-2021	213274	EF	Longnose Sucker	51		1.5	
PCR-OCEF04	26-Oct-2021	213491	EF	9	33		0.5	
PCR-OCEF04				Slimy Sculpin	72			
	26-Oct-2021	213492	EF EF	Longnose Sucker	74		3	
PCR-OCEF04	26-Oct-2021	213493		Longnose Sucker			4	
PCR-OCEF04	26-Oct-2021	213494	EF	Large Scale Sucker	62		1.5	
PCR-OCEF04	26-Oct-2021	213495	EF	Redside Shiner	70		3	
PCR-OCEF04	26-Oct-2021	213496	EF	Large Scale Sucker	60	(1.1 1)	1	
PCR-OCEF04	26-Oct-2021	213497	EF	Longnose Dace		(blank)	4	
PCR-OCEF04	26-Oct-2021	213498	EF	Large Scale Sucker	47		1	
PCR-OCEF04	26-Oct-2021	213499	EF	Large Scale Sucker	52		0.5	
PCR-OCEF04	26-Oct-2021	213500	EF	Large Scale Sucker	92		7	
PCR-OCEF04	26-Oct-2021	213501	EF	Slimy Sculpin	73		3.5	
PCR-OCEF04	26-Oct-2021	213502	EF	Slimy Sculpin	72		3	
PCR-OCEF04	26-Oct-2021	213503	EF	Large Scale Sucker	60		1	
PCR-OCEF04	26-Oct-2021	213504	EF	Slimy Sculpin	62		1	
PCR-OCEF04	26-Oct-2021	213505	EF	Large Scale Sucker	56		0.5	
PCR-OCEF04	26-Oct-2021	213506	EF	Slimy Sculpin	4 0		0.5	
PCR-OCEF04	26-Oct-2021	213507	EF	Slimy Sculpin	42		0.5	
PCR-OCEF04	26-Oct-2021	213508	EF	Longnose Dace		(blank)		
PCR-OCEF04	26-Oct-2021	213509	EF	Large Scale Sucker	59		1.5	
PCR-OCEF04	26-Oct-2021	213510	EF	8	107		13.5	
PCR-OCEF04	26-Oct-2021	213511	EF	Large Scale Sucker	59		0.5	
PCR-OCEF04	26-Oct-2021	213512	EF	Slimy Sculpin	33		0.5	



Table 10. Continued (14 of 23).

Site Name	Date	Fish ID	Method	Species Lo	ength (mm)	Weight (g)	Tag Number
PCR-OCEF04	26-Oct-2021	213513	EF	Slimy Sculpin	62	1.5	
PCR-OCEF04	26-Oct-2021	213514	EF	Large Scale Sucker	55	1	
PCR-OCEF04	26-Oct-2021	213515	EF	Slimy Sculpin	41	(blank)	
PCR-OCEF04	26-Oct-2021	213516	EF	Slimy Sculpin	33	(blank)	
PCR-OCEF04	26-Oct-2021	213517	EF	Longnose Dace	63	1	
PCR-OCEF04	26-Oct-2021	213518	EF	Slimy Sculpin	69	2.5	
PCR-OCEF04	26-Oct-2021	213519	EF	Large Scale Sucker	59	1	
PCR-OCEF04	26-Oct-2021	213520	EF	Longnose Dace	32	(blank)	
PCR-OCEF04	26-Oct-2021	213521	EF	Slimy Sculpin	38	0.5	
PCR-OCEF04	26-Oct-2021	213522	EF	Longnose Dace	35	0.5	
PCR-OCEF04	26-Oct-2021	213523	EF	Large Scale Sucker	53	1	
PCR-OCEF04	26-Oct-2021	213524	EF	Slimy Sculpin	40	0.5	
PCR-OCEF05	5-Aug-2021	208732	EF	Slimy Sculpin	48	1	
PCR-OCEF05	5-Aug-2021	208733	EF	Slimy Sculpin	48	1	
PCR-OCEF05	5-Aug-2021	208734	EF	Slimy Sculpin	57	2	
PCR-OCEF05	5-Aug-2021	208735	EF	Prickly Sculpin		(blank)	
PCR-OCEF05	5-Aug-2021	208736	EF	Slimy Sculpin	61	2	
PCR-OCEF05	5-Aug-2021	208737	EF	Slimy Sculpin	74	3	
PCR-OCEF05	5-Aug-2021	208738	EF	Longnose Sucker	72	2	
PCR-OCEF05	5-Aug-2021	208739	EF	Slimy Sculpin	92	8	
PCR-OCEF05	5-Aug-2021	208740	EF	Slimy Sculpin	59	2	
PCR-OCEF05	5-Aug-2021	208741	EF	Slimy Sculpin	58	2	
PCR-OCEF05	5-Aug-2021	208742	EF	Slimy Sculpin	46	1	
PCR-OCEF05	5-Aug-2021	208743	EF	Slimy Sculpin	48	1	
PCR-OCEF05	5-Aug-2021	208744	EF	Slimy Sculpin		(blank)	
PCR-OCEF05	5-Aug-2021	208745	EF	Slimy Sculpin	50	(biains)	
PCR-OCEF05	5-Aug-2021	208746	EF	Slimy Sculpin	61	2	
PCR-OCEF05	5-Aug-2021	208747	EF	Slimy Sculpin		(blank)	
PCR-OCEF05	5-Aug-2021	208748	EF	Longnose Sucker	119	(biank) 19	
PCR-OCEF05	5-Aug-2021	208749	EF	Slimy Sculpin	46	1	
PCR-OCEF06	5-Aug-2021	208604	EF	Northern Pike	72	3	
PCR-OCEF06	5-Aug-2021	208605	EF	Northern Pike	113	11	900226001221069
PCR-OCEF06	5-Aug-2021	208606	EF	Prickly Sculpin	92	8	700220001221007
PCR-OCEF06	5-Aug-2021	208607	EF	Slimy Sculpin	65	3	
PCR-OCEF06	5-Aug-2021 5-Aug-2021	208608	EF	Troutperch		(blank)	
PCR-OCEF06	-	208609	EF	Longnose Dace	52	(biank) 1	
PCR-OCEF06	5-Aug-2021		EF EF	O	39	1	
	5-Aug-2021	208610		Longnose Sucker		1	
PCR-OCEF06	5-Aug-2021	208611	EF	Prickly Sculpin	43	1	
PCR-OCEF06	5-Aug-2021	208612	EF	Prickly Sculpin	43	1	
PCR-OCEF06	5-Aug-2021	208613	EF	Slimy Sculpin	48	1	
PCR-OCEF06	5-Aug-2021	208614	EF	Slimy Sculpin	63	2	
PCR-OCEF06	5-Aug-2021	208615	EF	Longnose Sucker	83	6	
PCR-OCEF06	5-Aug-2021	208616	EF	Slimy Sculpin		(blank)	
PCR-OCEF06	5-Aug-2021	208617	EF	Longnose Dace	77	5	
PCR-OCEF06	5-Aug-2021	208618	EF	Slimy Sculpin		(blank)	
PCR-OCEF06	5-Aug-2021	208619	EF	Slimy Sculpin	89	7	
PCR-OCEF06	5-Aug-2021	208620	EF	Longnose Dace		(blank)	
PCR-OCEF06	5-Aug-2021	208621	EF	Longnose Sucker	92	8	



Table 10. Continued (15 of 23).

Site Name	Date	Fish ID	Method	Species I	Length (mm)	Weight (g)	Tag Number
PCR-OCEF06	5-Aug-2021	208622	EF	Northern Pike	107	8	900226001221638
PCR-OCEF06	5-Aug-2021	208623	EF	Longnose Dace	67	2	
PCR-OCEF06	5-Aug-2021	208624	EF	Slimy Sculpin	52	1	
PCR-OCEF06	5-Aug-2021	208625	EF	Slimy Sculpin	50	(blank)	
PCR-OCEF06	5-Aug-2021	208626	EF	Slimy Sculpin	84		
PCR-OCEF06	5-Aug-2021	208627	EF	Slimy Sculpin	82	6	
PCR-OCEF06	5-Aug-2021	208628	EF	Slimy Sculpin	79	6	
PCR-OCEF06	5-Aug-2021	208629	EF	Slimy Sculpin	45	1	
PCR-OCEF06	5-Aug-2021	208630	EF	Slimy Sculpin	75		
PCR-OCEF06	5-Aug-2021	208631	EF	Slimy Sculpin	51	1	
PCR-OCEF06	5-Aug-2021	208632	EF	Slimy Sculpin	69	4	
PCR-OCEF06	5-Aug-2021	208633	EF	Burbot	268		900226001221126
PCR-OCEF06	5-Aug-2021	208634	EF	Burbot	140		900226001221055
PCR-OCEF06	5-Aug-2021	208635	EF	Burbot	137		900226001617805
PCR-OCEF06	5-Aug-2021	208636	EF	Burbot	126		900226001220698
PCR-OCEF06	5-Aug-2021	208637	EF	Burbot	125		900226001221006
PCR-OCEF06	5-Aug-2021	208638	EF	Burbot	146		900226001617858
PCR-OCEF06	5-Aug-2021	208639	EF	Burbot	136		900226001220619
PCR-OCEF06	5-Aug-2021	208640	EF	Burbot	134		,
PCR-OCEF06	5-Aug-2021	208641	EF	Burbot	139		900226001221096
PCR-OCEF06	5-Aug-2021	208642	EF	Burbot	137		900226001221602
PCR-OCEF06	5-Aug-2021	208643	EF	Slimy Sculpin		(blank)	, , , , , , , , , , , , , , , , , , , ,
PCR-OCEF06	5-Aug-2021	208644	EF	Prickly Sculpin	83	` '	
PCR-OCEF06	5-Aug-2021	208645	EF	Slimy Sculpin	46		
PCR-OCEF06	25-Oct-2021	213340	EF	Longnose Sucker	69		
PCR-OCEF06	25-Oct-2021	213341	EF	Redside Shiner		(blank)	
PCR-OCEF06	25-Oct-2021	213342	EF	Redside Shiner	85	` '	
PCR-OCEF06	25-Oct-2021	213343	EF	Redside Shiner	65		
PCR-OCEF06	25-Oct-2021	213344	EF	Redside Shiner	62		
PCR-OCEF06	25-Oct-2021	213345	EF	Redside Shiner		(blank)	
PCR-OCEF06	25-Oct-2021	213346	EF	Longnose Sucker	55		
PCR-OCEF06	25-Oct-2021	213347	EF	Longnose Sucker	60		
PCR-OCEF06	25-Oct-2021	213348	EF	Longnose Sucker		(blank)	
PCR-OCEF06	25-Oct-2021	213349	EF	Longnose Sucker	67	3	
PCR-OCEF06	25-Oct-2021	213350	EF	Lake Chub	90		
PCR-OCEF06	25-Oct-2021	213351	EF	Slimy Sculpin	60		
PCR-OCEF06	25-Oct-2021	213352	EF	Burbot	132		
PCR-OCEF07	5-Aug-2021	208683	EF	Longnose Dace		(blank)	
PCR-OCEF07	5-Aug-2021	208684	EF	Longnose Sucker		(blank)	
PCR-OCEF07	5-Aug-2021	208685	EF	Longnose Dace		(blank)	
PCR-OCEF07	5-Aug-2021	208686	EF	Longnose Sucker		(blank)	
PCR-OCEF07	5-Aug-2021	208687	EF	Longnose Dace		(blank)	
PCR-OCEF07	5-Aug-2021	208688	EF	Longnose Dace		(blank)	
PCR-OCEF07		208689	EF	Longnose Sucker	40	` '	
PCR-OCEF07	5-Aug-2021	208690	EF EF	Longnose Dace			
PCR-OCEF07	5-Aug-2021	208691	EF	Longnose Dace		(blank) (blank)	
	5-Aug-2021		EF EF	Q	53	` ,	
PCR-OCEF07	5-Aug-2021	208692		Longnose Dace			
PCR-OCEF07	5-Aug-2021	208693	EF	Longnose Dace	49	1	



Table 10. Continued (16 of 23).

Site Name	Date	Fish ID	Method	Species Length	n (mm)	Weight (g	g)	Tag Number
PCR-OCEF07	5-Aug-2021	208694	EF	Longnose Dace	41	(blank)		
PCR-OCEF07	5-Aug-2021	208695	EF	Slimy Sculpin	47	(blank)		
PCR-OCEF07	5-Aug-2021	208696	EF	Slimy Sculpin	48		1	
PCR-OCEF07	5-Aug-2021	208697	EF	Slimy Sculpin	62		2	
PCR-OCEF07	5-Aug-2021	208698	EF	Longnose Dace	53		1	
PCR-OCEF07	5-Aug-2021	208699	EF	Longnose Dace	25	(blank)		
PCR-OCEF07	5-Aug-2021	208700	EF	Longnose Dace	40	(blank)		
PCR-OCEF07	5-Aug-2021	208701	EF	Longnose Dace	43	(blank)		
PCR-OCEF07	5-Aug-2021	208702	EF	Longnose Dace	54		1	
PCR-OCEF07	5-Aug-2021	208703	EF	Longnose Dace	55		1	
PCR-OCEF07	5-Aug-2021	208704	EF	Slimy Sculpin	43		1	
PCR-OCEF07	5-Aug-2021	208705	EF	Longnose Dace	49		1	
PCR-OCEF07	5-Aug-2021	208706	EF	Longnose Dace	38	(blank)		
PCR-OCEF07	5-Aug-2021	208707	EF	Longnose Dace	44	(blank)		
PCR-OCEF07	5-Aug-2021	208708	EF	Slimy Sculpin	58		1	
PCR-OCEF07	5-Aug-2021	208709	EF	Slimy Sculpin	53		1	
PCR-OCEF07	5-Aug-2021	208710	EF	Slimy Sculpin	60		2	
PCR-OCEF07	5-Aug-2021	208711	EF	Longnose Dace	52		1	
PCR-OCEF07	5-Aug-2021	208712	EF	Slimy Sculpin	42	(blank)		
PCR-OCEF07	5-Aug-2021	208724	EF	Slimy Sculpin	56		1	
PCR-OCEF07	5-Aug-2021	208725	EF	Longnose Dace	48		1	
PCR-OCEF07	5-Aug-2021	208726	EF	Slimy Sculpin	45		1	
PCR-OCEF07	5-Aug-2021	208727	EF	Slimy Sculpin	49		1	
PCR-OCEF07	5-Aug-2021	208728	EF	Longnose Dace	50		1	
PCR-OCEF07	5-Aug-2021	208729	EF	Slimy Sculpin	44		1	
PCR-OCEF07	5-Aug-2021	208730	EF	Lake Chub	18	(blank)		
PCR-OCES01	5-Aug-2021	208468	ES	White Sucker	221		120	900228000465001
PCR-OCES01	31-Oct-2021	(blank)	ES	White Sucker	200		98	900228000461585
PCR-OCES03	4-Aug-2021	208669	ES	Walleye	408		762	900230000033856
PCR-OCES03	4-Aug-2021	208670	ES	White Sucker	400		826	900230000266665
PCR-OCES03	4-Aug-2021	208671	ES	Walleye	560		1922	900230000266582
PCR-OCES03	4-Aug-2021	208672	ES	White Sucker	326		439	900230000266619
PCR-OCES03	4-Aug-2021	208673	ES	Walleye	433		815	900230000266580
PCR-OCES03	4-Aug-2021	208674	ES	Yellow Perch	85		10	
PCR-OCES04	4-Aug-2021	208652	ES	Northern Pike	573		1535	900230000266518
PCR-OCES04	4-Aug-2021	208653	ES	White Sucker	452		1104	900230000266506
PCR-OCES04	4-Aug-2021	208654	ES	White Sucker	381		915	900230000266528
PCR-OCES04	4-Aug-2021	208655	ES	Yellow Perch	91		14	
PCR-OCES04	4-Aug-2021	208656	ES	Yellow Perch	125		27	
PCR-OCES04	4-Aug-2021	208657	ES	Walleye	572		1979	900230000266519
PCR-OCES04	4-Aug-2021	208658	ES	Yellow Perch	94		6	
PCR-OCES04	31-Oct-2021	(blank)	ES	Burbot	185		32	900226001221366
PCR-OCES04	31-Oct-2021	(blank)	ES	Mountain Whitefish	261		152	900228000679085
PCR-OCES04	31-Oct-2021	(blank)	ES	Mountain Whitefish	309		200	981098104939870
PCR-OCES04	31-Oct-2021	(blank)	ES	Mountain Whitefish	317		245	900230000268897
PCR-OCES05	5-Aug-2021	208461	ES	White Sucker	202		109	900228000465271
PCR-OCES05	5-Aug-2021	208462	ES	White Sucker	416		947	900230000266664
PCR-OCES05	5-Aug-2021	208463	ES	White Sucker	426		867	900230000266508



Table 10. Continued (17 of 23).

Site Name	Date	Fish ID	Method	Species Len	gth (mm) Weig	tht (g)	Tag Number
PCR-OCES05	5-Aug-2021	208464	ES	White Sucker	361	584	900230000266581
PCR-OCES05	5-Aug-2021	208465	ES	Longnose Sucker	254	213	900228000465541
PCR-OCES05	5-Aug-2021	208466	ES	White Sucker	379	677	900230000266592
PCR-OCES05	5-Aug-2021	208519	ES	Mountain Whitefish	282	180	900228000465861
PCR-OCES05	5-Aug-2021	208520	ES	Mountain Whitefish	363	352	900230000204503
PCR-OCES05	5-Aug-2021	208521	ES	Mountain Whitefish	315	244	900228000464528
PCR-OCES05	5-Aug-2021	208522	ES	Mountain Whitefish	252	193	900228000465834
PCR-OCES05	5-Aug-2021	208523	ES	Mountain Whitefish	410	600	900230000205164
PCR-OCES05	5-Aug-2021	208524	ES	Mountain Whitefish	275	173	900228000465675
PCR-OCES05	5-Aug-2021	208525	ES	Mountain Whitefish	351	344	900230000266523
PCR-OCES05	5-Aug-2021	208526	ES	Mountain Whitefish	329	298	900230000269571
PCR-OCES05	5-Aug-2021	208527	ES	Longnose Sucker	455	1124	900230000266536
PCR-OCES05	5-Aug-2021	208529	ES	Longnose Sucker	411	720	900230000266511
PCR-OCES05	5-Aug-2021	208530	ES	White Sucker	381	772	900230000266584
PCR-OCES05	31-Oct-2021	(blank)	ES	Longnose Sucker	42	0	
PCR-OCES05	31-Oct-2021	(blank)	ES	Longnose Sucker	43	1	
PCR-OCES05	31-Oct-2021	(blank)	ES	Longnose Sucker	46	1	
PCR-OCES05	31-Oct-2021	(blank)	ES	Longnose Sucker	54	2	
PCR-OCES05	31-Oct-2021	(blank)	ES	Longnose Sucker	54	3	
PCR-OCES05	31-Oct-2021	(blank)	ES	Mountain Whitefish	278	179	900228000461976
PCR-OCES05	31-Oct-2021	(blank)	ES	Redside Shiner	29	0	
PCR-OCES05	31-Oct-2021	(blank)	ES	Redside Shiner	30	0	
PCR-OCES05	31-Oct-2021	(blank)	ES	Redside Shiner	31	0	
PCR-OCES05	31-Oct-2021	(blank)	ES	Redside Shiner	32	0	
PCR-OCES05	31-Oct-2021	(blank)	ES	Redside Shiner	42	1	
PCR-OCES05	31-Oct-2021	(blank)	ES	White Sucker	53	2	
PCR-OCES06	5-Aug-2021	208450	ES	Mountain Whitefish	331	253	900230000269571
PCR-OCES06	5-Aug-2021	208451	ES	Mountain Whitefish	308	265	900230000266504
PCR-OCES06	5-Aug-2021	208452	ES	Mountain Whitefish	307	257	900230000266533
PCR-OCES06	5-Aug-2021	208489	ES	Mountain Whitefish	358 (blan	k)	900230000266521
PCR-OCES06	5-Aug-2021	208490	ES	Mountain Whitefish	269	181	900228000464916
PCR-OCES06	5-Aug-2021	208491	ES	Mountain Whitefish	306	210	900230000266516
PCR-OCES06	5-Aug-2021	208492	ES	Mountain Whitefish	261	168	900228000464813
PCR-OCES06	5-Aug-2021	208493	ES	Mountain Whitefish	298	219	900230000266579
PCR-OCES06	5-Aug-2021	208494	ES	Mountain Whitefish	268	195	900228000465605
PCR-OCES06	5-Aug-2021	208495	ES	Mountain Whitefish	320	258	900230000266522
PCR-OCES06	5-Aug-2021	208496	ES	Mountain Whitefish	329	309	900230000266585
PCR-OCES06	5-Aug-2021	208497	ES	Mountain Whitefish	305	245	900230000266589
PCR-OCES06	5-Aug-2021	208498	ES	Mountain Whitefish	331	270	900230000266502
PCR-OCES06	5-Aug-2021	208499	ES	Mountain Whitefish	308	224	900230000266514
PCR-OCES06	5-Aug-2021	208500	ES	Mountain Whitefish	340	340	900230000266527
PCR-OCES06	5-Aug-2021	208501	ES	Mountain Whitefish	330	281	900230000266526
PCR-OCES06	5-Aug-2021	208502	ES	Longnose Sucker	408	806	900230000205609
PCR-OCES06	5-Aug-2021	208503	ES	Longnose Sucker	389	702	900230000206671
PCR-OCES06	5-Aug-2021	208504	ES	Mountain Whitefish	280	287	900228000464762
PCR-OCES06	5-Aug-2021	208505	ES	White Sucker	430	982	900230000266586
PCR-OCES06	5-Aug-2021	208506	ES	White Sucker	424	981	900230000266596
PCR-OCES06	5-Aug-2021	208507	ES	Longnose Sucker	496 (blan		900230000266583



Table 10. Continued (18 of 23).

Pour	Table 10.	Continued (18 of	25).					
PCR-OCES06 5-Aug-2021 208510 ES White Sucker 215 199 90022800046784	Site Name	Date	Fish ID	Method	Species L	ength (mm)	Weight (g)	Tag Number
DCR OCES06 S. Aug. 2021 208510 ES White Sucker 245 199 900228000465437 DCR-OCES06 31-Oce-2021 (blank) ES Lake Chub 57 2 DCR-OCTS506 31-Oce-2021 (blank) ES Large Scale Sucker 52 1 DCR-OCTS506 31-Oce-2021 (blank) TS Large Scale Sucker 52 1 DCR-OCTS506 31-Oce-2021 (blank) TS Large Scale Sucker 53 2 DCR-OCTS506 31-Oce-2021 (blank) ES Mountain Whitefish 275 166 90022800046298 DCR-OCES06 31-Oce-2021 (blank) ES Mountain Whitefish 275 166 90022800046298 DCR-OCES06 31-Oce-2021 (blank) ES Mountain Whitefish 220 0 DCR-OCES06 31-Oce-2021 (blank) ES Redside Shiner 20 0 DCR-OCES06 31-Oce-2021 (blank) ES Redside Shiner 24 0 DCR-OCES06 31-Oce-2021 (blank) ES Redside Shiner 34 0 DCR-OCES06 31-Oce-2021 (blank) ES Redside Shiner 34 0 DCR-OCES06 31-Oce-2021 (blank) ES Redside Shiner 35 0 DCR-OCES06 31-Oce-2021 (blank) ES Redside Shiner 39 0 DCR-OCES06 31-Oce-2021 (blank) ES Setale Shiner 30 0 0 DCR-OCES06 31-Oce-2021 (blank) ES Setale Shiner 30 0 0	PCR-OCES06	5-Aug-2021	208508	ES	White Sucker	335	450	900230000266595
PCR OCTS806	PCR-OCES06	5-Aug-2021	208509	ES	White Sucker	203	206	900228000464784
PCR OCES06	PCR-OCES06	5-Aug-2021	208510	ES	White Sucker	245	199	900228000465437
PCR-OCES06	PCR-OCES06	31-Oct-2021	(blank)	ES	Lake Chub	57	2	
PCR-OCES06 31-Oct-2021 (blank) ES Large Scale Sucker 53 2 PCR-OCES06 31-Oct-2021 (blank) FS Mountain Whitefish 316 268 900230000269215 PCR-OCES06 31-Oct-2021 (blank) FS Redside Shiner 20 0 PCR-OCES06 31-Oct-2021 (blank) FS Redside Shiner 24 0 PCR-OCES06 31-Oct-2021 (blank) FS Redside Shiner 26 0 PCR-OCES06 31-Oct-2021 (blank) FS Redside Shiner 31 0 PCR-OCES06 31-Oct-2021 (blank) FS Redside Shiner 31 0 PCR-OCES06 31-Oct-2021 (blank) FS Redside Shiner 35 1 PCR-OCES06 31-Oct-2021 (blank) FS Redside Shiner 39 1 PCR-OCES06 31-Oct-2021 (blank) FS Redside Shiner 39 1 PCR-OCES07 5-Aug-2021 208470 FS Mountain Whitefish 300 198 900230000266524 PCR-OCES07 5-Aug-2021 208471 FS Mountain Whitefish 300 218 900230000266534 PCR-OCES07 5-Aug-2021 208475 FS Mountain Whitefish 316 24 900230000266505 PCR-OCES07 5-Aug-2021 208476 FS Mountain Whitefis	PCR-OCES06	31-Oct-2021	(blank)	ES	Large Scale Sucker	40	3	
PCR OCES66	PCR-OCES06	31-Oct-2021	(blank)	ES	Large Scale Sucker	52	1	
PCR-OCES06 31-Oct-2021 (blank) ES Mountain Whitefish 316 268 900230000269213 PCR-OCES06 31-Oct-2021 (blank) ES Redside Shiner 20 0 PCR-OCES06 31-Oct-2021 (blank) ES Redside Shiner 24 0 PCR-OCES06 31-Oct-2021 (blank) ES Redside Shiner 26 0 PCR-OCES06 31-Oct-2021 (blank) ES Redside Shiner 31 0 PCR-OCES06 31-Oct-2021 (blank) ES Redside Shiner 32 0 PCR-OCES06 31-Oct-2021 (blank) ES Redside Shiner 34 0 PCR-OCES06 31-Oct-2021 (blank) ES Redside Shiner 39 0 PCR-OCES06 31-Oct-2021 (blank) ES Redside Shiner 40 1 PCR-OCES06 31-Oct-2021 (blank) ES Redside Shiner 63 2 PCR-OCES06 31-Oct-2021 (blank	PCR-OCES06	31-Oct-2021	(blank)	ES	Large Scale Sucker	53	2	
PCR-OCES06 31-Oct-2021 (blank) ES Redside Shiner 20 0 PCR-OCES06 31-Oct-2021 (blank) ES Redside Shiner 24 0 PCR-OCES06 31-Oct-2021 (blank) ES Redside Shiner 26 0 PCR-OCES06 31-Oct-2021 (blank) ES Redside Shiner 32 0 PCR-OCES06 31-Oct-2021 (blank) ES Redside Shiner 32 0 PCR-OCES06 31-Oct-2021 (blank) ES Redside Shiner 34 0 PCR-OCES06 31-Oct-2021 (blank) ES Redside Shiner 35 0 PCR-OCES06 31-Oct-2021 (blank) ES Redside Shiner 35 0 PCR-OCES06 31-Oct-2021 (blank) ES Redside Shiner 40 1 PCR-OCES06 31-Oct-2021 (blank) ES Redside Shiner 53 1 PCR-OCES06 31-Oct-2021 (blank) ES R	PCR-OCES06	31-Oct-2021	(blank)	ES	Mountain Whitefish	275	166	900228000460298
PCR-OCES06 31-Oct-2021 (blank) ES Redside Shiner 22 0 PCR-OCES06 31-Oct-2021 (blank) LS Redside Shiner 24 0 PCR-OCES06 31-Oct-2021 (blank) ES Redside Shiner 31 0 PCR-OCES06 31-Oct-2021 (blank) ES Redside Shiner 32 0 PCR-OCES06 31-Oct-2021 (blank) ES Redside Shiner 34 0 PCR-OCES06 31-Oct-2021 (blank) ES Redside Shiner 35 0 PCR-OCES06 31-Oct-2021 (blank) ES Redside Shiner 39 0 PCR-OCES06 31-Oct-2021 (blank) ES Redside Shiner 40 1 PCR-OCES06 31-Oct-2021 (blank) ES Redside Shiner 63 2 PCR-OCES06 31-Oct-2021 (blank) ES Redside Shiner 69 5 PCR-OCES06 31-Oct-2021 (blank) ES R	PCR-OCES06	31-Oct-2021	(blank)	ES	Mountain Whitefish	316	268	900230000269213
PCR-OCES06 31-Oct-2021 (blank) ES Redside Shiner 24 0 PCR-OCES06 31-Oct-2021 (blank) ES Redside Shiner 26 0 PCR-OCES06 31-Oct-2021 (blank) ES Redside Shiner 31 0 PCR-OCES06 31-Oct-2021 (blank) ES Redside Shiner 32 0 PCR-OCES06 31-Oct-2021 (blank) ES Redside Shiner 34 0 PCR-OCES06 31-Oct-2021 (blank) ES Redside Shiner 35 0 PCR-OCES06 31-Oct-2021 (blank) ES Redside Shiner 39 0 PCR-OCES06 31-Oct-2021 (blank) ES Redside Shiner 53 1 PCR-OCES06 31-Oct-2021 (blank) ES Redside Shiner 63 2 PCR-OCES06 31-Oct-2021 (blank) ES Redside Shiner 69 5 PCR-OCES06 31-Oct-2021 (blank) ES S	PCR-OCES06	31-Oct-2021	(blank)	ES	Redside Shiner	20	0	
PCR-OCLES06 31-Oct-2021 (blank) ES Redside Shiner 31 0	PCR-OCES06	31-Oct-2021	(blank)	ES	Redside Shiner	22	0	
PCR-OCES06 31-Oct-2021 (blank) ES Redside Shiner 31 0 PCR-OCES06 31-Oct-2021 (blank) ES Redside Shiner 34 0 PCR-OCES06 31-Oct-2021 (blank) ES Redside Shiner 34 0 PCR-OCES06 31-Oct-2021 (blank) ES Redside Shiner 35 0 PCR-OCES06 31-Oct-2021 (blank) ES Redside Shiner 39 0 PCR-OCES06 31-Oct-2021 (blank) ES Redside Shiner 40 1 PCR-OCES06 31-Oct-2021 (blank) ES Redside Shiner 63 2 PCR-OCES06 31-Oct-2021 (blank) ES Redside Shiner 69 5 PCR-OCES06 31-Oct-2021 (blank) ES Redside Shiner 39 1 PCR-OCES06 31-Oct-2021 (blank) ES Redside Shiner 39 1 PCR-OCES06 31-Oct-2021 (blank) ES S	PCR-OCES06	31-Oct-2021	(blank)	ES	Redside Shiner	24	0	
PCR-OCES06 31-Oct-2021 (blank) ES Redside Shiner 32 0 PCR-OCES06 31-Oct-2021 (blank) ES Redside Shiner 34 0 PCR-OCES06 31-Oct-2021 (blank) ES Redside Shiner 35 0 PCR-OCES06 31-Oct-2021 (blank) ES Redside Shiner 39 0 PCR-OCES06 31-Oct-2021 (blank) ES Redside Shiner 40 1 PCR-OCES06 31-Oct-2021 (blank) ES Redside Shiner 53 1 PCR-OCES06 31-Oct-2021 (blank) ES Redside Shiner 69 5 PCR-OCES06 31-Oct-2021 (blank) ES Redside Shiner 69 5 PCR-OCES06 31-Oct-2021 (blank) ES Redside Shiner 69 5 PCR-OCES06 31-Oct-2021 (blank) ES Redside Shiner 39 1 PCR-OCES06 31-Oct-2021 (blank) ES S	PCR-OCES06	31-Oct-2021	(blank)	ES	Redside Shiner	26	0	
PCR-OCES06 31-Oct-2021 (blank) ES Redside Shiner 34 0 PCR-OCES06 31-Oct-2021 (blank) ES Redside Shiner 35 0 PCR-OCES06 31-Oct-2021 (blank) ES Redside Shiner 39 0 PCR-OCES06 31-Oct-2021 (blank) ES Redside Shiner 40 1 PCR-OCES06 31-Oct-2021 (blank) ES Redside Shiner 63 2 PCR-OCES06 31-Oct-2021 (blank) ES Redside Shiner 69 5 PCR-OCES06 31-Oct-2021 (blank) ES Redside Shiner 69 5 PCR-OCES06 31-Oct-2021 (blank) ES Spottail Shiner 39 1 PCR-OCES06 31-Oct-2021 (blank) ES Mountain Whitefish 342 307 900230000266524 PCR-OCES07 5-Aug-2021 208470 ES Mountain Whitefish 300 18 90023000026527 PCR-OCES07 <t< td=""><td>PCR-OCES06</td><td>31-Oct-2021</td><td>(blank)</td><td>ES</td><td>Redside Shiner</td><td>31</td><td>0</td><td></td></t<>	PCR-OCES06	31-Oct-2021	(blank)	ES	Redside Shiner	31	0	
PCR-OCES06 31-Oct-2021 (blank) ES Redside Shiner 35 0 PCR-OCES06 31-Oct-2021 (blank) ES Redside Shiner 39 0 PCR-OCES06 31-Oct-2021 (blank) ES Redside Shiner 40 1 PCR-OCES06 31-Oct-2021 (blank) ES Redside Shiner 63 2 PCR-OCES06 31-Oct-2021 (blank) ES Redside Shiner 69 5 PCR-OCES06 31-Oct-2021 (blank) ES Redside Shiner 69 5 PCR-OCES06 31-Oct-2021 (blank) ES Spottail Shiner 85 6 PCR-OCES06 31-Oct-2021 (blank) ES Spottail Shiner 85 6 PCR-OCES07 5-Aug-2021 208469 ES Mountain Whitefish 342 307 900230000266524 PCR-OCES07 5-Aug-2021 208471 ES Mountain Whitefish 300 198 90023000026538 PCR-OCES07 <t< td=""><td>PCR-OCES06</td><td>31-Oct-2021</td><td>(blank)</td><td>ES</td><td>Redside Shiner</td><td>32</td><td>0</td><td></td></t<>	PCR-OCES06	31-Oct-2021	(blank)	ES	Redside Shiner	32	0	
PCR-OCES06 31-Oct-2021 (blank) ES Redside Shiner 39 0 PCR-OCES06 31-Oct-2021 (blank) ES Redside Shiner 40 1 PCR-OCES06 31-Oct-2021 (blank) ES Redside Shiner 63 2 PCR-OCES06 31-Oct-2021 (blank) ES Redside Shiner 69 5 PCR-OCES06 31-Oct-2021 (blank) ES Spottail Shiner 39 1 PCR-OCES07 5-Aug-2021 208470 ES Mountain Whitefish 342 307 90023000026524 PCR-OCES07 5-Aug-2021 208471 ES Mountain Whitefish 274 167 900228000464534 PCR-OCES07	PCR-OCES06	31-Oct-2021	(blank)	ES	Redside Shiner	34	0	
PCR-OCES06 31-Oct-2021 (blank) ES Redside Shiner 40 1 PCR-OCES06 31-Oct-2021 (blank) ES Redside Shiner 53 1 PCR-OCES06 31-Oct-2021 (blank) ES Redside Shiner 63 2 PCR-OCES06 31-Oct-2021 (blank) ES Redside Shiner 69 5 PCR-OCES06 31-Oct-2021 (blank) ES Spottail Shiner 39 1 PCR-OCES06 31-Oct-2021 (blank) ES Spottail Shiner 85 6 PCR-OCES07 5-Aug-2021 208469 ES Mountain Whitefish 342 307 9002230000266524 PCR-OCES07 5-Aug-2021 208471 ES Mountain Whitefish 300 198 900230000266538 PCR-OCES07 5-Aug-2021 208473 ES Mountain Whitefish 300 218 90023000026658 PCR-OCES07 5-Aug-2021 208474 ES Mountain Whitefish 310 229 9	PCR-OCES06	31-Oct-2021	(blank)	ES	Redside Shiner	35	0	
PCR-OCES06 31-Oct-2021 (blank) ES Redside Shiner 53 1 PCR-OCES06 31-Oct-2021 (blank) ES Redside Shiner 63 2 PCR-OCES06 31-Oct-2021 (blank) ES Redside Shiner 69 5 PCR-OCES06 31-Oct-2021 (blank) ES Spottail Shiner 39 1 PCR-OCES06 31-Oct-2021 (blank) ES Spottail Shiner 85 6 PCR-OCES07 5-Aug-2021 208469 ES Mountain Whitefish 342 307 900230000266524 PCR-OCES07 5-Aug-2021 208470 ES Mountain Whitefish 300 198 900230000266538 PCR-OCES07 5-Aug-2021 208471 ES Mountain Whitefish 274 167 90022800046557 PCR-OCES07 5-Aug-2021 208473 ES Mountain Whitefish 300 218 90022800046834 PCR-OCES07 5-Aug-2021 208474 ES Mountain Whitefish 310 <td>PCR-OCES06</td> <td>31-Oct-2021</td> <td>(blank)</td> <td>ES</td> <td>Redside Shiner</td> <td>39</td> <td>0</td> <td></td>	PCR-OCES06	31-Oct-2021	(blank)	ES	Redside Shiner	39	0	
PCR-OCES06 31-Oct-2021 (blank) ES Redside Shiner 63 2 PCR-OCES06 31-Oct-2021 (blank) ES Redside Shiner 69 5 PCR-OCES06 31-Oct-2021 (blank) ES Spottail Shiner 39 1 PCR-OCES06 31-Oct-2021 (blank) ES Spottail Shiner 39 1 PCR-OCES07 5-Aug-2021 208469 ES Mountain Whitefish 342 307 900230000266524 PCR-OCES07 5-Aug-2021 208470 ES Mountain Whitefish 300 198 900230000266538 PCR-OCES07 5-Aug-2021 208471 ES Mountain Whitefish 274 167 900228000466557 PCR-OCES07 5-Aug-2021 208472 ES Mountain Whitefish 300 218 90023000026850 PCR-OCES07 5-Aug-2021 208474 ES Mountain Whitefish 206 84 900223000026850 PCR-OCES07 5-Aug-2021 208475 ES Mount	PCR-OCES06	31-Oct-2021	(blank)	ES	Redside Shiner	40	1	
PCR-OCES06 31-Oct-2021 (blank) ES Redside Shiner 69 5 PCR-OCES06 31-Oct-2021 (blank) ES Spottail Shiner 39 1 PCR-OCES06 31-Oct-2021 (blank) ES Spottail Shiner 85 6 PCR-OCES07 5-Aug-2021 208469 ES Mountain Whitefish 342 307 90023000026524 PCR-OCES07 5-Aug-2021 208470 ES Mountain Whitefish 300 198 90023000026538 PCR-OCES07 5-Aug-2021 208471 ES Mountain Whitefish 274 167 900228000465577 PCR-OCES07 5-Aug-2021 208472 ES Mountain Whitefish 300 218 90023000026577 PCR-OCES07 5-Aug-2021 208473 ES Mountain Whitefish 300 218 900230000268505 PCR-OCES07 5-Aug-2021 208475 ES Mountain Whitefish 310 229 900230000266528 PCR-OCES07 5-Aug-2021 208476	PCR-OCES06	31-Oct-2021	(blank)	ES	Redside Shiner	53	1	
PCR-OCES06 31-Oct-2021 (blank) ES Spottail Shiner 39 1 PCR-OCES06 31-Oct-2021 (blank) ES Spottail Shiner 85 6 PCR-OCES07 5-Aug-2021 208469 ES Mountain Whitefish 342 307 900230000266524 PCR-OCES07 5-Aug-2021 208470 ES Mountain Whitefish 300 198 900230000266588 PCR-OCES07 5-Aug-2021 208471 ES Mountain Whitefish 274 167 900228000465577 PCR-OCES07 5-Aug-2021 208472 ES Mountain Whitefish 300 218 90023000026577 PCR-OCES07 5-Aug-2021 208473 ES Mountain Whitefish 206 84 900228000464834 PCR-OCES07 5-Aug-2021 208474 ES Mountain Whitefish 310 229 900230000268505 PCR-OCES07 5-Aug-2021 208476 ES Mountain Whitefish 310 213 900228000464710 PCR-OCES07 5	PCR-OCES06	31-Oct-2021	(blank)	ES	Redside Shiner	63	2	
PCR-OCES06 31-Oct-2021 (blank) ES Spottail Shiner 39 1 PCR-OCES06 31-Oct-2021 (blank) ES Spottail Shiner 85 6 PCR-OCES07 5-Aug-2021 208469 ES Mountain Whitefish 342 307 900230000266524 PCR-OCES07 5-Aug-2021 208470 ES Mountain Whitefish 300 198 900230000266588 PCR-OCES07 5-Aug-2021 208471 ES Mountain Whitefish 300 218 9002300002617400 PCR-OCES07 5-Aug-2021 208472 ES Mountain Whitefish 300 218 9002300002617400 PCR-OCES07 5-Aug-2021 208473 ES Mountain Whitefish 310 229 900230000268505 PCR-OCES07 5-Aug-2021 208475 ES Mountain Whitefish 310 229 900230000268505 PCR-OCES07 5-Aug-2021 208476 ES Mountain Whitefish 310 213 900228000464710 PCR-OCES07 <	PCR-OCES06	31-Oct-2021	(blank)	ES	Redside Shiner	69	5	
PCR-OCES06 31-Oct-2021 (blank) ES Spottail Shiner 85 6 PCR-OCES07 5-Aug-2021 208469 ES Mountain Whitefish 342 307 900230000266524 PCR-OCES07 5-Aug-2021 208470 ES Mountain Whitefish 300 198 900230000266538 PCR-OCES07 5-Aug-2021 208471 ES Mountain Whitefish 274 167 900228000465577 PCR-OCES07 5-Aug-2021 208472 ES Mountain Whitefish 300 218 900230000211400 PCR-OCES07 5-Aug-2021 208473 ES Mountain Whitefish 300 218 900230000268505 PCR-OCES07 5-Aug-2021 208474 ES Mountain Whitefish 310 229 900230000268505 PCR-OCES07 5-Aug-2021 208476 ES Mountain Whitefish 315 (blank) 90023000026658 PCR-OCES07 5-Aug-2021 208478 ES Mountain Whitefish 334 311 900228000464710 PCR-	PCR-OCES06	31-Oct-2021	(blank)	ES	Spottail Shiner	39	1	
PCR-OCES07 5-Aug-2021 208470 ES Mountain Whitefish 300 198 900230000266538 PCR-OCES07 5-Aug-2021 208471 ES Mountain Whitefish 274 167 900228000465577 PCR-OCES07 5-Aug-2021 208472 ES Mountain Whitefish 300 218 900230000211400 PCR-OCES07 5-Aug-2021 208473 ES Mountain Whitefish 206 84 900228000464834 PCR-OCES07 5-Aug-2021 208474 ES Mountain Whitefish 310 229 900230000268505 PCR-OCES07 5-Aug-2021 208475 ES Mountain Whitefish 315 (blank) 900230000266525 PCR-OCES07 5-Aug-2021 208476 ES Mountain Whitefish 334 311 900228000464710 PCR-OCES07 5-Aug-2021 208478 ES Mountain Whitefish 234 116 900228000466525 PCR-OCES07 31-Oct-2021 (blank) ES Longnose Sucker 44 1 1 PC	PCR-OCES06	31-Oct-2021	(blank)	ES	Spottail Shiner	85	6	
PCR-OCES07 5-Aug-2021 208471 ES Mountain Whitefish 274 167 900228000465577 PCR-OCES07 5-Aug-2021 208472 ES Mountain Whitefish 300 218 900230000211400 PCR-OCES07 5-Aug-2021 208473 ES Mountain Whitefish 206 84 900228000464834 PCR-OCES07 5-Aug-2021 208474 ES Mountain Whitefish 310 229 900230000268505 PCR-OCES07 5-Aug-2021 208475 ES Mountain Whitefish 300 213 900228000464710 PCR-OCES07 5-Aug-2021 208476 ES Mountain Whitefish 300 213 900228000464710 PCR-OCES07 5-Aug-2021 208477 ES Mountain Whitefish 334 311 900228000464678 PCR-OCES07 5-Aug-2021 (blank) ES Longnose Sucker 44 1 PCR-OCES07 31-Oct-2021 (blank) ES Mountain Whitefish 98 8 PCR-OCES07 <t< td=""><td>PCR-OCES07</td><td>5-Aug-2021</td><td>` '</td><td>ES</td><td>•</td><td>342</td><td>307</td><td>900230000266524</td></t<>	PCR-OCES07	5-Aug-2021	` '	ES	•	342	307	900230000266524
PCR-OCES07 5-Aug-2021 208472 ES Mountain Whitefish 300 218 900230000211400 PCR-OCES07 5-Aug-2021 208473 ES Mountain Whitefish 206 84 900228000464834 PCR-OCES07 5-Aug-2021 208474 ES Mountain Whitefish 310 229 900230000268505 PCR-OCES07 5-Aug-2021 208475 ES Mountain Whitefish 300 213 90023000056658 PCR-OCES07 5-Aug-2021 208476 ES Mountain Whitefish 300 213 900228000464710 PCR-OCES07 5-Aug-2021 208478 ES Mountain Whitefish 334 311 90022800046678 PCR-OCES07 5-Aug-2021 (blank) ES Mountain Whitefish 228 116 900228000464678 PCR-OCES07 31-Oct-2021 (blank) ES Longnose Sucker 44 1 PCR-OCES07 31-Oct-2021 (blank) ES Mountain Whitefish 98 8 PCR-OCES07 <t< td=""><td>PCR-OCES07</td><td>5-Aug-2021</td><td>208470</td><td>ES</td><td>Mountain Whitefish</td><td>300</td><td>198</td><td>900230000266538</td></t<>	PCR-OCES07	5-Aug-2021	208470	ES	Mountain Whitefish	300	198	900230000266538
PCR-OCES07 5-Aug-2021 208472 ES Mountain Whitefish 300 218 900230000211400 PCR-OCES07 5-Aug-2021 208473 ES Mountain Whitefish 206 84 900228000464834 PCR-OCES07 5-Aug-2021 208474 ES Mountain Whitefish 310 229 900230000268505 PCR-OCES07 5-Aug-2021 208475 ES Mountain Whitefish 315 (blank) 90023000056658 PCR-OCES07 5-Aug-2021 208476 ES Mountain Whitefish 300 213 900228000464710 PCR-OCES07 5-Aug-2021 208477 ES Mountain Whitefish 334 311 900228000466712 PCR-OCES07 5-Aug-2021 208478 ES Mountain Whitefish 228 116 900228000464678 PCR-OCES07 31-Oct-2021 (blank) ES Longnose Sucker 44 1 PCR-OCES07 31-Oct-2021 (blank) ES Mountain Whitefish 98 8 PCR-OCES07 31-Oct-2021	PCR-OCES07	5-Aug-2021	208471	ES	Mountain Whitefish	274	167	900228000465577
PCR-OCES07 5-Aug-2021 208474 ES Mountain Whitefish 310 229 900230000268505 PCR-OCES07 5-Aug-2021 208475 ES Mountain Whitefish 315 (blank) 90023000056658 PCR-OCES07 5-Aug-2021 208476 ES Mountain Whitefish 300 213 900228000464710 PCR-OCES07 5-Aug-2021 208477 ES Mountain Whitefish 334 311 900230000266525 PCR-OCES07 5-Aug-2021 208478 ES Mountain Whitefish 228 116 900228000464678 PCR-OCES07 31-Oct-2021 (blank) ES Longnose Sucker 44 1 PCR-OCES07 31-Oct-2021 (blank) ES Mountain Whitefish 98 8 PCR-OCES07 31-Oct-2021 (blank) ES Mountain Whitefish 270 157 900228000465128 PCR-OCES07 31-Oct-2021 (blank) ES Mountain Whitefish 290 179 90022800046619 PCR-OCES07 31-Oct-	PCR-OCES07	5-Aug-2021	208472	ES	Mountain Whitefish	300	218	900230000211400
PCR-OCES07 5-Aug-2021 208475 ES Mountain Whitefish 315 (blank) 90023000056658 PCR-OCES07 5-Aug-2021 208476 ES Mountain Whitefish 300 213 900228000464710 PCR-OCES07 5-Aug-2021 208477 ES Mountain Whitefish 334 311 900230000266525 PCR-OCES07 5-Aug-2021 208478 ES Mountain Whitefish 228 116 900228000464678 PCR-OCES07 31-Oct-2021 (blank) ES Longnose Sucker 44 1 PCR-OCES07 31-Oct-2021 (blank) ES Mountain Whitefish 98 8 PCR-OCES07 31-Oct-2021 (blank) ES Mountain Whitefish 270 157 900228000465128 PCR-OCES07 31-Oct-2021 (blank) ES Mountain Whitefish 290 179 90022800046619 PCR-OCES07 31-Oct-2021 (blank) ES Redside Shiner 56 2 PCR-OCES07 31-Oct-2021 (blank)	PCR-OCES07	5-Aug-2021	208473	ES	Mountain Whitefish	206	84	900228000464834
PCR-OCES07 5-Aug-2021 208475 ES Mountain Whitefish 315 (blank) 90023000056658 PCR-OCES07 5-Aug-2021 208476 ES Mountain Whitefish 300 213 900228000464710 PCR-OCES07 5-Aug-2021 208477 ES Mountain Whitefish 334 311 900230000266525 PCR-OCES07 5-Aug-2021 208478 ES Mountain Whitefish 228 116 900228000464678 PCR-OCES07 31-Oct-2021 (blank) ES Longnose Sucker 44 1 PCR-OCES07 31-Oct-2021 (blank) ES Mountain Whitefish 98 8 PCR-OCES07 31-Oct-2021 (blank) ES Mountain Whitefish 270 157 900228000465128 PCR-OCES07 31-Oct-2021 (blank) ES Mountain Whitefish 290 179 900228000464619 PCR-OCES07 31-Oct-2021 (blank) ES Redside Shiner 56 2 PCR-OCES07 31-Oct-2021 (blank)	PCR-OCES07	5-Aug-2021	208474	ES	Mountain Whitefish	310	229	900230000268505
PCR-OCES07 5-Aug-2021 208477 ES Mountain Whitefish 334 311 900230000266525 PCR-OCES07 5-Aug-2021 208478 ES Mountain Whitefish 228 116 900228000464678 PCR-OCES07 31-Oct-2021 (blank) ES Longnose Sucker 44 1 PCR-OCES07 31-Oct-2021 (blank) ES Longnose Sucker 47 1 PCR-OCES07 31-Oct-2021 (blank) ES Mountain Whitefish 98 8 PCR-OCES07 31-Oct-2021 (blank) ES Mountain Whitefish 270 157 900228000465128 PCR-OCES07 31-Oct-2021 (blank) ES Mountain Whitefish 290 179 900228000464619 PCR-OCES07 31-Oct-2021 (blank) ES Redside Shiner 56 2 PCR-OCES07 31-Oct-2021 (blank) ES Redside Shiner 63 3 PCR-OCES07 31-Oct-2021 (blank) ES Slimy Sculpin	PCR-OCES07	5-Aug-2021	208475	ES	Mountain Whitefish	315	(blank)	900230000056658
PCR-OCES07 5-Aug-2021 208478 ES Mountain Whitefish 228 116 900228000464678 PCR-OCES07 31-Oct-2021 (blank) ES Longnose Sucker 44 1 PCR-OCES07 31-Oct-2021 (blank) ES Longnose Sucker 47 1 PCR-OCES07 31-Oct-2021 (blank) ES Mountain Whitefish 98 8 PCR-OCES07 31-Oct-2021 (blank) ES Mountain Whitefish 270 157 900228000465128 PCR-OCES07 31-Oct-2021 (blank) ES Mountain Whitefish 290 179 900228000464619 PCR-OCES07 31-Oct-2021 (blank) ES Redside Shiner 56 2 PCR-OCES07 31-Oct-2021 (blank) ES Redside Shiner 63 3 PCR-OCES07 31-Oct-2021 (blank) ES Slimy Sculpin 83 5	PCR-OCES07	5-Aug-2021	208476	ES	Mountain Whitefish	300	213	900228000464710
PCR-OCES07 31-Oct-2021 (blank) ES Longnose Sucker 44 1 PCR-OCES07 31-Oct-2021 (blank) ES Longnose Sucker 47 1 PCR-OCES07 31-Oct-2021 (blank) ES Mountain Whitefish 98 8 PCR-OCES07 31-Oct-2021 (blank) ES Mountain Whitefish 270 157 900228000465128 PCR-OCES07 31-Oct-2021 (blank) ES Mountain Whitefish 290 179 900228000464619 PCR-OCES07 31-Oct-2021 (blank) ES Redside Shiner 56 2 PCR-OCES07 31-Oct-2021 (blank) ES Redside Shiner 63 3 PCR-OCES07 31-Oct-2021 (blank) ES Slimy Sculpin 83 5	PCR-OCES07	5-Aug-2021	208477	ES	Mountain Whitefish	334	311	900230000266525
PCR-OCES07 31-Oct-2021 (blank) ES Longnose Sucker 47 1 PCR-OCES07 31-Oct-2021 (blank) ES Mountain Whitefish 98 8 PCR-OCES07 31-Oct-2021 (blank) ES Mountain Whitefish 270 157 900228000465128 PCR-OCES07 31-Oct-2021 (blank) ES Mountain Whitefish 290 179 900228000464619 PCR-OCES07 31-Oct-2021 (blank) ES Redside Shiner 56 2 PCR-OCES07 31-Oct-2021 (blank) ES Redside Shiner 63 3 PCR-OCES07 31-Oct-2021 (blank) ES Slimy Sculpin 83 5	PCR-OCES07	5-Aug-2021	208478	ES	Mountain Whitefish	228	116	900228000464678
PCR-OCES07 31-Oct-2021 (blank) ES Mountain Whitefish 98 8 PCR-OCES07 31-Oct-2021 (blank) ES Mountain Whitefish 270 157 900228000465128 PCR-OCES07 31-Oct-2021 (blank) ES Mountain Whitefish 290 179 900228000464619 PCR-OCES07 31-Oct-2021 (blank) ES Redside Shiner 56 2 PCR-OCES07 31-Oct-2021 (blank) ES Redside Shiner 63 3 PCR-OCES07 31-Oct-2021 (blank) ES Slimy Sculpin 83 5	PCR-OCES07	-	(blank)	ES	Longnose Sucker	44	1	
PCR-OCES07 31-Oct-2021 (blank) ES Mountain Whitefish 270 157 900228000465128 PCR-OCES07 31-Oct-2021 (blank) ES Mountain Whitefish 290 179 900228000464619 PCR-OCES07 31-Oct-2021 (blank) ES Redside Shiner 56 2 PCR-OCES07 31-Oct-2021 (blank) ES Redside Shiner 63 3 PCR-OCES07 31-Oct-2021 (blank) ES Slimy Sculpin 83 5	PCR-OCES07	31-Oct-2021	(blank)	ES	Longnose Sucker	47	1	
PCR-OCES07 31-Oct-2021 (blank) ES Mountain Whitefish 290 179 900228000464619 PCR-OCES07 31-Oct-2021 (blank) ES Redside Shiner 56 2 PCR-OCES07 31-Oct-2021 (blank) ES Redside Shiner 63 3 PCR-OCES07 31-Oct-2021 (blank) ES Slimy Sculpin 83 5	PCR-OCES07	31-Oct-2021	(blank)	ES	Mountain Whitefish	98	8	
PCR-OCES07 31-Oct-2021 (blank) ES Redside Shiner 56 2 PCR-OCES07 31-Oct-2021 (blank) ES Redside Shiner 63 3 PCR-OCES07 31-Oct-2021 (blank) ES Slimy Sculpin 83 5	PCR-OCES07	31-Oct-2021	(blank)	ES	Mountain Whitefish	270	157	900228000465128
PCR-OCES07 31-Oct-2021 (blank) ES Redside Shiner 56 2 PCR-OCES07 31-Oct-2021 (blank) ES Redside Shiner 63 3 PCR-OCES07 31-Oct-2021 (blank) ES Slimy Sculpin 83 5	PCR-OCES07	31-Oct-2021	(blank)	ES	Mountain Whitefish	290	179	900228000464619
PCR-OCES07 31-Oct-2021 (blank) ES Slimy Sculpin 83 5	PCR-OCES07	31-Oct-2021	` '		Redside Shiner	56	2	
PCR-OCES07 31-Oct-2021 (blank) ES Slimy Sculpin 83 5	PCR-OCES07	31-Oct-2021	(blank)	ES	Redside Shiner	63	3	
	PCR-OCES07	31-Oct-2021	,		Slimy Sculpin	83		
			` '			336	(blank)	900230000266525
PCR-OCES08 5-Aug-2021 208480 ES Mountain Whitefish 293 190 900228000465727	PCR-OCES08	-	208480		Mountain Whitefish			900228000465727
PCR-OCES08 5-Aug-2021 208481 ES Mountain Whitefish 345 319 900230000207458		_						
PCR-OCES08 5-Aug-2021 208482 ES Mountain Whitefish 342 316 900230000266524		0						
PCR-OCES08 5-Aug-2021 208483 ES Mountain Whitefish 292 189 900228000465367		_						
PCR-OCES08 5-Aug-2021 208484 ES Mountain Whitefish 329 268 900228000464636		-						



Table 10. Continued (19 of 23).

Site Name	Date	Fish ID	Method	Species L	ength (mm)	Weight (g)	Tag Number
PCR-OCES08	5-Aug-2021	208485	ES	Mountain Whitefish	295	225	900228000465019
PCR-OCES08	5-Aug-2021	208486	ES	Mountain Whitefish	351	331	900230000203239
PCR-OCES08	5-Aug-2021	208487	ES	Longnose Sucker	170	52	900226001222108
PCR-OCES08	5-Aug-2021	208488	ES	Mountain Whitefish	65	(blank)	
PCR-OCES08	31-Oct-2021	(blank)	ES	Longnose Sucker	41	0	
PCR-OCES08	31-Oct-2021	(blank)	ES	Longnose Sucker	46	0	
PCR-OCES08	31-Oct-2021	(blank)	ES	Longnose Sucker	55	2	
PCR-OCES08	31-Oct-2021	(blank)	ES	Longnose Sucker	50	2	
PCR-OCES08	31-Oct-2021	(blank)	ES	Longnose Sucker	59	3	
PCR-OCES08	31-Oct-2021	(blank)	ES	Mountain Whitefish	240	119	900228000463621
PCR-OCES08	31-Oct-2021	(blank)	ES	Mountain Whitefish	257	161	900228000461786
PCR-OCES08	31-Oct-2021	(blank)	ES	Mountain Whitefish	270	128	900228000678853
PCR-OCES08	31-Oct-2021	(blank)	ES	Mountain Whitefish	285	152	900228000460227
PCR-OCES08	31-Oct-2021	(blank)	ES	Mountain Whitefish	293	177	900228000461285
PCR-OCES08	31-Oct-2021	(blank)	ES	Redside Shiner	29	0	
PCR-OCES08	31-Oct-2021	(blank)	ES	Redside Shiner	30	0	
PCR-OCES08	31-Oct-2021	(blank)	ES	Redside Shiner	39	0	
PCR-OCES08	31-Oct-2021	(blank)	ES	Redside Shiner	55	5 1	
PCR-OCES08	31-Oct-2021	(blank)	ES	Redside Shiner	50		
PCR-OCES08	31-Oct-2021	(blank)	ES	Redside Shiner	50		
PCR-OCES08	31-Oct-2021	(blank)	ES	Redside Shiner	70		
PCR-OCES08	31-Oct-2021	(blank)	ES	Redside Shiner	76		
PCR-OCES08	31-Oct-2021	(blank)	ES	Slimy Sculpin	34		
PCR-OCES08	31-Oct-2021	(blank)	ES	Slimy Sculpin	82		
PCR-OCES08	31-Oct-2021	(blank)	ES	Troutperch	51		
PCR-OCES09	5-Aug-2021	208467	ES	White Sucker	360		900230000266534
PCR-OCES10	5-Aug-2021	208430	ES	Redside Shiner	71		,
PCR-OCES10	5-Aug-2021	208431	ES	Mountain Whitefish	50		
PCR-OCES10	5-Aug-2021	208432	ES	Mountain Whitefish	127		900226001222322
PCR-OCES10	5-Aug-2021	208433	ES	White Sucker	413		900230000266576
PCR-OCES10	5-Aug-2021	208434	ES	Longnose Sucker	211		900228000465076
PCR-OCES10	5-Aug-2021	208435	ES	White Sucker	369		900230000266590
PCR-OCES10	5-Aug-2021	208436	ES	White Sucker	387		900230000266535
PCR-OCES10	5-Aug-2021	208437	ES	Longnose Sucker	422		900230000266510
PCR-OCES10	5-Aug-2021	208438	ES	Large Scale Sucker	399		900230000266517
PCR-OCES10	5-Aug-2021	208439	ES	White Sucker	387		900230000210685
PCR-OCES10	5-Aug-2021	208440	ES	Longnose Sucker	267		900228000464711
PCR-OCES10	5-Aug-2021	208441	ES	Walleye	380		900230000266507
PCR-OCES10	5-Aug-2021	208442	ES	Bull Trout	363		900230000266505
PCR-OCES11	4-Aug-2021	208713	ES	Mountain Whitefish	330		900230000266578
PCR-OCES11	4-Aug-2021	208713	ES	Mountain Whitefish	262		900228000464750
PCR-OCES11	4-Aug-2021	208714	ES ES	Mountain Whitefish	326		900230000266574
PCR-OCES11	9		ES ES	Mountain Whitefish	261		900228000586840
	4-Aug-2021	208716		Mountain Whitefish			
PCR-OCES11	4-Aug-2021	208717	ES		209		900230000266587
PCR-OCES11	4-Aug-2021	208718	ES	Mountain Whitefish	280		900228000464207
PCR-OCES11	4-Aug-2021	208719	ES	Mountain Whitefish	286		900228000464043
PCR-OCES11	4-Aug-2021	208720	ES	Mountain Whitefish	300		900228000464719
PCR-OCES11	4-Aug-2021	208722	ES	Kokanee	125	16	



Table 10. Continued (20 of 23).

Site Name	Date	Fish ID	Method	Species Leng	gth (mm)	Weight (g)	Tag Number
PCR-OCES11	4-Aug-2021	208723	ES	Burbot	140	16	900226001222161
PCR-OCES12	5-Aug-2021	208410	ES	Mountain Whitefish	319	252	900230000266530
PCR-OCES12	5-Aug-2021	208411	ES	Mountain Whitefish	273	162	900228000464927
PCR-OCES12	5-Aug-2021	208412	ES	Mountain Whitefish	270	157	900228000465071
PCR-OCES12	5-Aug-2021	208413	ES	Mountain Whitefish	284	193	900228000465598
PCR-OCES12	5-Aug-2021	208414	ES	Mountain Whitefish	269	169	900228000465661
PCR-OCES12	5-Aug-2021	208415	ES	Mountain Whitefish	332	296	900230000266512
PCR-OCES12	5-Aug-2021	208416	ES	Mountain Whitefish	354	353	900230000266594
PCR-OCES12	5-Aug-2021	208417	ES	Mountain Whitefish	269	165	900228000465330
PCR-OCES12	5-Aug-2021	208418	ES	Mountain Whitefish	312	351	900230000266591
PCR-OCES12	5-Aug-2021	208419	ES	Mountain Whitefish	315	232	900230000206126
PCR-OCES12	5-Aug-2021	208420	ES	Mountain Whitefish	145	26	900226001222308
PCR-OCES12	5-Aug-2021	208421	ES	Large Scale Sucker	480	1169	900230000266513
PCR-OCES12	5-Aug-2021	208422	ES	Mountain Whitefish	58	1	
PCR-OCES12	5-Aug-2021	208423	ES	Redside Shiner	100	12	
PCR-OCES12	5-Aug-2021	208424	ES	Longnose Sucker	292	308	900228000465992
PCR-OCES12	5-Aug-2021	208426	ES	Walleye	424	801	900230000266531
PCR-OCES12	5-Aug-2021	208427	ES	Slimy Sculpin	65	3	
PCR-OCES12	30-Oct-2021	(blank)	ES	Mountain Whitefish	94	8	
PCR-OCES12	30-Oct-2021	(blank)	ES	Mountain Whitefish	95	8	
PCR-OCES12	30-Oct-2021	(blank)	ES	Mountain Whitefish	98	9	
PCR-OCES12	30-Oct-2021	(blank)	ES	Mountain Whitefish	102	11	
PCR-OCES12	30-Oct-2021	(blank)	ES	Mountain Whitefish	105	8	
PCR-OCES12	30-Oct-2021	(blank)	ES	Mountain Whitefish	106	9	
PCR-OCES12	30-Oct-2021	(blank)	ES	Mountain Whitefish	253	156	900228000463390
PCR-OCES12	30-Oct-2021	(blank)	ES	Mountain Whitefish	253	159	900228000465010
PCR-OCES12	30-Oct-2021	(blank)	ES	Mountain Whitefish	266	436	900230000209417
PCR-OCES12	30-Oct-2021	(blank)	ES	Mountain Whitefish	280	186	900228000680092
PCR-OCES12	30-Oct-2021	(blank)	ES	Mountain Whitefish	293	203	900228000460086
PCR-OCES12	30-Oct-2021	(blank)	ES	Mountain Whitefish	455	792	900230000268479
PCR-OCES13	4-Aug-2021	208574	ES	Mountain Whitefish	291	184	900228000438890
PCR-OCES13	4-Aug-2021	208575	ES	Mountain Whitefish	303	203	900230000266617
PCR-OCES13	4-Aug-2021	208576	ES	Mountain Whitefish	277	192	900228000464665
PCR-OCES13	4-Aug-2021	208577	ES	Mountain Whitefish	268	172	900228000465152
PCR-OCES13	4-Aug-2021	208578	ES	Mountain Whitefish	285	189	900228000464960
PCR-OCES13	4-Aug-2021	208579	ES	Mountain Whitefish	275	166	900228000464713
PCR-OCES13	4-Aug-2021	208580	ES	Mountain Whitefish	311	226	900230000266515
PCR-OCES13	4-Aug-2021	208581	ES	Mountain Whitefish	286	179	900228000465040
PCR-OCES13	4-Aug-2021	208582	ES	Mountain Whitefish	380	491	900230000266537
PCR-OCES13	4-Aug-2021	208583	ES	Mountain Whitefish	309	229	900230000266618
PCR-OCES13	4-Aug-2021	208584	ES	Mountain Whitefish	232	123	900228000464529
PCR-OCES13	4-Aug-2021	208585	ES	Mountain Whitefish	286	184	900228000464792
PCR-OCES13	4-Aug-2021	208586	ES	Bull Trout	397	563	900230000266575
PCR-OCES13	4-Aug-2021	208587	ES	Mountain Whitefish	276	159	900228000465537
PCR-OCES13	4-Aug-2021	208588	ES	Mountain Whitefish	260	157	900228000464891
PCR-OCES13	4-Aug-2021	208589	ES	Mountain Whitefish	284		900228000465028
PCR-OCES13	4-Aug-2021	208590	ES	Mountain Whitefish	312	266	900230000205803
PCR-OCES13	4-Aug-2021	208591	ES	Mountain Whitefish	274		900228000465251



Table 10. Continued (21 of 23).

Site Name	Date	Fish ID	Method	Species Leng	gth (mm) Wo	eight (g)	Tag Number
PCR-OCES13	4-Aug-2021	208592	ES	Mountain Whitefish	320	209	900230000074387
PCR-OCES13	4-Aug-2021	208593	ES	Mountain Whitefish	308	231	900230000266532
PCR-OCES13	4-Aug-2021	208647	ES	Mountain Whitefish	272	179	900228000464581
PCR-OCES13	4-Aug-2021	208648	ES	Mountain Whitefish	262	171	900228000465952
PCR-OCES13	4-Aug-2021	208649	ES	Longnose Sucker	387	699	900026000056569
PCR-OCES13	4-Aug-2021	208650	ES	Longnose Sucker	210	105	900228000465234
PCR-OCES13	4-Aug-2021	208651	ES	Longnose Sucker	259	206	900228000465904
PCR-OCES13	30-Oct-2021	(blank)	ES	Bull Trout	280	219	900228000460961
PCR-OCES13	30-Oct-2021	(blank)	ES	Mountain Whitefish	91	6	
PCR-OCES13	30-Oct-2021	(blank)	ES	Mountain Whitefish	96	7	
PCR-OCES13	30-Oct-2021	(blank)	ES	Mountain Whitefish	98	6	
PCR-OCES13	30-Oct-2021	(blank)	ES	Mountain Whitefish	101	10	
PCR-OCES13	30-Oct-2021	(blank)	ES	Mountain Whitefish	260	219	900228000461090
PCR-OCES13	30-Oct-2021	(blank)	ES	Mountain Whitefish	265	147	900228000461250
PCR-OCES13	30-Oct-2021	(blank)	ES	Mountain Whitefish	272	172	900228000680781
PCR-OCES13	30-Oct-2021	(blank)	ES	Mountain Whitefish	275	190	900228000464791
PCR-OCES13	30-Oct-2021	(blank)	ES	Mountain Whitefish	285	205	900228000461136
PCR-OCES13	30-Oct-2021	(blank)	ES	Mountain Whitefish	326	220	900230000211743
PCR-OCES13	30-Oct-2021	(blank)	ES	Rainbow Trout	382	522	900230000268818
PCR-SB07	4-Aug-2021	208675	ES	Longnose Sucker	315	390	900230000266573
PCR-SB07	4-Aug-2021	208676	ES	White Sucker	366	533	900230000266588
PCR-SB07	4-Aug-2021	208677	ES	Walleye	513	574	900230000266577
PCR-SB07	4-Aug-2021	208678	ES	Walleye	452	1063	900230000202161
PCR-SB07	4-Aug-2021	208679	ES	Yellow Perch	123	25	
PCR-SB07	4-Aug-2021	208680	ES	Walleye	421	954	900230000266529
PCR-SB07	4-Aug-2021	208681	ES	Northern Pike	718	2782	900230000266503
PCR-SB07	4-Aug-2021	208682	ES	Northern Pike	584	1533	900230000266518
PCR-SB07	4-Aug-2021	208721	ES	White Sucker	294	330	900228000464547
PCR-SB07	26-Sep-2021	(blank)	ES	Longnose Sucker	30	1	(blank)
PCR-SB07	26-Sep-2021	(blank)	ES	Longnose Sucker	429	842	900010000056078
PCR-SB07	26-Sep-2021	(blank)	ES	Longnose Sucker	447	1028	900230000258058
PCR-SB07	26-Sep-2021	(blank)	ES	Longnose Sucker	480	1274	900230000258059
PCR-SB07	26-Sep-2021	(blank)	ES	Mountain Whitefish	260	90	900228000463817
PCR-SB07	26-Sep-2021	(blank)	ES	Mountain Whitefish	264	116	900228000463298
PCR-SB07	26-Sep-2021	(blank)	ES	Mountain Whitefish	272	99	900228000463659
PCR-SB07	26-Sep-2021	(blank)	ES	Mountain Whitefish	275	156	(blank)
PCR-SB07	26-Sep-2021	(blank)	ES	Mountain Whitefish	281	187	(blank)
PCR-SB07	26-Sep-2021	(blank)	ES	Mountain Whitefish	315	272	900230000258007
PCR-SB07	26-Sep-2021	(blank)	ES	Northern Pike	547	1145	900230000258140
PCR-SB07	26-Sep-2021	(blank)	ES	Northern Pikeminnow	38	1	(blank)
PCR-SB07	26-Sep-2021	(blank)	ES	White Sucker	70	2	(blank)
PCR-SB07	26-Sep-2021	(blank)	ES	White Sucker	453	1062	900230000258031



Table 10. Continued (22 of 23).

Site Name	Date	Fish ID	Method	Species	Length (mm)	Weight (g)	Tag Number
PCR-BS02	26-Sep-2021		BS	Cyprinid spp.	18		
PCR-BS02	26-Sep-2021		BS	Cyprinid spp.			
PCR-BS02	26-Sep-2021		BS	Longnose Dace	21		
PCR-BS02	26-Sep-2021		BS	Northern Pikeminnow	35		
PCR-BS02	26-Sep-2021		BS	Redside Shiner	16		
PCR-BS02	26-Sep-2021		BS	Redside Shiner	17		
PCR-BS02	26-Sep-2021		BS	Redside Shiner	19		
PCR-BS02	26-Sep-2021		BS	Redside Shiner	20		
PCR-BS02	26-Sep-2021		BS	Redside Shiner	21		
PCR-BS02	26-Sep-2021		BS	Redside Shiner	22		
PCR-BS02	26-Sep-2021		BS	Redside Shiner	23		
PCR-BS02	26-Sep-2021		BS	Redside Shiner	24		
PCR-BS02	26-Sep-2021		BS	Redside Shiner			
PCR-BS02	26-Sep-2021		BS	Spottail Shiner	21		
PCR-BS02	26-Sep-2021		BS	Sucker spp.	18		
PCR-BS02	26-Sep-2021		BS	Sucker spp.	20		
PCR-BS02	26-Sep-2021		BS	Sucker spp.	21		
PCR-BS02	26-Sep-2021		BS	Sucker spp.	22		
PCR-BS02	26-Sep-2021		BS	Sucker spp.	24		
PCR-BS02	26-Sep-2021		BS	Sucker spp.	25		
PCR-BS02	26-Sep-2021		BS	Sucker spp.	26		
PCR-BS02	26-Sep-2021		BS	Sucker spp.	30		
PCR-BS02	26-Sep-2021		BS	Sucker spp.	35		
PCR-BS02	26-Sep-2021		BS	Sucker spp.			
PCR-BS02	26-Sep-2021		BS	Unknown			
PCR-BS02	26-Sep-2021		BS	White Sucker	46	0.025	
PCR-BS03	26-Sep-2021		BS	Longnose Dace	15		
PCR-BS03	26-Sep-2021		BS	Longnose Dace	16		
PCR-BS03	26-Sep-2021		BS	Longnose Dace	17		
PCR-BS03	26-Sep-2021		BS	Longnose Dace	18		
PCR-BS03	26-Sep-2021		BS	Longnose Dace	19		
PCR-BS03	26-Sep-2021		BS	Longnose Dace	20		
PCR-BS03	26-Sep-2021		BS	Longnose Dace	21		
PCR-BS03	26-Sep-2021		BS	Longnose Dace	24		
PCR-BS03	26-Sep-2021		BS	Longnose Dace	25		
PCR-BS03	26-Sep-2021		BS	Longnose Dace			
PCR-BS03	26-Sep-2021		BS	Redside Shiner	15		
PCR-BS03	26-Sep-2021		BS	Redside Shiner	20		
PCR-BS03	26-Sep-2021		BS	Redside Shiner	21		
PCR-BS03	26-Sep-2021		BS	Redside Shiner	26		
PCR-BS03	26-Sep-2021		BS	Redside Shiner			
PCR-BS03	26-Sep-2021		BS	Slimy Sculpin	14		
PCR-BS03	26-Sep-2021		BS	Sucker spp.	15		
PCR-BS03	26-Sep-2021		BS	Sucker spp.	16		
PCR-BS03	26-Sep-2021		BS	Sucker spp.	18		
PCR-BS03	26-Sep-2021		BS	Sucker spp.	19		
PCR-BS03	26-Sep-2021		BS	Sucker spp.	20		
PCR-BS03	26-Sep-2021		BS	Sucker spp.	21		



Table 10. Continued (23 of 23).

Site Name	Date	Fish ID	Method	Species	Length (mm)	Weight (g)	Tag Number
PCR-BS03	26-Sep-2021		BS	Sucker spp.	22		
PCR-BS03	26-Sep-2021		BS	Sucker spp.	26		
PCR-BS03	26-Sep-2021		BS	Sucker spp.			
PCR-BS03	26-Sep-2021		BS	Unknown			
PCR-BS03	26-Oct-2021	213250	BS	Longnose Sucker	60	2	
PCR-BS03	26-Oct-2021	213251	BS	Longnose Dace	22		
PCR-BS03	26-Oct-2021	213252	BS	Longnose Sucker	43		
PCR-BS03	26-Oct-2021	213253	BS	Slimy Sculpin	39		
PCR-BS0504	26-Sep-2021		BS	Redside Shiner	23		
PCR-BS503	26-Sep-2021		BS	Redside Shiner	18		
PCR-GN050	26-Sep-2021		GN	Large Scale Sucker	395		
PCR-GN050	26-Sep-2021		GN	Large Scale Sucker	461		900230000258029
PCR-GN050	26-Sep-2021		GN	Large Scale Sucker	466		900230000258027
PCR-GN050	26-Sep-2021		GN	Large Scale Sucker	515		900230000205623
PCR-GN050	26-Sep-2021		GN	Longnose Sucker	395		900230000258181
PCR-GN050	26-Sep-2021		GN	Longnose Sucker	405		900230000263936
PCR-GN050	26-Sep-2021		GN	Longnose Sucker	406		900010000188233
PCR-GN050	26-Sep-2021		GN	Longnose Sucker	410		900230000205101
PCR-GN050	26-Sep-2021		GN	Longnose Sucker	410		900230000263339
PCR-GN050	26-Sep-2021		GN	Longnose Sucker	411		900230000258005
PCR-GN050	26-Sep-2021		GN	Longnose Sucker	414		900230000258192
PCR-GN050	26-Sep-2021		GN	Longnose Sucker	418		900230000258174
PCR-GN050	26-Sep-2021		GN	Longnose Sucker	420		900230000258093
PCR-GN050	26-Sep-2021		GN	Longnose Sucker	424		900230000126967
PCR-GN050	26-Sep-2021		GN	Longnose Sucker	425		900230000258006
PCR-GN050	26-Sep-2021		GN	Longnose Sucker	435		900230000258072
PCR-GN050	26-Sep-2021		GN	Longnose Sucker	436		900230000258081
PCR-GN050	26-Sep-2021		GN	Longnose Sucker	440		900230000081739
PCR-GN050	26-Sep-2021		GN	Northern Pike	466		900230000258101
PCR-GN050	26-Sep-2021		GN	Northern Pike	560		900230000258079
	26-Sep-2021		GN	Northern Pike	634		900230000258100
PCR-GN050	26-Sep-2021		GN	Northern Pike	788		900230000258047
PCR-GN050	26-Sep-2021		GN	White Sucker	385		900230000262686
PCR-GN050	26-Oct-2021	213245	GN	Longnose Sucker	423	773	900230000268268
PCR-GN050	26-Oct-2021	213246	GN	Mountain Whitefish	269	159	
PCR-GN050	26-Oct-2021	213247	GN	Longnose Sucker	400		
PCR-GN050	26-Oct-2021	213248	GN	Longnose Sucker	400		
PCR-OCGN	26-Oct-2021	213255	GN	Mountain Whitefish	274	148	
PCR-OCGN	26-Oct-2021	213256	GN	White Sucker	230	130	
PCR-OCMI	25-Oct-2021	213265	MT	Longnose Sucker	49		
PCR-OCMI	4-Aug-2021	208770	MT	Longnose Sucker	75	3	
PCR-OCMT	25-Oct-2021	213264	MT	Longnose Sucker	54	1	
PCR-OCMT	25-Oct-2021	213267	MT	Large Scale Sucker	52		



Appendix E. Transect Profiles



LIST OF FIGURES

Figure 1.	Water depth (solid lines) and velocity profiles (dashed lines) from August (blue) and October (red) measurement for transect profile GMB021
Figure 2.	Water depth (solid lines) and velocity profiles (dashed lines) from August (blue) and October (red) measurement for transect profile GMB03.
Figure 3.	Water depth (solid lines) and velocity profiles (dashed lines) from August (blue) and October (red) measurement for transect profile GMB051
Figure 4.	Water depth (solid lines) and velocity profiles (dashed lines) from August (blue) and October (red) measurement for transect profile GME012
Figure 5.	Water depth (solid lines) and velocity profiles (dashed lines) from August (blue) and October (red) measurement for transect profile GME02.
Figure 6.	Water depth (solid lines) and velocity profiles (dashed lines) from August (blue) and October (red) measurement for transect profile GME03.
Figure 7.	Water depth (solid lines) and velocity profiles (dashed lines) from August (blue) and October (red) measurement for transect profile GMP02
Figure 8.	Water depth (solid lines) and velocity profiles (dashed lines) from August (blue) and October (red) measurement for transect profile GMP04
Figure 9.	Water depth (solid lines) and velocity profiles (dashed lines) from August (blue) and October (red) measurement for transect profile GMS02
Figure 10.	Water depth (solid lines) and velocity profiles (dashed lines) from August (blue) and October (red) measurement for transect profile GMS034
Figure 11.	Water depth (solid lines) and velocity profiles (dashed lines) from August (blue) and October (red) measurement for transect profile GMS044
Figure 12.	Water depth (solid lines) and velocity profiles (dashed lines) from August (blue) and October (red) measurement for transect profile GMW014
Figure 13.	Water depth (solid lines) and velocity profiles (dashed lines) from August (blue) and October (red) measurement for transect profile GMW025
Figure 14.	Water depth (solid lines) and velocity profiles (dashed lines) from August (blue) and October (red) measurement for transect profile GMW05
Figure 15.	Water depth (solid lines) and velocity profiles (dashed lines) from August (blue) and October (red) measurement for transect profile GMW085



LIST OF TABLES

Table 1.	Weighted usable width (WUW) for transects at Peace River (including discharge	e at Peace
	River Above Pine (WSC 07FA004)) Site 108R channel for a) Bull Trout, b)	Mountair
	Whitefish and c) Rainbow Trout	ć



Figure 1. Water depth (solid lines) and velocity profiles (dashed lines) from August (blue) and October (red) measurement for transect profile GMB02.

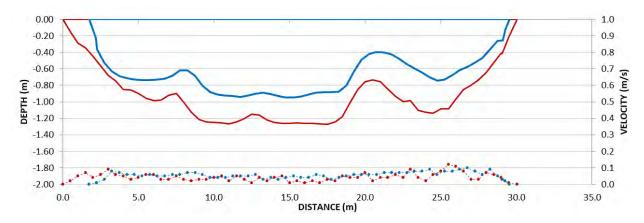


Figure 2. Water depth (solid lines) and velocity profiles (dashed lines) from August (blue) and October (red) measurement for transect profile GMB03.

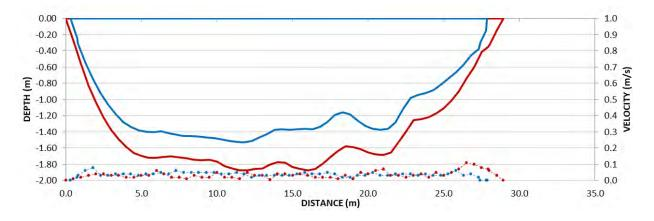


Figure 3. Water depth (solid lines) and velocity profiles (dashed lines) from August (blue) and October (red) measurement for transect profile GMB05.

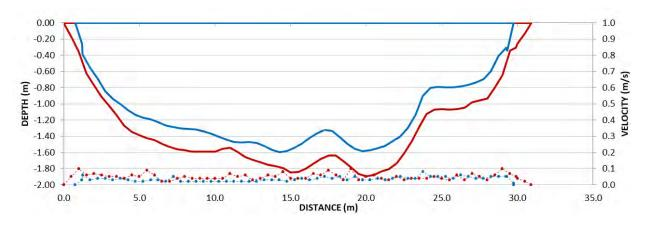




Figure 4. Water depth (solid lines) and velocity profiles (dashed lines) from August (blue) and October (red) measurement for transect profile GME01.

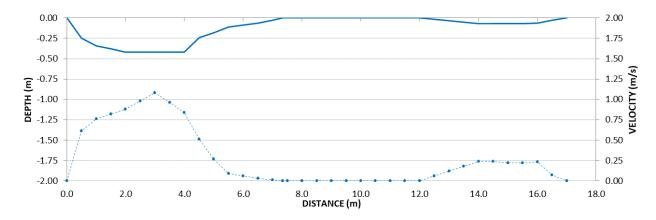


Figure 5. Water depth (solid lines) and velocity profiles (dashed lines) from August (blue) and October (red) measurement for transect profile GME02.

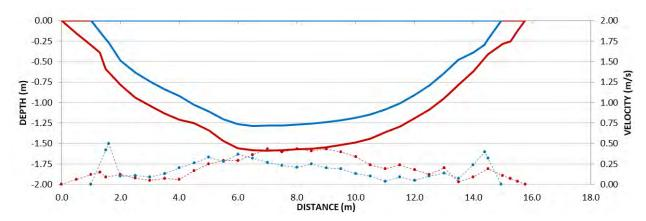


Figure 6. Water depth (solid lines) and velocity profiles (dashed lines) from August (blue) and October (red) measurement for transect profile GME03.

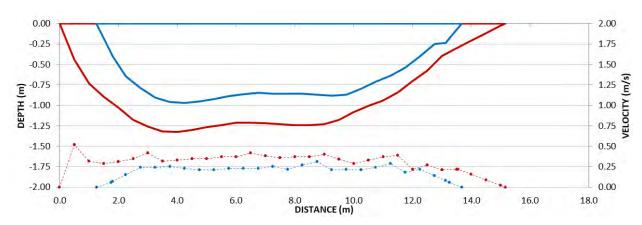




Figure 7. Water depth (solid lines) and velocity profiles (dashed lines) from August (blue) and October (red) measurement for transect profile GMP02.

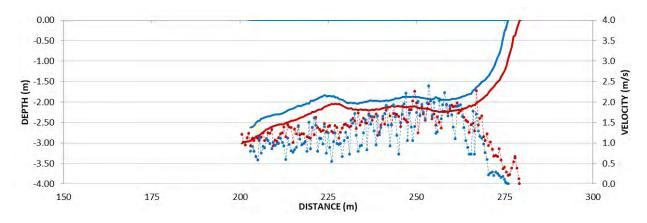


Figure 8. Water depth (solid lines) and velocity profiles (dashed lines) from August (blue) and October (red) measurement for transect profile GMP04.

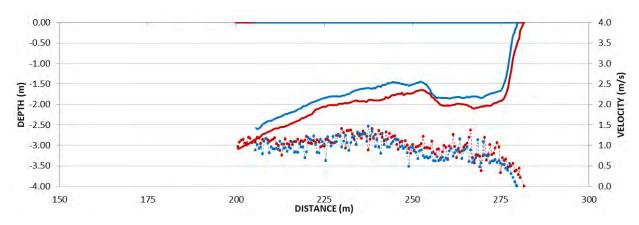


Figure 9. Water depth (solid lines) and velocity profiles (dashed lines) from August (blue) and October (red) measurement for transect profile GMS02.

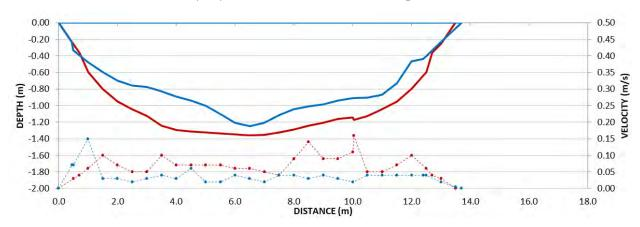




Figure 10. Water depth (solid lines) and velocity profiles (dashed lines) from August (blue) and October (red) measurement for transect profile GMS03.

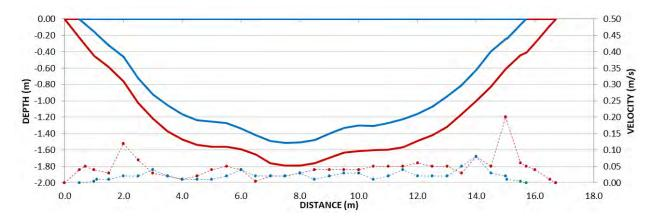


Figure 11. Water depth (solid lines) and velocity profiles (dashed lines) from August (blue) and October (red) measurement for transect profile GMS04.

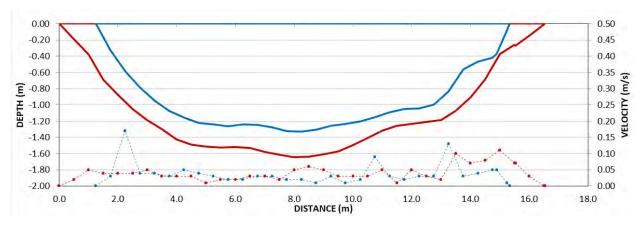


Figure 12. Water depth (solid lines) and velocity profiles (dashed lines) from August (blue) and October (red) measurement for transect profile GMW01.

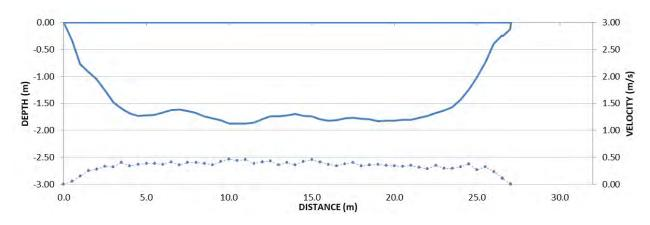




Figure 13. Water depth (solid lines) and velocity profiles (dashed lines) from August (blue) and October (red) measurement for transect profile GMW02.

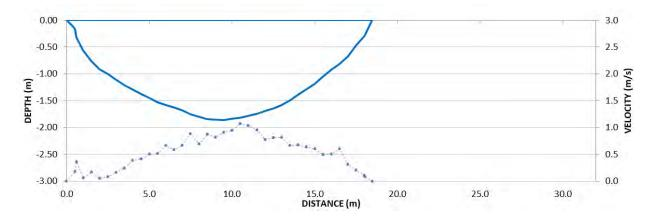


Figure 14. Water depth (solid lines) and velocity profiles (dashed lines) from August (blue) and October (red) measurement for transect profile GMW05.

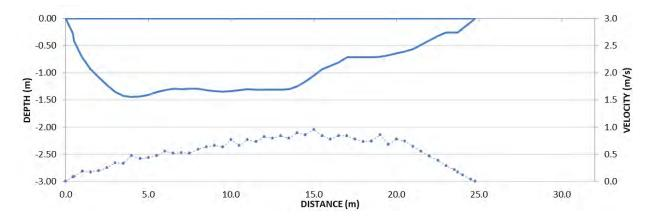


Figure 15. Water depth (solid lines) and velocity profiles (dashed lines) from August (blue) and October (red) measurement for transect profile GMW08.

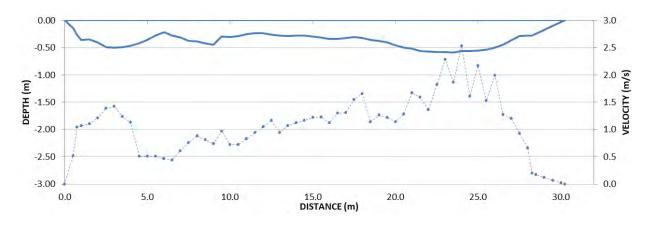




Table 1. Weighted usable width (WUW) for transects at Peace River (including discharge at Peace River Above Pine (WSC 07FA004)) Site 108R channel for a) Bull Trout, b) Mountain Whitefish, and c) Rainbow Trout.

a)

Channel	Date	Transect	Discharge (m³/s)	Juvenile WUW (m)	Adult Rearing
Backwater Channel	4-Aug-21	GMB02	743.0	27.4	27.4
	_	GMB03	743.0	18.8	18.8
		GMB05	743.0	17.8	17.8
	Aug-21 Average		743.0	21.3	21.3
	2-Oct-21	GMB02	950.0	29.0	29.0
		GMB03	943.0	8.8	8.8
		GMB05	934.0	11.5	11.5
	Oct-21 Average		942.3	16.4	16.4
East Side Channel	6-Aug-21	GME01	743.0	WUW (m) 0 27.4 0 18.8 0 17.8 0 21.3 0 29.0 0 8.8 0 11.5 3 16.4 0 0.1 0 12.4 0 11.3 0 11.9 0 9.1 0 9.5 5 9.3 0 4.8 0 13.3 0 2.6 0 2.1 5 2.4 0 13.3 0 11.0 0 13.8 0 12.7 0 13.0 0 7.3 0 8.0 0 7.3 0 8.0 0 9.5	0.1
	Content Channel 4-Aug-21	743.0	12.4	13.1	
		GME03	743.0	743.0 27.4 743.0 18.8 743.0 21.3 950.0 29.0 943.0 8.8 934.0 11.5 942.3 16.4 743.0 12.4 743.0 11.3 743.0 11.9	11.9
	Aug-21 Average		743.0	11.9	12.5
	1-Oct-21	GME01 ¹	-	-	-
		GME02	1,100.0	9.1	9.1
		GME03	903.0	9.5	10.9
	Oct-21 Average		1,001.5	9.3	10.0
Main Channel Bar	6-Aug-21	GMP02	743.0	4.8	5.1
		GMP04	743.0	WUW (m) 3.0 27.4 3.0 18.8 3.0 21.3 0.0 29.0 3.0 8.8 4.0 11.5 2.3 16.4 3.0 0.1 3.0 12.4 3.0 11.9	1.9
	Aug-21 Average		743.0		3.5
	1-Oct-21	GMP02	865.0	2.6	2.9
		GMP04	900.0	2.1	2.4
	Oct-21 Average		882.5	2.4	2.7
South Side Channel	5-Aug-21	GMS02	743.0	13.3	13.3
Spur Extension		GMS03	743.0	### WUW (m) 27.4 18.8 17.8 21.3 29.0 8.8 11.5 16.4 0.1 12.4 11.3 11.9 9.1 9.5 9.3 4.8 1.8 3.3 1.0 1.3 11.0 13.8 12.7 13.0 7.3 8.0 9.4 4.6 5.5 5.2 1.4	11.0
		GMS04	743.0	13.8	13.8
	Aug-21 Average		743.0	12.7	12.7
	2-Oct-21	GMS02	883.0	13.0	13.0
		GMS03	893.0	7.3	7.3
		GMS04		8.0	8.0
	Oct-21 Average		897.3	9.4	9.4
West Side Channel	6-Aug-21		743.0	4.6	5.0
			743.0		5.8
		GMW05	743.0	5.2	5.6
		GMW08	743.0		1.5
	Aug-21 Average		743.0	4.2	4.5
	Oct-21	$GMW01^2$	-	-	-
		$GMW02^2$	-	-	-
		$GMW05^2$	_	_	_
			_	_	_
	Oct-21 Average	OMWOO			

¹Transect too shallow to measure



²No survey of West Side Channel in October 2021

Table 1. Continued.

b) Bull Trout

Channel	Date	Transect	Discharge (m³/s)	Rearing WUW (m)
Backwater Channel	4-Aug-21	GMB02	743.0	5.4
		GMB03	743.0	2.6
		GMB05	743.0	2.7
	Aug-21 Average		743.0	3.6
	2-Oct-21	GMB02	950.0	4.1
		GMB03	943.0	2.6
		GMB05	934.0	3.0
	Oct-21 Average		942.3	3.2
East Side Channel	6-Aug-21	GME01	743.0	0.3
		GME02	743.0	1.1
		GME03	743.0	2.5
	Aug-21 Average		743.0	1.8
	1-Oct-21	$GME01^{1}$	-	-
		GME02	1,100.0	2.5
		GME03	903.0	1.3
	Oct-21 Average		1,001.5	1.9
Main Channel Bar	6-Aug-21	GMP02	743.0	1.0
		GMP04	(m³/s) GMB02 743.0 GMB03 743.0 GMB05 743.0 GMB05 743.0 GMB02 950.0 GMB03 943.0 GMB05 934.0 GME01 743.0 GME02 743.0 GME02 743.0 GME03 743.0 GME03 903.0 1,001.5 GMP02 743.0 GMP04 743.0 GMP04 743.0 GMP04 900.0 GMS03 743.0 GMS03 743.0 GMS04 743.0 GMS03 743.0 GMS04 743.0 GMS03 743.0 GMS04 743.0 GMS03 743.0 GMS04 743.0 GMS04 743.0 GMS05 743.0 GMS06 743.0 GMS07 743.0 GMS08 743.0 GMS08 743.0 GMS08 743.0 GMS09 743.0 GMS09 743.0 GMS09 743.0 GMS09 743.0 GMS09 743.0 GMS09 743.0 GMW01 743.0 GMW02 743.0 GMW05 743.0 GMW05 743.0 GMW06 743.0 GMW07 743.0 GMW07 743.0 GMW08 743.0 GMW08 743.0	0.8
Main Channel Bar	Aug-21 Average		743.0	0.9
	1-Oct-21	GMP02	865.0	0.1
		GMP04	900.0	1.0
	Oct-21 Average		882.5	0.6
South Side Channel	5-Aug-21	GMS02		2.6
Spur Extension				2.6
		GMS04		2.0
	Aug-21 Average			2.4
	2-Oct-21			2.0
				2.3
		GMS04		2.8
	Oct-21 Average			2.3
West Side Channel	6-Aug-21			1.7
				1.3
				1.9
	5-Aug-21	GMW08		1.0
	Aug-21 Average	2	743.0	1.5
	Oct-21		-	-
		$GMW02^2$	-	-
		$GMW05^2$	-	-
		$GMW08^2$	-	-
	Oct-21 Average		-	-

¹Transect too shallow to measure



²No survey of West Side Channel in October 2021

Table 1. Continued.

c) Mountain Whitefish

Channel	Date	Transect	Discharge (m³/s)	Juvenile WUW (m)	Adult Rearing WUW (m)
Backwater Channel	4-Aug-21	GMB02	743.0	14.8	13.6
		GMB03	743.0	8.7	18.6
		GMB05	743.0	9.8	19.7
	Aug-21 Average		743.0	11.1	17.3
	2-Oct-21	GMB02	950.0	11.3	19.1
		GMB03	943.0	8.2	19.5
		GMB05	934.0	8.8	
	Oct-21 Average		942.3	9.4	19.8
East Side Channel	6-Aug-21	GME01	743.0	0.8	
		GME02	743.0	6.4	
	Aug-21 GM	GME03	743.0	7.7	
	Aug-21 Average		743.0	7.1	7.8
	1-Oct-21	GME01 ¹	-	-	-
		GME02	1,100.0	6.0	10.4
		GME03	903.0	7.5	10.6
	Oct-21 Average		1,001.5	6.8	10.5
Main Channel Bar	O .	GMP02	743.0	4.2	21.1
Mani Chariner Dar		GMP04	743.0	5.8	38.8
			743.0	5.0	
	1-Oct-21	GMP02	865.0	2.8	7.5
		GMP04	900.0	4.9	24.0
	Oct-21 Average		882.5	3.9	15.8
South Side Channel	5-Aug-21	GMS02	743.0	5.8	7.7
Spur Extension		GMS03	743.0	4.7	8.9
		GMS04	743.0	4.9	
			743.0	5.2	
	2-Oct-21	GMS02	883.0	4.5	
		GMS03	893.0	5.3	
		GMS04	916.0		
			897.3		
West Side Channel	6-Aug-21	GMW01	743.0	WUW (m) 14.8 8.7 9.8 11.1 11.3 8.2 8.8 9.4 0.8 6.4 7.7 7.1 6.0 7.5 6.8 4.2 5.8 5.0 2.8 4.9 3.9 5.8 4.7 4.9 5.2 4.5 5.3 4.9 4.9 11.3 4.8	
		GMW02	743.0	4.8	13.2
		GMW05	743.0	6.9	
		GMW08	743.0		
			743.0	6.5	13.6
	Oct-21	$GMW01^2$	-	-	-
		$GMW02^2$	-	-	-
		$GMW05^2$	-	-	-
		$GMW08^2$	_	_	-
	Oct-21 Average	311W 00			

¹Transect too shallow to measure



²No survey of West Side Channel in October 2021

Table 1. Continued.

d) Rainbow Trout

Channel	Date	Transect	Discharge (m³/s)	Adult and Juvenile WUW (m)
Backwater Channel	4-Aug-21	GMB02	743.0	9.1
	Ü	GMB03	743.0	6.4
		GMB05	743.0	6.1
	Aug-21 Average		743.0	7.2
	2-Oct-21	GMB02	950.0	7.4
		GMB03	943.0	5.8
		GMB05	934.0	9.1
	Oct-21 Average		942.3	7.4
East Side Channel	6-Aug-21	GME01	743.0	3.4
		GME02	743.0	10.6
		GME03	743.0	10.7
	Aug-21 Average		743.0	10.7
	1-Oct-21	$GME01^{1}$	-	-
		GME02	1,100.0	11.4
		GME03	903.0	14.0
	Oct-21 Average		1,001.5	12.7
Main Channel Bar	6-Aug-21	GMP02	743.0	19.7
		GMP04	743.0	33.6
	Aug-21 Average		743.0	26.7
	1-Oct-21	GMP02	865.0	10.1
		GMP04	900.0	25.6
	Oct-21 Average		882.5	17.9
South Side Channel	5-Aug-21	GMS02	743.0	3.0
Spur Extension		GMS03	743.0	2.0
		GMS04	743.0	3.1
	Aug-21 Average		743.0	2.7
	2-Oct-21	GMS02	883.0	5.2
		GMS03	893.0	4.4
		GMS04	916.0	3.8
	Oct-21 Average		897.3	4.5
West Side Channel	6-Aug-21	GMW01	743.0	25.9
		GMW02	B02 743.0 B03 743.0 B05 743.0 B05 743.0 B02 950.0 B03 943.0 B05 934.0 942.3 E01 743.0 E02 743.0 E03 743.0 E03 743.0 E03 903.0 1,001.5 P02 743.0 P04 743.0 P04 743.0 P04 900.0 B82.5 ES02 743.0 ES03 743.0 ES04 743.0 ES04 743.0 ES04 743.0 ES04 743.0 ES05 883.0 ES06 883.0 ES07 883.0 ES08 883.0 ES08 883.0 ES09 743.0 ES09 883.0 ES09 883.0 ES09 883.0 ES00 88	12.9
		GMW05	743.0	18.6
	5-Aug-21	GMW08	743.0	8.0
	Aug-21 Average		743.0	16.3
	Oct-21	$GMW01^2$	-	-
		$GMW02^2$	-	-
		$GMW05^2$	_	_
		$GMW08^2$		
	Oct-21 Average	OMM 00		

¹Transect too shallow to measure



²No survey of West Side Channel in October 2021

Table 1. Continued.

e) Walleye

Channel	Date	Transect	Discharge (m³/s)	Rearing WUW (m)
Backwater Channel	4-Aug-21	GMB02	743.0	15.7
		#Aug-21 GMB02 743.0 GMB03 743.0 GMB05 743.0 GMB05 743.0 #Aug-21 Average 743.0 GMB03 943.0 GMB03 943.0 GMB05 934.0 #Oct-21 Average 942.3 GME01 743.0 GME02 743.0 GME03 743.0 GME03 743.0 #Aug-21 Average 743.0 GME03 903.0 #Oct-21 Average 743.0 GME04 743.0 GME05 903.0 #Oct-21 Average 743.0 GME05 903.0 #Oct-21 Average 743.0 GME07 743.0 GME08 903.0 #Oct-21 Average 743.0 GMP04 743.0 #Oct-21 GMP04 900.0 #Oct-21 Average 882.5 GMP04 900.0 #Oct-21 Average 743.0 GMS03 743.0 GMS04 743.0 #Oct-21 Average 883.0 GMS04 743.0 #Oct-21 Average 743.0 GMS03 743.0 GMS04 916.0 #Oct-21 Average 897.3 GMS04 916.0 #Oct-21 Average 743.0 GMS04 916.0 #Oct-21 Average 897.3 GMS04 916.0 #Oct-21 Average 743.0 GMS05 743.0 GMW05 743.0 GMW05 743.0 GMW05 743.0 #Oct-21 Average 743.0 GMW065 743.0 GMW075 743.0 #Oct-21 Average 743.0 GMW075 743.0 #Oct-21 Average 743.0 GMW075 743.0 GMW075 743.0 #Oct-21 Average 743.0	21.4	
			21.7	
	Aug-21 Average		743.0	19.6
	2-Oct-21	GMB02	950.0	19.6
		GMB03	943.0	23.0
		GMB05	934.0	25.3
	Oct-21 Average		942.3	22.6
East Side Channel	6-Aug-21	GME01	743.0	0.5
		GME02	743.0	9.1
		GME03	743.0	7.3
	Aug-21 Average		743.0	8.2
	1-Oct-21	GME01 ¹	-	-
			1,100.0	10.3
		GME03		7.9
	Oct-21 Average		1,001.5	9.1
Main Channel Bar	6-Aug-21	GMP02	743.0	4.1
		GMP04	743.0	4.2
	Aug-21 Average		743.0	4.1
	1-Oct-21	GMP02	865.0	2.2
		GMP04	900.0	2.9
	Oct-21 Average		882.5	2.6
South Side Channel	5-Aug-21	GMS02	743.0	7.8
Spur Extension		GMS03	743.0	9.5
		GMS04	743.0	9.3
	Aug-21 Average		743.0	8.9
	2-Oct-21	GMS02	883.0	9.8
		GMS03	893.0	12.6
		GMS04	916.0	11.8
	Oct-21 Average		897.3	11.4
West Side Channel	6-Aug-21	GMW01	743.0	18.0
		GMW02	743.0	4.9
		GMW05	743.0	5.3
	5-Aug-21	GMW08	743.0	0.7
	Aug-21 Average		743.0	7.2
	Oct-21	$GMW01^{2}$	-	-
		$GMW02^2$	-	-
			_	-
			_	_
	O-+ 21 A	OTALW 00		

¹Transect too shallow to measure



²No survey of West Side Channel in October 2021